



Department of Land Conservation and Development

635 Capitol Street, Suite 150 Salem, OR 97301-2540 (503) 373-0050 Fax (503) 378-5518 www.lcd.state.or.us



NOTICE OF ADOPTED AMENDMENT

04/14/2011

TO: Subscribers to Notice of Adopted Plan

or Land Use Regulation Amendments

FROM: Plan Amendment Program Specialist

SUBJECT: City of Happy Valley Plan Amendment

DLCD File Number 002-11

The Department of Land Conservation and Development (DLCD) received the attached notice of adoption. Due to the size of amended material submitted, a complete copy has not been attached. A Copy of the adopted plan amendment is available for review at the DLCD office in Salem and the local government office.

Appeal Procedures*

DLCD ACKNOWLEDGMENT or DEADLINE TO APPEAL: Friday, April 29, 2011

This amendment was submitted to DLCD for review prior to adoption with less than the required 45-day notice. Pursuant to ORS 197.830(2)(b) only persons who participated in the local government proceedings leading to adoption of the amendment are eligible to appeal this decision to the Land Use Board of Appeals (LUBA).

If you wish to appeal, you must file a notice of intent to appeal with the Land Use Board of Appeals (LUBA) no later than 21 days from the date the decision was mailed to you by the local government. If you have questions, check with the local government to determine the appeal deadline. Copies of the notice of intent to appeal must be served upon the local government and others who received written notice of the final decision from the local government. The notice of intent to appeal must be served and filed in the form and manner prescribed by LUBA, (OAR Chapter 661, Division 10). Please call LUBA at 503-373-1265, if you have questions about appeal procedures.

*NOTE: The Acknowledgment or Appeal Deadline is based upon the date the decision was mailed by local government. A decision may have been mailed to you on a different date than it was mailed to

DLCD. As a result, your appeal deadline may be earlier than the above date specified. <u>NO LUBA Notification to the jurisdiction of an appeal by the deadline, this Plan Amendment is acknowledged.</u>

Cc: Justin Popilek, City of Happy Valley

Gloria Gardiner, DLCD Urban Planning Specialist



DLCD file No. _

DLCD

Notice of Adoption

This Form 2 must be mailed to DLCD within 5-Working Days after the Final Ordinance is signed by the public Official Designated by the jurisdiction and all other requirements of ORS 197.615 and OAR 660-018-000

☐ In person ☐ electronic ☐ mailed [86591] (92481) TT-200 APR 11 2011 For Office Use Only

*							
Jurisdiction: City of Happy Valley Date of Adoption: 4-5-11	Local file number: ANN-01-11/LDC-01-11/CPA-01-11 Date Mailed: 4-8-11						
Was a Notice of Proposed Amendment (Form 1) mailed	to DLCD? 🏻 Yes 🗌 No Date:						
Comprehensive Plan Text Amendment	◯ Comprehensive Plan Map Amendment						
☐ Land Use Regulation Amendment	X Zoning Map Amendment						
☐ New Land Use Regulation	X Other: Annexation						
Summarize the adopted amendment. Do not use ted Annexed 11 properties, totaling 3.76 a Clackamas County zoning (RRFF-5, FF-10 to City zoning (R8.5, R-10, and IPU).							
Does the Adoption differ from proposal? Please selection NO	ct one						
Plan Map Changed from: County LDR and R	to: City R-8.5, R-10, and IPU						
Zone Map Changed from:	to: City R-8.5, R10, and IPU						
County RRFF-5,FF-10, and R-8. Location: Varies	Acres Involved: 3.76						
Specify Density: Previous: Varies	New: Varies						
Applicable statewide planning goals:							
	12 13 14 15 16 17 18 19 X						
Was an Exception Adopted? ☐ YES ☒ NO							
Did DLCD receive a Notice of Proposed Amendment.							
45-days prior to first evidentiary hearing?	X Yes No						
f no, do the statewide planning goals apply? f no, did Emorgansy Circumstances require immediate	☐ Yes ☐ No re adoption? ☐ Yes ☐ No						
f no, did Emergency Circumstances require immediat	e adobtions T tes T ino						

Please list all affected State or Federal Agencies, Local Governments or Special Districts:

City of Happy Valley Metro

Local Contact: Justin Popilek

Phone: (503) 783-3810 Extension:

Address: 16000 SE Misty Drive

Fax Number: 503-658-5174

City: Happy Valley

Zip: 97086

E-mail Address:

justinp@ci.happy-valley.or.us

ADOPTION SUBMITTAL REQUIREMENTS

This Form 2 must be received by DLCD no later than 5 days after the ordinance has been signed by the public official designated by the jurisdiction to sign the approved ordinance(s)

per ORS 197.615 and OAR Chapter 660, Division 18

- 1. This Form 2 must be submitted by local jurisdictions only (not by applicant).
- 2. When submitting, please print this Form 2 on light green paper if available.
- 3. Send this Form 2 and One (1) Complete Paper Copy and One (1) Electronic Digital CD (documents and maps) of the Adopted Amendment to the address in number 6:
- 4. Electronic Submittals: Form 2 Notice of Adoption will not be accepted via email or any electronic or digital format at this time.
- 5. The Adopted Materials must include the final decision signed by the official designated by the jurisdiction. The Final Decision must include approved signed ordinance(s), finding(s), exhibit(s), and any map(s).
- 6. DLCD Notice of Adoption must be submitted in One (1) Complete Paper Copy and One (1) Electronic Digital CD via United States Postal Service, Common Carrier or Hand Carried to the DLCD Salem Office and stamped with the incoming date stamp. (for submittal instructions, also see # 5)] MAIL the PAPER COPY and CD of the Adopted Amendment to:

ATTENTION: PLAN AMENDMENT SPECIALIST DEPARTMENT OF LAND CONSERVATION AND DEVELOPMENT 635 CAPITOL STREET NE, SUITE 150 SALEM, OREGON 97301-2540

- 7. Submittal of this Notice of Adoption must include the signed ordinance(s), finding(s), exhibit(s) and any other supplementary information (see ORS 197.615).
- 8. Deadline to appeals to LUBA is calculated **twenty-one (21) days** from the receipt (postmark date) of adoption (see <u>ORS 197.830 to 197.845</u>).
- 9. In addition to sending the Form 2 Notice of Adoption to DLCD, please notify persons who participated in the local hearing and requested notice of the final decision at the same time the adoption packet is mailed to DLCD (see <u>ORS 197.615</u>).
- 10. Need More Copies? You can now access these forms online at http://www.lcd.state.or.us/. You may also call the DLCD Office at (503) 373-0050; or Fax your request to: (503) 378-5518.

Mayor Honorable Lori DeRemer



City Manager Jason Tuck

DATE: April 8, 2011

File No. ANN-01-11/LDC-01-11/CPA-01-11

NOTICE OF EXPEDITED DECISION

This is official notice of action taken by the Happy Valley City Council pursuant to Metro Code 3.09.045 with regard to an application for annexation to the City of Happy Valley. The subject properties are described as Clackamas County Assessor Map Numbers 12E25A00700, 12E25A00800, 22E12BB05400, 22E12BB05500, 22E12BB05700, 22E12BB05800, 22E12BB05900, 22E12BB06000, 22E12BB06500, 23E06B 00490, 23E06B01100.

The City Council formally approved the subject application/petition based upon findings included within the Staff Report dated April 5, 2011, and deliberations of the City Council.

Per Metro Code 3.09.045 decisions made pursuant to an expedited process are not subject to appeal by a necessary party pursuant to Section 3.09.070.

cc:

Petitioner

Necessary Parties

File

16000 SE Misty Drive Happy Valley, Oregon 97086 Telephone: (503) 783-3800 Fax: (503) 658-5174 Website: www.ci.happy-valley.or.us

ORDINANCE NO. 413 CITY OF HAPPY VALLEY

AN ORDINANCE ANNEXING TERRITORY INTO THE CITY OF HAPPY VALLEY, OREGON AND THE NORTH CLACKAMAS PARKS AND RECREATION DISTRICT, WITHDRAWING SAID TERRITORY FROM THE CLACKAMAS COUNTY ENHANCED LAW ENFORCEMENT DISTRICT, AMENDING OFFICIAL MAP EXHIBIT 11 OF THE CITY OF HAPPY VALLEY L AND DEVELOPMENT ORDINANCE NO. 97, AND DECLARING AN EMERGENCY.

WHEREAS, pursuant to ORS 222.125 the City of Happy Valley received petitions signed by 100 percent of the owners of 100 percent of the properties with 100 percent of the assessed value of territory requesting annexation (ANN-01-11/LDC-01-11/CPA-01-11); and

WHEREAS, the proposed annexation territory consists of 11 tax lots totaling 3.76 acres of land adjacent to existing city boundaries; and

WHEREAS, the specific tax lots to be annexed include:

12E25A00700, 12E25A00800, 22E12BB05400, 22E12BB05500, 22E12BB05700, 22E12BB05800, 22E12BB05900, 22E12BB06000, 22E12BB06500, 23E06B 00490, 23E06B01100; and

WHEREAS, the City provided notice that the City Council would consider the annexation petitions, consistent with the applicable notice requirements of (1) applicable provisions of Metro Code Chapter 3.09, (2) Section 2(d) of the Urban Growth Management Agreement dated June 19, 2001, and (3) applicable state law requirements; and

WHEREAS, the City has adopted an expedited decision process for annexations consistent with Metro Code Chapter 3.09.045; and

WHEREAS, pursuant to Section 16.67.070 of the Happy Valley Municipal Code, the tax lots proposed for annexation will be re-designated and re-zoned from existing Clackamas County zones to the applicable city zoning designations per the City's Development Code; and

WHEREAS, the City Council considered the proposed annexation at its regularly scheduled City Council meeting on April 5, 2011; and

WHEREAS, the City Council finds that the proposed annexation is consistent with the City's Urban Growth Management Agreement and the approval of the voters and the consents of affected property owners; and

WHEREAS, the property described as Clackamas County Map Numbers 22E06B00490 is included within this annexation file to correct an administrative error associated with Ordinance Number 301.

WHEREAS, the City Council deems it in the public's interest to declare an emergency so that this ordinance takes effect as specified below, prior to the expiration of the 30-day period specified in the City Charter, because several of the subject properties are vacant lots that the property owner will be submitting building permits to the City for single-family home construction, subsequent to the processing of this annexation.

Now, therefore, based on the foregoing,

THE CITY OF HAPPY VALLEY ORDAINS AS FOLLOWS:

- Section 1. The City Council declares the territory described in Exhibit A, and depicted in Exhibit B is annexed to Happy Valley effective April 5, 2011.
- Section 2. The City of Happy Valley declares through the legislative process that the following city comprehensive plan designations and zoning districts shall apply to the tax lots proposed for annexation, as pursuant to Section 16.67.070 of the Happy Valley Municipal Code:

12E25A00700 - Low Density Residential (R-10) 12E25A00800 - Low Density Residential (R-10) 22E12BB05400 - Low Density Residential (R-8.5) 22E12BB05500 - Low Density Residential (R-8.5) 22E12BB05700 - Low Density Residential (R-8.5) 22E12BB05800 - Low Density Residential (R-8.5) 22E12BB05900 - Low Density Residential (R-8.5) 22E12BB06000 - Low Density Residential (R-8.5) 22E12BB06500 - Low Density Residential (R-8.5) 23E06B01100 - Institutional Public Use (IPU)

- Section 3. The City Council adopts the subject annexation application (ANN-01-11/LDC-01-11/CPA-01-11) and the associated Staff Report to the City Council dated April 5, 2011.
- Section 4. The territory described in Exhibit A, and depicted in Exhibit B is hereby annexed to the North Clackamas Parks and Recreation District and is withdrawn from the Clackamas County Enhanced Law Enforcement District effective April 5, 2011.
- As a condition for the annexation of each property in the territory described in Exhibit A and depicted in Exhibit B, the property owners, on behalf of themselves, their heirs, successors and assigns, waive their right(s) of remonstrance against the creation of any Local Improvement District created consistent with ORS Chapter 223 and/or Happy Valley Municipal Code Chapter 3.12 for a period of 10 years from the effective date of the annexation.

Section 6. The City Recorder is directed to:

- 1. File a copy of this ordinance and the statements of consent to annexation consistent with ORS 222.180 with the Secretary of State and Department of Revenue;
- 2. Mail a copy of this ordinance to Metro including the required fee consistent with Metro Code Chapter 3.09.030(e); and
- 3. Mail a copy of this ordinance to Clackamas County and any other necessary parties consistent with Metro Code Chapter 3.09.030(e).

Section 7. An emergency is declared to exist and as provided by Section 17 of the Happy Valley City Charter this ordinance takes effect on April 5, 2011.

COUNCIL APPROVAL AND UNANIMOUS ADOPTION AT ONE MEETING: [April 5, 2011]

Lori DeRemer Mayor

Adoption and date attested by:

Marylee Walden City Recorder

City of Happy Valley, City Council

AGENDA STATEMENT

Meeting Date April 5, 2011

Agenda Item No.

(# To be assigned by Exec. Asst.)

Item Title

Annexation File: ANN-01-11/LDC-01-11/CPA-01-11

Prepared by

Department

Justin Popilek

Community Development

Explanation

File Number ANN-01-11/LDC-01-11/CPA-01-11 proposes to annex and apply city zoning to 11 tax lots, totaling approximately 3.76 acres in size.

Special Issues

Six of the subject properties are recently platted vacant lots that are now owned by a home builder who has petitioned to annex for the purpose of processing their building permits through the City's Building Department.

Financial Impact

Increased tax revenue for each annexed property versus future services to each property

Recommendation

Staff recommends approval of ANN-01-11/LDC-01-11/CPA-01-11.

Planning Commission Recommendation

N/A

Attachments

- 1. Staff Report (ANN-01-11/LDC-01-11/CPA-01-11)
- 2. Ordinance #413

AGENDA STATEMENT MUST BE LIMITED TO ONE PAGE

Mayor Honorable Lori DeRemer



City Manager Jason A. Tuck

CITY OF HAPPY VALLEY

STAFF REPORT TO THE CITY COUNCIL

April 5, 2011

ANNEXATION APPLICATION (File Number: ANN-01-11/LDC-01-11/CPA-01-11)

I. GENERAL INFORMATION

PROPOSAL:

The City seeks approval of the annexation of 11 properties, with a cumulative area of approximately 3.76 acres, and the legislative rezoning of the subject properties to Happy Valley zoning designations, as set forth in Section 16.67.070 of the City's Land Development Code (LDC). The subject properties currently have residential Clackamas County zoning designations. This proposal will rezone the subject properties from their existing zoning designations to equivalent Happy Valley zoning designations.

APPLICANT:

City of Happy Valley 16000 SE Misty Drive Happy Valley, OR 97086

PROPERTY OWNER:

See Attached List – Exhibit B

EXHIBITS:

Exhibit A- Legal Description

Exhibit B- Annexation Area Map/Property Owner List

Exhibit C- Annexation Application/Petition

16000 SE Misty Drive Happy Valley, Oregon 97086 Telephone: (503) 783-3800 Fax: (503) 658-5174 Website: www.ci.happy-valley.or.us

APPLICABLE CRITERIA:

Applicable sections of the City of Happy Valley Municipal Code; Title 16 (Land Development Code), including Section 16.67.070 (Annexations); applicable sections of the City of Happy Valley Comprehensive Plan; Metro Code 3.09.045; and, ORS 222.111 and 222.125.

BACKGROUND:

The City of Happy Valley makes available petitions for annexation to area property owners and received signed petitions requesting annexation from the owners of the subject properties.

GENERAL DISCUSSION:

The proposed annexation was initiated by petitions signed by the owners of 100 percent of the property owners that represent 100 percent of the assessed value, and that represent at least 50 percent of the electors within the area being annexed. The petition meets the requirements of Metro Ordinance Number 98-791, Chapter 3.09.045, and ORS 222.125.

The properties to be annexed are in various locations, adjacent to the existing city limits, as noted on Exhibit "B". The legal descriptions for the areas proposed for annexation are attached as Exhibit "A" and the annexation application data forms for the areas to be annexed are attached as Exhibit "C".

The proposed annexation incorporates 11 properties consisting of 3.76 acres adjacent to the existing city limits of the City of Happy Valley. The desire of the property owners to obtain city services and land use regulations for the subject properties have prompted the proposed annexation request.

This staff report outlines the subject properties as to their specific configuration, existing land use, population, assessed value and other criteria for approval of boundary changes. See attached Exhibit "A".

The proposed annexation boundaries have been drawn up to include only the properties represented by the property owner or his representative who signed the annexation petitions.

This proposed annexation complies with the present agreements the City has with various urban service providers. The subject properties are currently within Clackamas County Service District #1 (CCSD #1), which provides sanitary sewer and stormwater services to the City and other urbanized areas of Clackamas County. Subsequent to the approval of this application, the owners of the subject properties will be required to annex into Clackamas County Service District #5 (CCSD #5) for street lighting and the North Clackamas Parks and Recreation District (NCPRD). The subject properties will need to be removed from the Clackamas County Enhanced Law Enforcement District.

CCSD #1 will be the provider of sanitary and stormwater services. Six of the 11 properties proposed for annexation are recently platted lots, created as part of "Waterford Park", and have all Level 1 services available, including sanitary and stormwater services. Four of the 11 properties proposed for annexation are not in CCSD #1 and will be required to annex to the District at the time connections to services become available. One of the 11 subject properties has the potential to develop and is adjacent to all Level 1 services. Prior to the development of this property, CCSD #1 will evaluate how to best provide sanitary and stormwater services.

The subject properties are directly adjacent to the city limits of the City of Happy Valley and are within the designated dual interest area of the City of Happy Valley and Clackamas County Urban Growth Management Agreement (UGMA). The properties associated with this annexation are consistent with the provisions of the UGMA. Both the planning and public facilities provisions are contained within the City of Happy Valley/Clackamas County UGMA. The properties being considered for annexation are not subject to any additional agreements between the City and other agencies that would affect planning or urban services to the subject properties.

Happy Valley Comprehensive Plan Policies 4 through 7 address urbanization of lands from rural to urban uses. The annexation area satisfies the applicable provisions of these policies by providing land for urban development that can be, or currently is, adequately served with Level 1 services and facilities.

The Metro Regional Framework Plan contains standards and criteria guiding the management and expansion of the Urban Growth Boundary (UGB), but most are not directly applicable to this annexation application. The Framework Plan does address the issues of annexation of properties to cities as appropriate to ensure adequate government jurisdiction and public facilities review and approvals.

The Metro Urban Growth Management Functional Plan (UGMFP) contains population and household growth figures for each jurisdiction in the region, including the City of Happy Valley. These figures should be accommodated over the next 20 years. The approval of this annexation request will contribute land toward future urban-level uses at the densities specified in the functional plan.

Any future development within the subject properties proposed for annexation will comply with all the applicable regional, County and City plans.

II. FINDINGS OF FACT

STATEWIDE PLANNING GOALS (DLCD)

"Goal 1: Citizen Involvement (660-015-0000(1))

Goal 1 specifies that each city adopt a program for citizen involvement that clearly defines the procedures by which the general public will be involved in the ongoing land-use planning process. This program shall provide for continuity of citizen participation and of information that enables citizens to identify and comprehend the issues.

Response:

The City of Happy Valley provided notice to all interested parties, necessary parties, and land owners within 300 feet. The notice stated that the process would be expedited. This criterion has been satisfied.

Goal2: Land Use Planning 660-015-0000(2))

Goal 2 specifies the need to establish a land use planning process and policy framework as a basis for all decision and actions related to use of land and to assure an adequate factual base for such decisions and actions.

Response:

The City's LDC establishes provisions for the expedited annexation process and county to city zoning conversion. This staff report and findings demonstrate compliance with applicable policies and regulations of all local, regional, and state regulations. This criterion has been satisfied.

Goal 10: Housing (660-015-0000(10))

Goal 10 specifies that each city must plan for and accommodate needed housing types, such as multifamily and manufactured housing. It requires each city to inventory its buildable lands, project future needs for such lands, and plan and zone enough buildable land to meet those needs. It also prohibits local plans from discriminating against needed housing types.

Response:

The subject properties are located within an area that has already been comprehensively planned for by either Clackamas County or the City of Happy Valley. The proposed annexation would provide additional lots for residential construction within the City that is adjacent to areas that have already been established as residential uses and public parks. The annexation is compliant with the City's Comprehensive Plan goals and policies pertaining to Goal 10 and the UGMFP (see Compliance with Regional Goals) and therefore, this criterion has been satisfied.

Goal 11: Public Facilities and Services ((660-015-0000(11))

Goal 11 calls for efficient planning of public services such as sewers, water, law enforcement, and fire protection. The goal's central concept is that the public services should be planned in accordance with a community's needs and capacities rather than be forced to respond to development as it occurs.

Response:

Metro Code (3.09.045.d) requires that boundary change proposals meet minimum criteria that include addressing the capacity for urban services. Boundary changes must be consistent with ORS 195.065 and regional and statewide land use goals, including Goal 11.

Some of the subject properties are currently within CCSD #1, which provides sanitary sewer and stormwater services to the City and other urbanized areas of Clackamas County. Six of the 11 properties proposed for annexation are recently platted lots, created as part of "Waterford Park", and have all Level 1 services available, including sanitary and stormwater services. Four of the 11 properties proposed for annexation are not in CCSD #1 and will be required to annex to the District at the time connections to services become available. One of the 11 subject properties has the potential to develop and is adjacent to all Level 1 services. Prior to the development of this property, WES will evaluate how to best provide sanitary and stormwater services to these undeveloped properties.

Sunrise Water Authority (SWA) provides water to the City of Happy Valley. The properties proposed for annexation are currently, and will continue to be, within the service area of SWA. The future water supply needs of the subject properties will be evaluated and planned for by SWA.

This annexation proposal is consistent with Goal 11. Public services to the annexation areas have already been planned for and anticipated to occur because it is within the existing UGB. Extension of the public services that are not currently available to the subject properties will occur with future development. This criterion has been satisfied.

Goal 12: Transportation ((660-015-0000(12))

Goal 12 calls for the provision of "a safe, convenient and economic transportation system." It asks for communities to address the needs of the "transportation disadvantaged.

Response:

The Happy Valley Transportation System Plan (TSP) has been updated to include the area proposed for annexation. The TSP was adopted in December 1998; and amended in 2001, 2006, 2009, and 2010. The TSP includes an inventory of the existing transportation system, addresses current problem areas, and evaluates future needs for both motorized and non-motorized transportation options. The TSP is consistent with the Transportation Planning Rule (TPR), the Metro Regional Transportation Plan (RTP), the Clackamas County Comprehensive Plan and Pedestrian and Bicycle Master Plan, and the Oregon Department of Transportation Oregon Transportation Plan (OTP). This criterion has been satisfied.

Goal 14: Urbanization ((660-015-0000(14))

Goal 14 requires cities to estimate future growth and needs for land and then plan and zone enough land to meet those needs. It calls for each city to establish an "urban growth boundary' (UGB) to "identify and separate urbanizable land from rural land." It specifies seven factors that must be considered in drawing up a UGB. It also lists four criteria to be applied when undeveloped land within a UGB is to be converted to urban uses."

Response:

The Happy Valley Comprehensive Plan (1984) and East Happy Valley Comprehensive Plan Update (2009) established a UGB based on the seven criteria outlined in Goal 14. UGB expansions are also regulated regionally through the Metro Regional Framework Plan and UGMFP. The Regional Framework Plan stipulates that cities plan for growth and utilize available land in a manner that is consistent with the regional goals contained in the plan. The City has identified an expansion area from the current city limits. The subject properties proposed for annexation are within this identified area. Through the legislative process, the City is proposing to apply city zoning designations that are the equivalent of the existing Clackamas County zoning designations, to be consistent with the existing Clackamas County Comprehensive Plan. The Clackamas County Comprehensive Plan was established in compliance with Goal 14, therefore, this criterion has been satisfied.

Oregon Revised Statues (ORS)

"ORS 222.111 - [...] (2) A proposal for annexation of territory to a city may be initiated by the legislative body of the city, on its own motion, or by a petition to the legislative body of the city by owners of real property in the territory to be annexed.

Response:

This annexation was the result of petitions filed by the property owners or their representatives who own properties that are contiguous to the city limits of Happy Valley. The criterion has been satisfied.

ORS 222.125 - Annexation by consent of all owners of land and majority of electors; proclamation of annexation. The legislative body of a city need not call or hold an election in the city or in any contiguous territory proposed to be annexed or hold the hearing otherwise required under ORS 222.120 when all of the owners of land in that territory and not less than 50 percent of the electors, if any, residing in the territory consent in writing to the annexation of the land in the territory and file a statement of their consent with the legislative body. Upon receiving written consent to annexation by owners and electors under this section, the legislative body of the city, by resolution or ordinance, may set the final boundaries of the area to be annexed by a legal description and proclaim the annexation."

Response:

The application was initiated by petitions from owners of 100 percent of the land in the territory to be annexed and 50 percent of the electors in the territory to be annexed. The criterion has been satisfied.

REGIONAL LAND USE REQUIREMENT

"Metro Code 3.09.045 – Expedited Decisions

(a) The governing body of a city or Metro may use the process set forth in this section for minor boundary changes for which the petition is accompanied by the written consents of one hundred percent of property owners and at least fifty percent of the electors, if any, within the affected territory. No public hearing is required.

Response:

The City of Happy Valley established an expedited decision process through the adoption of Resolution Number 05-13. The City has received written consent in the form of petitions from 100 percent of the property owners and 50 percent the electors within the affected territory. The criterion has been satisfied.

(b) The expedited process must provide for a minimum of 20 days' notice prior to the date set for decision to all necessary parties and other persons entitled to notice by the laws of the city or Metro. The notice shall state that the petition is subject to the expedited process unless a necessary party gives written notice of its objection to the boundary change.

Response:

The City of Happy Valley provided notice to all interested parties necessary parties, and land owners within 300 feet of the subject properties. The notice stated that the process would be expedited. This criterion has been satisfied.

- (c) At least seven days prior to the date of decision the city or Metro shall make available to the public a report that includes the following information:
 - (1) The extent to which urban services are available to serve the affected territory, including any extra-territorial extensions of service;
 - (2) Whether the proposed boundary change will result in the withdrawal of the affected territory from the legal boundary of any necessary party; and
 - (3) The proposed effective date of the boundary change.

Response:

A brief report, addressing the applicable criteria in Section 3.09.045 was available to the public on Tuesday, March 29, 2011, this criterion has been satisfied.

- (d) To approve a boundary change through an expedited process, the city shall:
 - (1) Find that the change is consistent with expressly applicable provisions in: (A) Any applicable urban service agreement adopted pursuant to ORS 195.065;

Response:

The proposed annexation is consistent with ORS 195.065. As stated above, the subject properties would generally remain within service districts already serving the area. Six of the 11 properties proposed for annexation are recently platted lots, created as part of "Waterford Park", and have all Level 1 services available, including sanitary and stormwater services. Four of the 11 properties proposed for annexation are not in CCSD #1 and will be required to annex to the District at the time connections to services become available. One of the 11 subject properties has the potential to develop and is adjacent to all Level 1 services. Also, the subject properties will be required to annex into CCSD #5, which will provide street lighting at the time of development.

SWA provides water to the City of Happy Valley. The properties proposed for annexation are currently, and will continue to be, within the service area of SWA. The future water supply needs of the subject properties will be evaluated and planned for by SWA. This criterion has been satisfied.

(B) Any applicable annexation plan adopted pursuant to ORS 195.205;

Response:

The proposed annexation is consistent with the City's annexation plan. This criterion has been satisfied.

(C) Any applicable cooperative planning agreement adopted pursuant to ORS 195.020(2) between the affected entity and a necessary party;

Response:

The proposed annexation is not in violation of any cooperative planning agreements the City has with other entities. The City of Happy Valley has planning jurisdiction for land use and transportation actions within city limits. The proposed annexation is compliant with the Happy Valley Comprehensive Plan and LDC. The criterion has been satisfied.

(D) Any applicable public facility plan adopted pursuant to a statewide planning goal on public facilities and services; and

Response:

The proposed annexation would not interfere with the provision, quality, or quantity of public facilities and services. The subject properties are located in an area where most urban services have already been installed. The criterion has been satisfied.

(E) Any applicable comprehensive plan; and

The Happy Valley Comprehensive Plan and LDC do not contain applicable standards or criteria for boundary changes. However, the proposed annexation does meet applicable Metro and statewide planning requirements as addressed in this report. The criterion has been satisfied.

- (2) Consider whether the boundary change would:
 - (A) Promote the timely, orderly and economic provision of public facilities and services;
 - (B) Affect the quality and quantity of urban services; and
 - (C) Eliminate or avoid unnecessary duplication of facilities or services.

Response:

The proposed annexation would not interfere with the provision, quality, or quantity of public facilities and services. The subject properties are located in an area where most urban services have already been installed. The criterion has been satisfied.

(e) A city may not annex territory that lies outside the UGB, except it may annex a lot or parcel that lies partially within and outside the UGB. Neither a city nor a district may extend water or sewer services from inside a UGB to territory that lies outside the UGB."

Response:

The subject properties having petitioned for annexation are within the existing Metro UGB. The criterion has been satisfied.

CITY OF HAPPY VALLEY COMPREHENSIVE PLAN

Comprehensive Plan Policies

"Policy 4: To insure orderly development in the City of Happy Valley through formulation of growth management policies and guidelines which will determine that development can occur only when adequate levels of services and facilities are or will be available.

Response:

The subject properties are located where most urban services are currently available. Five of the subject properties do not have all Level 1 services available, urban services will be required to be in place if any development activity is to occur on these properties. This criterion has been satisfied.

Policy 5: To encourage controlled development while maintaining and enhancing the physical resources which make Happy Valley a desirable place to live.

Response:

The subject properties are located within an area that has been comprehensively planed for by Clackamas County. This plan was created with preservation and enhancement of physical resources as a goal. This criterion has been satisfied.

Policy 6: To assure that the development of properties is commensurate with the character and physical limitations of the land in the Happy Valley area as determined by the available base information and the Composite Development Suitability analysis.

Response:

Compliance with this policy will be evaluated when/if individual proposals for development/construction are submitted to the City on any of the subject properties. This criterion has been satisfied.

Policy 7: To coordinate with the Metropolitan Service District (Metro) on any proposed changes or adjustments of the Urban Growth Boundary in the immediate vicinity of the City."

Response:

There are no proposed changes or adjustments to the UGB associated with this annexation application. This criterion is not applicable.

CITY OF HAPPY VALLEY MUNICIPAL CODE

Happy Valley Land Development Code

"16.67Comprehensive Plan Map, Specific Area Plans, Land Use District Map and Text Amendments

[...]

16.67.070 Annexations.

A. Except as provided in subsection B of this section, when a property or area is annexed to the City from unincorporated Clackamas County with an accompanying Clackamas County Comprehensive Plan designation and zone, the action by the City Council to annex the property or area shall include an ordinance to amend the City's Comprehensive Plan map/zoning map to reflect the conversion from the County designation/zone to a corresponding City designation/zone, as shown in Table 16.67.070-1 below.

{...,I

- B. When an unincorporated property within the East Happy Valley Comprehensive Plan area, Aldridge Road Comprehensive Plan area, or the Rock Creek Mixed Employment Comprehensive Plan area is annexed to the City, the property shall be rezoned to the applicable zoning designation in the Comprehensive Plan pursuant to the applicable requirements of the Land Development Code.
- C. For any proposed annexation to the City, application shall be made directly to the City of Happy Valley on the appropriate forms and accompanied with the required fee. Upon receipt of a copy of the form, the City shall schedule a public hearing before the Planning Commission, which shall make a recommendation to the City Council. The City may utilize any lawful annexation process under state, regional or local law, including the expedited annexation process established in the Metro Code. An expedited annexation process shall be sent directly to the City Council for review. Expedited annexations shall be processed as an ordinance pursuant to the City of Happy Valley Charter.
- D. For any proposed deannexation from the City, application shall be made directly to the City of Happy Valley on the appropriate forms and accompanied with the required fee. Upon receipt of a copy of the form the City shall schedule a public hearing before the Planning Commission, which shall make a recommendation to the City Council."

Response:

Pursuant to subsection "A" above, the properties associated with this annexation file will receive city zoning designations. As a result, if the proposed annexation is approved, an ordinance to amend the City's Comprehensive Plan map/zoning map will be passed that reflects the zoning conversion of the subject properties from their Clackamas County zoning designations to Happy Valley zoning designations. These criteria have been satisfied.

III. <u>CONCLUSION:</u>

Staff has determined that the above findings demonstrate that the proposed annexation and zoning conversion of the subject properties satisfy the requirements of the City of Happy Valley Comprehensive Plan and LDC, Metro Code 3.09, Oregon Revised Statutes and Statewide Planning Goals. Staff, therefore, recommends the City Council approve application ANN-01-11/LDC-01-11/CPA-01-11.

ENGINEERING PLANNING FORESTRY

13910 S.W. Galbreath Dr., Suite 100 Sherwood, Oregon 97140 Phone: (503) 925-8799

Fax: (503) 925-8969



LANDSCAPE ARCHITECTURE SURVEYING

AKS Group of Companies: SHERWOOD, OREGON REDMOND, OREGON VANCOUVER, WASHINGTON www.aks-eng.com

EXHIBIT A

Legal Description Annexation Parcel

A tract of land located in the Northeast One-Quarter of Section 25, Township 1 South, Range 2 East, Willamette Meridian, Clackamas County, Oregon and being more particularly described as follows:

Beginning at the North One-Quarter Corner of Section 25, thence along the north line of said Section, also being the centerline of SE Clatsop Street, South 86°31'06" East 978.26 feet to a point; thence South 01°35'40" West 262.52 feet to the southeast corner of Document Number 2010-43570 and the True Point of Beginning; thence along the east line of Deed Book 611 Page 180 and Document Number 69-10827 and the City of Happy Valley City Limits South 01°35'40" West 100.00 feet to a point; thence leaving the City of Happy Valley City Limits and along the south line of said Document Number 69-10827 North 86°31'06" West 140.02 feet to a point on the easterly line of SE 155th Avenue (the northerly east line of Parcel 1 of Partition Plat Number 2004-075); thence along said easterly lines of SE 155th Avenue and the City of Happy Valley City Limits North 01°35'40" East 100.00 feet to the northwest corner of said Deed Book 611 Page 180; thence along the north line of said Deed and the City of Happy Valley City Limits South 86°31'06" East 140.02 feet to the True Point of Beginning.

The above described tract of land contains 13,994 square feet, more or less. The Basis of Bearings is Partition Plat Number 2004-075, Clackamas County Surveyor's office.


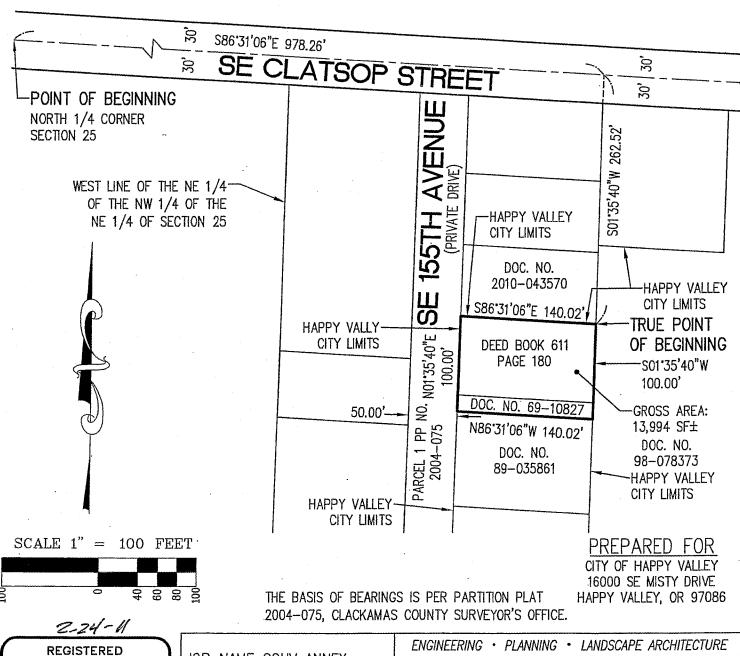


EXHIBIT B

A TRACT OF LAND LOCATED IN THE NORTHEAST 1/4 OF SECTION 25, TOWNSHIP 1 SOUTH, RANGE 2 EAST, WILLAMETTE MERIDIAN, CLACKAMAS COUNTY, OREGON



PROFESSIONAL LAND SURVEYOR

OREGON JANUARY 9, 2007 NICK WHITE 70652LS

RENEWS: 6/30/12

JOB NAME: COHV ANNEX

JOB NUMBER: 2582

DRAWN BY: MSK

CHECKED BY: NSW

DWG NO.: 2582ANNEX

FORESTRY • SURVEYING



LICENSED IN OR & WA

13910 SW GALBREATH DRIVE, SUITE 100 SHERWOOD, OR 97140 PHONE: (503) 925-8799 FAX: (503) 925-8969

OFFICES LOCATED IN REDMOND, OR & VANCOUVER, WA

ENGINEERING PLANNING FORESTRY

13910 S.W. Galbreath Dr., Suite 100 Sherwood, Oregon 97140 Phone: (503) 925-8799

Fax: (503) 925-8969



LANDSCAPE ARCHITECTURE SURVEYING

AKS Group of Companies: SHERWOOD, OREGON REDMOND, OREGON VANCOUVER, WASHINGTON www.aks-eng.com

EXHIBIT A

Legal Description Annexation Parcel

Lots 1, 2, 4, 5, 6, and 11 of the Plat of "Waterford Park" Plat Number 4219, Parcel 1 of Partition Plat Number 2002-103 and a tract of land located in the Northwest One-Quarter of Section 12, Township 2 South, Range 2 East, and in the Northeast One-Quarter of Section 11, Township 2 South, Range 2 East, Willamette Meridian, Clackamas County, Oregon and being more particularly described as follows:

Beginning at the northeast corner of Lot 1 of the Plat of "Waterford Park", thence along the east line of said Plat and the southerly extension thereof South 00°03'36" West 445.61 feet to the southerly rightof-way line of SE Wenzel Drive (variable width right-of-way); thence along said southerly right-ofway line North 89°58'07" West 285.34 feet to a point; thence along a curve to the left with a Radius of 150.00, Delta of 40°46'32", Length of 106.75 feet, and a Chord of South 69°38'40" West 104.51 feet to a point; thence along a curve to the right with a Radius of 250.00 feet, Delta 39°52'25", Length of 173.98 feet, and a Chord of South 69°11'36" West 170.49 feet to a point; thence South 89°07'49" West 60.82 feet to a point; thence along a curve to the left with a Radius of 14.50 feet, Delta of 90°04'28", Length of 22.80 feet, and a Chord of South 44°05'35" West 20.52 feet to a point on the easterly rightof-way line of SE 142nd Avenue (35.00 feet from centerline); thence along said easterly right-of-way line South 00°56'39" East 138.79 feet to a point; thence South 14°23'21" West 192.78 feet to a point; thence North 75°36'39" West 5.00 feet to a point on said easterly right-of-way line (30.00 feet from centerline); thence continuing along said easterly right-of-way line South 14°23'21" West 14.99 feet to a point on the City of Happy Valley City Limits; thence along said City Limits South 88°53'34" West 62.26 feet to point on the westerly right-of-way line of SE 142nd Avenue (30.00 feet from centerline); thence leaving said City Limits and along said westerly right-of-way line North 14°23'21" East 215.66 feet to a point; thence North 00°56'39" West 194.64 feet to a point on the westerly extension of northerly right-of-way line of SE Wenzel Drive; thence along said westerly extension and said northerly right-way-way line North 89°07'49" East 140.40 feet to a point; thence along a curve to the left with a Radius of 200.00 feet, Delta of 39°51'56", Length of 139.16 feet, and a Chord of North 69°11'51" East 136.37 feet to a point; thence along a curve to the right with a Radius of 200.00 feet, Delta of 40°44'37", Length of 142.22 feet, and a Chord of North 69°38'11" East 139.24 feet to a point; thence South 89°59'30" East 239.48 feet to a point; thence along a curve to the left with a Radius of 14.00 feet, Delta of 89°56'54", Length of 21.98 feet, and a Chord of North 45°02'03" East 19.79 feet to a point on the westerly right-of-way line of SE Crosswater Way (32.00 foot wide right-of-way); thence along said westerly right-of-way line North 00°03'36" East 52.41 feet to the southeast corner of Lot 11 of said Plat; thence along the south line of said Lot 11 North 89°59'35" West 110.00 feet to the southwest corner of said Lot 11; thence along the west line of said Lot 11 North 00°00'25" East 62.00 feet to the northwest corner of Said Lot 11; thence along the north line of said Lot 11 South 89°59'35" East 110.06 feet to a point on the westerly right-of-way line of SE Crosswater Way (32.00 foot wide right-of-way); thence along said westerly right-of-way line North 00°03'36" East 56.71 feet to a point; thence along a curve to the left with a Radius of 11.00 feet, Delta of 28°45'28", Length of 5.52 feet, and a Chord of North 14°19'18" West 5.46 feet to the southeast corner of Parcel 1 of Partition Plat

Number 2002-103; thence along the south line of said Parcel 1 North 89°59'40" West 218.76 feet to the easterly northeast corner of Lot 6 of the Plat of "Waterford Park"; thence along the east line of said Lot 6 South 00°00'25" West 91.01 feet to the southeast corner of said Lot 6; thence along the south line of said Lot 6 North 89°55'10" West 77.83 feet to the southwest corner of said Lot 6; thence along the west line of said Lot 6 and the west line of Lots 5 and 4 of said Plat North 00°04'50" East 294.54 feet to the northwest corner of said Lot 4; thence along the north line of said Lot 4 North 89°44'46" East 83.77 feet to the northeast corner of said Lot 4; thence along the east line of said Lot 4 South 00°15'14" East 90.00 feet to the southwest corner of Lot 3 of said Plat; thence along the south line of said Lot 3 North 89°44'46" East 82.00 feet to the southwest corner of Lot 2 of said Plat; thence along the west line of said Lot 2 North 00°15'14" West 90.00 feet to the northwest corner of said Lot 2; thence along the north line of said Lot 2 and the north line of Lot 1 of said Plat North 89°44'46" East 163.99 feet to the Point of Beginning.

The above described tract of land contains 3.19 acres, more or less. The Basis of Bearings is per the Plat of "Waterford Park" Plat Number 4219, Clackamas County Survey Records.


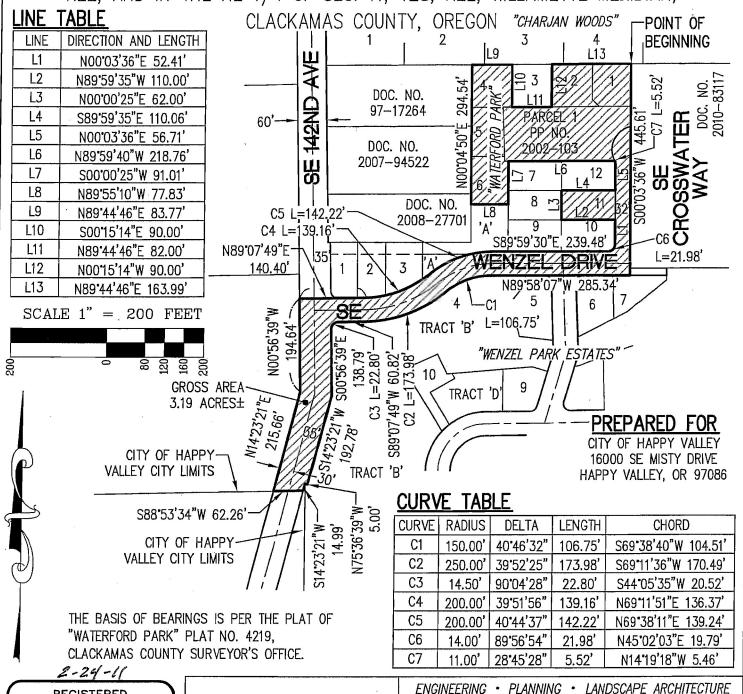


EXHIBIT B

LOTS 1, 2, 4, 5, 6, AND 11 OF "WATERFORD PARK", PARCEL 1 OF PARTITION PLAT NO. 2002–103, AND A TRACT OF LAND LOCATED IN THE NW 1/4 OF SEC. 12, T2S, R2E, AND IN THE NE 1/4 OF SEC. 11, T2S, R2E, WILLAMETTE MERIDIAN,



REGISTERED PROFESSIONAL LAND SURVEYOR

> OREGON JANUARY 9, 2007 NICK WHITE 70652LS

RENEWS: 6/30/12

JOB NAME: COHV ANNEX

JOB NUMBER: 2582

DRAWN BY: MSK

CHECKED BY: NSW

DWG NO.: 2582ANNEX

ENGINEERING • PLANNING • LANDSCAPE ARCHITECTURE FORESTRY • SURVEYING



LICENSED IN OR & WA

13910 SW GALBREATH DRIVE, SUITE 100 SHERWOOD, OR 97140 PHONE: (503) 925-8799

FAX: (503) 925—8969

OFFICES LOCATED IN REDMOND, OR & VANCOUVER, WA

ENGINEERING PLANNING FORESTRY

13910 S.W. Galbreath Dr., Suite 100 Sherwood, Oregon 97140 Phone: (503) 925-8799

Fax: (503) 925-8969



LANDSCAPE ARCHITECTURE SURVEYING

AKS Group of Companies: SHERWOOD, OREGON REDMOND, OREGON VANCOUVER, WASHINGTON www.aks-eng.com

EXHIBIT A

Legal Description Annexation Parcel

A tract of land located in the Northwest One-Quarter of Section 6, Township 2 South, Range 3 East, Willamette Meridian, Clackamas County, Oregon and being more particularly described as follows:

Beginning at the Northwest Corner of Section 6 thence South 00°00'00" East 931.37 feet to a point; thence North 90°00'00" East 919.34 feet to the northwest corner of Document Number 96-028388 and the True Point of Beginning; thence along the north line of said Document South 89°26'07" East 16.00 feet to the northeast corner of said Document; thence along the east line of said Document and the City of Happy Valley City Limits South 01°37'53" West 577.57 feet to a point on the northerly right-of-way line of SE Sunnyside Road (variable width); thence along said northerly right-of-way line North 88°51'48" West 16.00 feet to a point; thence along the west line of said Document and the City of Happy Valley City Limits North 01°37'53" East 577.41 feet to the True Point of Beginning.

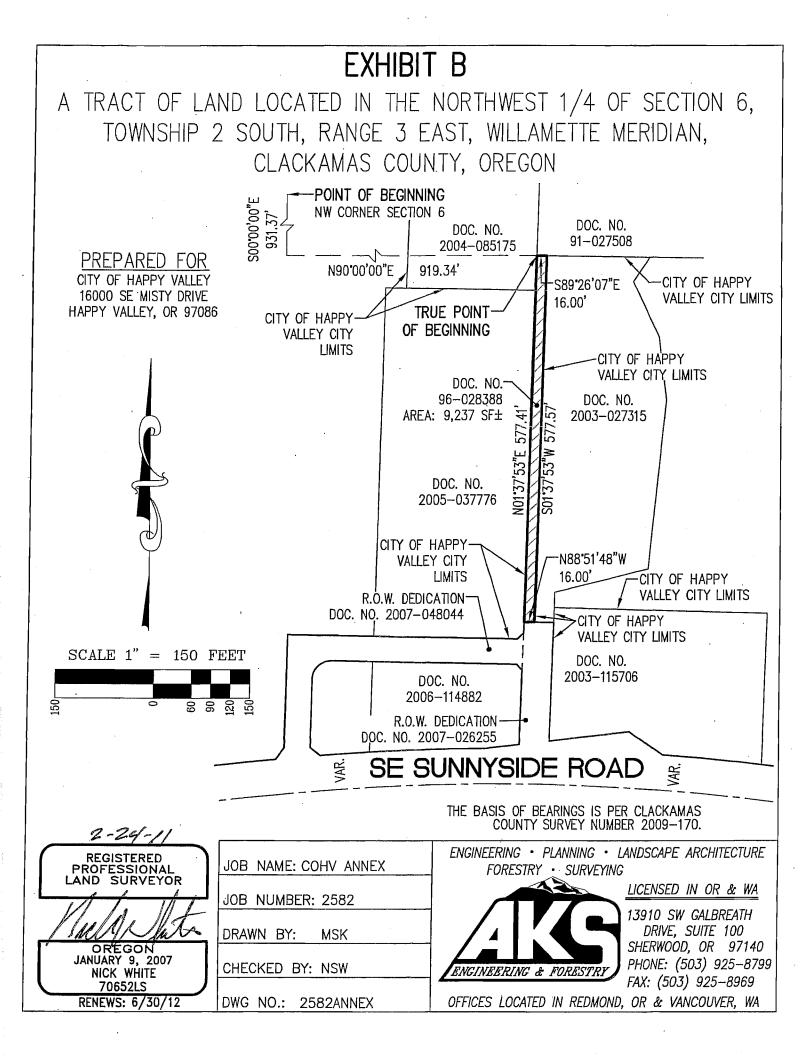
The above described tract of land contains 9,237 square feet, more or less. The Basis of Bearings is Clackamas County Survey Number 2009-170.

PROFESSIONAL LAND SURVEYOR

OREGON

JAN 8, 2007

MCA WHITE



ENGINEERING PLANNING FORESTRY

13910 S.W. Galbreath Dr., Suite 100 Sherwood, Oregon 97140

Phone: (503) 925-8799 Fax: (503) 925-8969



LANDSCAPE ARCHITECTURE SURVEYING

AKS Group of Companies: SHERWOOD, OREGON REDMOND, OREGON VANCOUVER, WASHINGTON www.aks-eng.com

EXHIBIT A

Legal Description Annexation Parcel

Parcel 1 of Partition Plat Number 1996-62, located in the Northwest One-Quarter of Section 6, Township 2 South, Range 3 East, Willamette Meridian, Clackamas County, Oregon and being more particularly described as follows:

Beginning at the northwest corner of Parcel 1 of Partition Plat Number 1996-62, being on the southerly right-of-way line of SE Sunnyside Road (55.94 feet from centerline) and the southerly line of City of Happy Valley City Limits, thence along said southerly right-of-way line South 76°22'02" East 305.00 feet to the northeast corner of said Parcel; thence along the east line of said Parcel and the City of Happy Valley City Limits South 00°46'43" West 174.41 feet to the southeast corner of said Parcel; thence along the southerly line of said Parcel and the City of Happy Valley City Limits South 89°40'17" West 333.30 feet to the southwest corner of said Parcel 1; thence along the southerly westerly line of said Parcel 1 and the easterly line of City of Happy Valley City Limits North 03°57'25" East 161.67 feet to an angle point in said west line; thence continuing along said west line and said east line of City of Happy Valley City Limits North 17°55'02" East 91.34 feet to the Point of Beginning.

The above described tract of land contains 1.58 acres, more or less. The Basis of Bearings is Clackamas County Survey Number 2009-170.


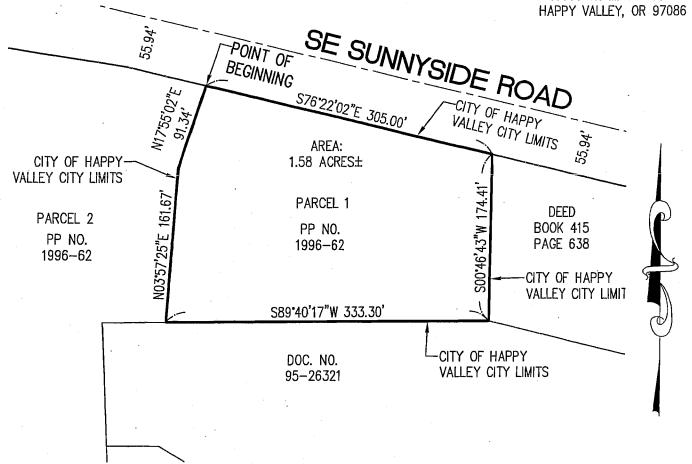



EXHIBIT B

PARCEL 1 OF PP NO. 1996-62, LOCATED IN THE NORTHWEST 1/4 OF SECTION 6, TOWNSHIP 2 SOUTH, RANGE 3 EAST, WILLAMETTE MERIDIAN, CLACKAMAS COUNTY, OREGON

PREPARED FOR

CITY OF HAPPY VALLEY
16000 SE MISTY DRIVE
HAPPY VALLEY OR 97086





THE BASIS OF BEARINGS IS PER CLACKAMAS COUNTY SURVEY NUMBER 2009-170.

REGISTERED PROFESSIONAL LAND SURVEYOR

2.24-61

OREGON
JANUARY 9, 2007
NICK WHITE
70652LS

RENEWS: 6/30/12

JOB NAME: COHV ANNEX

JOB NUMBER: 2582

DRAWN BY: MSK

CHECKED BY: NSW

DWG NO.: 2582ANNEX

ENGINEERING • PLANNING • LANDSCAPE ARCHITECTURE FORESTRY • SURVEYING



LICENSED IN OR & WA

13910 SW GALBREATH DRIVE, SUITE 100 SHERWOOD, OR 97140 PHONE: (503) 925–8799 FAX: (503) 925–8969

OFFICES LOCATED IN REDMOND, OR & VANCOUVER, WA

12E25A 00800 Happy Valley 23E06B 00490 22E12BB05500 22E12BB 05400 22E12BB05700 22E12BB05900 22E12BB05800 22E12BB06500-22E12BB06000

Proposed Annexation Properties





A	В	С	D	E	F	G	Н	I	J	K	L	М	N
1 ANN-01-11	ANN-01-11												
2 PROPERTY OWNER	TAX MAP/LOT	EXHIBIT# E	HVCP	SITE ADDRESS	CITY	MAILING ADDR	STATE	ZIP	ZONING	ACRES	ASSESED VALUE	# DU	# PEOPLE
3													
4 Michael Lesh	23E06B 00490			16415 SE Sunnyside Rd	Clackamas		OR	97015	RRFF5	0.22	8,659.00		0
5													
6 Hobart C & Meiriella M Manns	12E25A00700			8646 SE 155th Avenue	Clackamas		OR	97015	FF10	0.26	113,321.00		
7	12E25A00800			No Situs	Clackamas		OR	97015	FF10	0.06	1,547.00		
8			_										
9 Curt Gibson	22E12BB05400			14687 SE Crosswater Way	Clackamas		OR	97015	R8.5	0.17	81,271.00		
10	22E12BB05500			14675 SE Crosswater Way	Clackamas		OR	97015	R8.5	0.17			
11	22E12BB05700			14689 SE Island Woods Ct	Clackamas		OR	97015	R8.5	0.17	237,028.00		
12	22E12BB05800			14705 SE Island Woods Ct	Clackamas		OR	97015	R8.5	0.16	230,186.00		
13	22E12BB05900			14780 SE 142nd Ave	Clackamas		OR	97015	R8.5	0.63	304,740.00		
14	22E12BB06000			14757 SE Island Woods Ct	Clackamas		OR	97015	R8.5	0.18	207,838.00		
15	22E12BB06500			14769 SE Crosswater Way	Clackamas		OR	97015	R8.5	0.16	199,964.00		
16													
17 Sunnyside Rd Kingdom Hall Jehovah Witness	23E06B01100			17100 SE Sunnyside Rd	Boring		OR	97009	RRFF-5	1.58	565,529.00		
18													•
19										,			
20													
21			-				İ		I				
22												·	
23													
24													
25		1								3.76	2,161,938.00	. 3	- 0

٠.

•

· annufation

CITY OF HAPPY VALLEY

To the City Council of the City of Happy Valley, Oregon

I (wa), the undersigned owner(s) of the property described below and/or elector(a) residing at the location below described nereby petition and give consent to, annexation of said property to the City of Happy Valley.

The consent for annexation is fo	r the following	described p	roperty:	970/5
167/5 56	3/1/11/1/YS	106, (11/11/11	WHS AX
Street Addréss of Property (If addr	rešš nas been a	issigned)		mare!
		رس در با سام در با در با در با در با در با	and a second	
Legal Description (Subdivision Nan	ne, Lot Numbel	(5)]		
Tax Map and Tax Lot Number	The state of the s	السلطانية و ويروبهم مسيرين مديرة ملك ميو بالقلف (عالا بالمحمد المديران) و		puncade clary-increments where turns details, perman
MAN 93 EN/O 1 L	x	ላ // // አ አ		
1111/2015/	1071111-120	2 <i>490,0</i>	1	ه د ده
Signature(s) of Legal Owner(s) a	ind/or Regist	ered Voter(s).	
Michael A. lash		M	10-1	17200
Signature Signature	Owner Initial	Voter initial	Date	
	,			•
Signature	Owner Initial	Vote/ Inilial	l Date	
			1	
Other Authorized Signature	Owner Initial	Voter Initial	Date	W-17-4
1/4/5 55 5,1011/11/1	h 150-	241	٠	
Street Address	Fighte Phone	2110 -W	rk Phone	ست سيموانيفاندوايان سه (د دادوست
CACKAMAS ORCHAN	ان سساهندگذری و گذشت، ملک ایران <u>پاکیان سند کا نواز می ما</u> دورد ایران			The second secon
Melling Address 7		ial descriptio <i>:</i> : be submitted		
City State Zip) 	Companier in East annual American State Community on a community or co		
			ì	

Michael Lesh 23E06B 00L



πī

CITY OF HAPPY VALLEY

16000 SE Misty Drive Happy Valley, OR 97086 Phone: 503-783-3800 Fax: 503-658-5174

PETITION TO ANNEX

or said property to the only of the	ppj tamej.	. <u> </u>		
The consent for annexation	n is for the fo	ollowing described	I property:	
8646 SE 155th A	venue			
Street Address of Property	if address has	been assigned)		
Legal Description (Subdivisi	on Name, Lot	number(s))		
12E25A00700 &	140	is .	-	
Tax Map and Tax Lot Numb			•	
			, , , , , , , , , , , , , , , , , , , ,	
SIGNATURE(S) OF LEGAL OWNE	R(S) AND/OR	REGISTERED VC	TER(S)	
FID SOME	4	· Alm	A. 17 700	·
Signature	Owner Ini	itial Voter Initial	Date Date	
dignature of the control of the cont	l As .	tuai votei iiittai	and the same	
Merriella HA Hary	ns THOM	_ Min_	Mug 17, 2010)
Signature	Owner Ini	itial Voter Initial	Date /	
			* :	
Other Authorized Signature	Owner Ini	tial Voter Initial	Date	
- u.o. ,	8			
Picco Co		<u> </u>		
064688135		ones Dhone	Mark Dhana	
Street Address	Н	ome Phone	Work Phone	
		A legal descrip	tion and a copy of the	
Mailing Address			of the property must	be
1/2 1/1/2 Here C	270 61	submitted with		
TAPPY UNIEYON T	1000			
City, State and Zip Code			,	
We, the owner(s) of the property described ab	ove and/or electo	r(s) residing on said pro	perty understand the annexation	
process can take more than a year. Therefore by ORS 222.173, and further agree that this c	e, we agree to wai	ive the one-year time lin	nitation on this consent establishe	þ
Indefinitely, or intil	ontract shall be er	nective		
Ald It MI	-			
Signature Date	Signat	ure	Date	
,				
The Population Research Center at Portland S				e of
Oregon on an annual basis. The State of Oregon on an annual basis. The State of Oregon balance with this offert by indicate				the
unds. Please help us with this effort by indica umber of people residing in these housing un			i the above indicated tax lots and	uie
Jumper of housing unit on characlets				
Number of housing unit on above lot: ypes of housing units: Sin	_ ngle family M	lulti-family Mobile h	ome or trailer	
lumber of people occupying these units:			- 10 to 100	



CITY OF HAPPY VALLEY

16000 SE Misty Drive Happy Valley, OR 97086 Phone: 503-783-3800 Fax: 503-658-5174

PETITION TO ANNEX

The consent for annexation	is for the follow	ving described	property:				
141087 SE Crosswater Way							
Street Address of Property (if address has been assigned)							
Legal Description (Subdivision Name, Lot number(s))							
Tax Map and Tax Lot Number		5400 3	226126365400				
SIGNATURE(S) OF LEGAL OWNER		CLOUGH GISTERED VOT	ntun rer(s)				
[•				
Signature	Owner Initial	Voter Initial	Date				
Signature	Owner Initial	Voter Initial	Date				
Other Authorized Signature	Owner Initial	Voter Initial	Date				
Street Address	Home	Phone	Work Phone				
A legal description and a copy of the assessor's map of the property must be submitted with this petition.							
City, State and Zip Code							
We, the owner(s) of the property described above process can take more than a year. Therefore, by ORS 222.173, and further agree that this con Indefinitely, or until	we agree to waive th	e one-year time limi	erty understand the annexation tation on this consent established -				
Signature Date	Signature		Date				
The Population Research Center at Portland State of Oregon on an annual basis. The State of Oregon unds. Please help us with this effort by indicatin number of people residing in these housing units	n then uses these es g below the number	timates to determine	e the City's Fair Share of state				
lumber of housing unit on above lot:Singly ypes of housing units:Singly lumber of people occupying these units:	e familyMulti-fa	amily Mobile hor	me or trailer				



CITY OF HAPPY VALLEY

16000 SE Misty Drive Happy Valley, OR 97086 Phone: 503-783-3800 Fax: 503-658-5174

PETITION TO ANNEX

			
The consent for annexation	is for the	following described	property:
146758	E Gn	asswater	Way
Street Address of Property (if	() ~		
Legal Description (Subdivision	n Name, Lo	ot number(s))	
1. Jates	.)	1— 11 ————	10000000
Tax Map and Tax Lot Number	px G	<u> </u>	0 9761970000
Tax Map and Tax cot Number	· · · · · · · · · · · · · · · · · · ·	1 - 1/1 (2 /	
SIGNATURE(S) OF LEGAL OWNER	nnet (s) andio	R REGISTERED VO	igh Un ier(s)
66			
Signature	Owner I	nitial Voter Initial	Date
·			
Signature	Owner h	nitial Voter Initial	Date
Other Authorized Signature	Owner I	nitial Voter Initial	Date
Street Address	,	Home Phone	Work Phone
		A legal descript	ion and a copy of the
Mailing Address		assessor's map	of the property must be
		submitted with t	his petition.
City, State and Zip Code			
We, the owner(s) of the property described above process can take more than a year. Therefore, by ORS 222.1/3, and further agree that this control of the property or until	we agree to w	raive the one-year time lim	
Indefinitely, or until			
Signature Date	Sign	ature `	Date
he Population Research Center at Portland Sta Dregon on an annual basis. The State of Orego unds. Please help us with this effort by indicatin umber of people residing in these housing units	n then uses th ng below the n	nese estimates to determin number of housing units on	e the City's Fair Share of state
lumber of housing unit on above lot: ypes of housing units: Lumber of people occupying these units:	le family	Multi-family Mobile ho	me or trailer



CITY OF HAPPY VALLEY

16000 SE Misty Drive Happy Valley, OR 97086 Phone: 503-783-3800 Fax: 503-658-5174

PETITION TO ANNEX

The consent for annexation is	s for the follo	wing described	property:				
14689 85	14/089 SE TSland 10 nods C+						
Street Address of Property (if a	edress has be	en assigned)					
Legal Description (Subdivision Name, Lot number(s))							
Lot 4 Tex lot 5700 22E12BB05700 Tax Map and Tax Lot Number							
Tax Map and Tax Cot Number							
SIGNATURE(S) OF LEGAL OWNER(S	LNNULTI	GISTERED VOT	Ughun Frisi				
Cloud to KE (O) OF ELEGAL OF MEN	, ratbrott te	OUTERED FOI					
Signature	Owner Initial	Voter Initial	Date				
		. •					
Signature	Owner Initial	Voter Initial	Date				
		<u> </u>					
Other Authorized Signature	Owner Initial	Voter Initial	Date				
Street Address	Street Address Home Phone Work Phone						
	Α	legal description	on and a copy of the				
Mailing Address							
	submitted with this petition.						
City, State and Zip Code	1						
We, the owner(s) of the property described above and/or elector(s) residing on said property understand the annexation process can take more than a year. Therefore, we agree to waive the one-year time limitation on this consent established by ORS 222.173, and further agree that this contract shall be effective							
Indefinitely, or until							
Signature Date Signature Date							
Ogniture Date							
The Population Research Center at Portland State University compiles population estimates which they report to the State of Oregon on an annual basis. The State of Oregon then uses these estimates to determine the City's Fair Share of state funds. Please help us with this effort by indicating below the number of housing units on the above indicated tax lots and the number of people residing in these housing units. THANK YOU!							
Number of housing unit on above lot:Single familyMulti-familyMobile home or trailer Number of people occupying these units:							



CITY OF HAPPY VALLEY

16000 SE Misty Drive Happy Valley, OR 97086 Phone: 503-783-3800 Fax: 503-658-5174

PETITION TO ANNEX

<u> </u>	*, *,				
The consent for annexation is for the following described property:					
14705	14705 SE Island Woods Ct				
Street Address of Property (if address has been assigned) WPLEGG POY 1 0 + # 5					
Legal Description (Subdivision	Legal Description (Subdivision Name, Lot number(s))				
Lot 5 Tax lot 5800 20E12BB05800 Tax Map and Tax Lot Number					
SIGNATURE(S) OF LEGAL OWNER(S) AND/OR REGISTERED VOTER(S)					
Signature	Owner Initial Voter Initial	Date			
Signature	Owner Initial Voter Initial	Date			
Other Authorized Signature	Owner Initial Voter Initial	Date			
Street Address	Home Phone	Work Phone			
Mailing Address	-	on and a copy of the of the property must be nis petition.			
City, State and Zip Code					
We, the owner(s) of the property described abo process can take more than a year. Therefore, by ORS 222.173, and further agree that this con Indefinitely, or until	we agree to waive the one-year time limit				
Signature Date	Signature	Date			
Signature Date	Signature	Date			
The Population Research Center at Portland State University compiles population estimates which they report to the State of Oregon on an annual basis. The State of Oregon then uses these estimates to determine the City's Fair Share of state funds. Please help us with this effort by indicating below the number of housing units on the above indicated tax lots and the number of people residing in these housing units. THANK YOU!					
Number of housing unit on above lot: Types of housing units: Single familyMulti-family Mobile home or trailer Number of people occupying these units:					



CITY OF HAPPY VALLEY

16000 SE Misty Drive Happy Valley, OR 97086 Phone: 503-783-3800 Fax: 503-658-5174

PETITION TO ANNEX

- y - .	•				
he following described p	property:				
14780 SE 142ND AVE. Street Address of Property (if address has been assigned)					
T25 R2E, SEC 12, TL 5900 Legal Description (Subdivision Name, Lot number(s)) PARCEL 1 OF THE WATERFORD PARK SUBDIVISION.					
B05900_					
Cheryl Gradient Cheryl Gradient Control Contro	えべとS ER(s)				
er Initial Voter Initial	Date				
er Initial Voter Initial	Date				
er Initial Voter Initial	Date				
12042 SE SUNNYSIDE RD # 475					
Home Phone	Work Phone				
Mailing Address HAPPY VALLEY, OR 97015 City, State and Zip Code A legal description and a copy of the assessor's map of the property must be submitted with this petition.					
<u> </u>					
	erty understand the annexation ation on this consent established				
•					
Signature	Date				
	s has been assigned) TL 5900 Lot number(s)) TERFORD PARK OFFICE O				



CITY OF HAPPY VALLEY

16000 SE Misty Drive Happy Valley, OR 97086 Phone: 503-783-3800 Fax: 503-658-5174

PETITION TO ANNEX

The consent for annexation is for the following described property:					
14757 St Telandliboods At					
Street Address of Property (if a	ddress ha:	<u>ڪار</u> s beer	assigned)		
Water ForD	POVE	10	# 6		
Legal Description (Subdivision I	Name, Lot	t numb	er(s))		
	+		- 100	JORDANIASO	
Lot 6	+1 	(e, t.	000 JUE	120006000	
Tax Map and Tax Lot Number		′	7		
1	nne	TIA	MClar	10/010	
SIGNATURE(S) OF LEGAL OWNER(S			ISTERED VOT	ERIS	
GIONATURE OF ELECAL CHARLAGE	ij Alibioi	· iceo	IOTERED VOTA		
			*		
Signature	Owner In	iitial	Voter Initial	Date	
			•	·	
Signature	Owner In	itial	Voter Initial	Date	
_					
Other Authorized Signature	Owner In	itial	Voter Initial	Date	
Other Authorized Signature	Ownerm	illai	voter mitial	Date	
				<u> </u>	
Olas I Addison		1	DI	IAZ-J. DL.	
Street Address) -	lome l		Work Phone	
		A le	gal descriptio	n and a copy of the	
Mailing Address			-	of the property must be	
		sub	mitted with th	is petition.	
City, State and Zip Code	l		······································		
Oldy, Glato and Elp Godo					
We, the owner(s) of the property described above	We, the owner(s) of the property described above and/or elector(s) residing on said property understand the annexation				
process can take more than a year. Therefore, we agree to waive the one-year time limitation on this consent established by ORS 222,173, and further agree that this contract shall be effective					
by ORS 222,173, and further agree that this contra			one-year time limita	uon on this consent established	
Indefinitely, or until			one-year time limita	uon on uns consent established	
Indefinitely, or until	ect shall be e	ffective	one-year time limita	uon on this consent established	
Indefinitely, or until		ffective	one-year time limita	Date	
Indefinitely, or until	ect shall be e	effective		Date	
Indefinitely, or until	Signa University co	effective dure ompiles	- population estimate	Date	
Indefinitely, or until - 7 - 1 Signature Date The Population Research Center at Portland State Oregon on an annual basis. The State of Oregon to funds. Please help us with this effort by indicating to	Signa University of the nuses the below the nu	ture ompiles ese esti	population estimate	Date	
Indefinitely, or until - 7 - 1 Signature Date The Population Research Center at Portland State Oregon on an annual basis. The State of Oregon to funds. Please help us with this effort by indicating to number of people residing in these housing units.	Signa University or then uses the below the nu	ture ompiles ese esti	population estimate nates to determine t housing units on th	Date	
Indefinitely, or until - 7 - 1 Signature Date The Population Research Center at Portland State Oregon on an annual basis. The State of Oregon to funds. Please help us with this effort by indicating to number of people residing in these housing units.	Signa University or then uses the below the nu	ture ompiles ese esti	population estimate nates to determine t housing units on th	Date	
Indefinitely, or until - 7 - 1 Signature Date The Population Research Center at Portland State Oregon on an annual basis. The State of Oregon to funds. Please help us with this effort by indicating to	Signa University or then uses the below the nu	ture ompiles ese esti	population estimate nates to determine t housing units on th	Date	



CITY OF HAPPY VALLEY

16000 SE Misty Drive Happy Valley, OR 97086 Phone: 503-783-3800 Fax: 503-658-5174

PETITION TO ANNEX

The consent for annexation	on is for the fo	ollow	ing described	property:
14769	3FOV	5	water	· War
Street Address of Property	if address has	beer	n assigned)	
Legal Description (Subdivisi	ion Name, Lot	numl	ber(s))	
Lot# 11 -	Tion 10	3)	# 6500	> 22E12Bb0650
Tax Map and Tax Lot Numb	oer .		1	
SIGNATURE(S) OF LEGAL OWNE	nnet	REG	MC(a)	ightin Er(s)
G)				
Signature	Owner Ini	itial	Voter Initial	Date
Signature	Owner Ini	tial	Voter Initial	Date
Other Authorized Signature	Owner Ini	tial	Voter Initial	Date
Street Address	Н	ome	Phone	Work Phone
Mailing Address		ass	_ ,	on and a copy of the of the property must be his petition.
City, State and Zip Code				
We, the owner(s) of the property described ab process can take more than a year. Therefore by ORS 222:173, and further agree that this c Indefinitely, or until	e, we agree to wai	ive the	one-year time limit	
1-7-10	<u> </u>			
Signaturé Date	Signat	ure	•	Date
The Population Research Center at Portland Someon on an annual basis. The State of Oregunds, Please help us with this effort by indicatumber of people residing in these housing un	on then uses the ting below the nur	se esti nber d	imates to determine	the City's Fair Share of state
lumber of housing unit on above lot: ypes of housing units: Sin lumber of people occupying these units:	ngle familyM	lulti-far	ṇily Mobile hon	ne or trailer



CITY OF HAPPY VALLEY

16000 SE Misty Drive Happy Valley, OR 97086 Phone: 503-783-3800 Fax: 503-658-5174

PETITION TO ANNEX

I (we), the undersigned owner(s) of the property described below and/or elector(s) residing at the location below described, hereby petition and give consent to, annexation of said property to the City of Happy Valley.

The consent for annexation is for the following described property:					
17100 SE	SIAN	124	SIDE fo	OAC	
Street Address of Property (if a	ddress ha	s beei	n assigned)		
1996-6	`_				
Legal Description (Subdivision I	vame, Lo	t numi	per(s))		
23E06B01100	23E06B01100 0061149				
Tax Map and Tax Lot Number					
CLK Congr.	100	> <03 /	20.10.1.3.	1	
SIGNATURE(S) OF LEGAL OWNER(S) AND/O	R REG	SISTERED VOTE	X/(U/)/)/ ER(S)	
Wally Centon				<u> -24-201 </u> Date	
Signature	Owner I	nitial	Voter Initial		
AMARILLE.				1/24/2011	
Signature	Owner I	nitial	Voter Initial	Date Date	
I Gwlle Groward				1-24-3011	
Other Authorized Signature	Owner I	nitial	Voter Initial	Date	
17100 SE SUNNYSIDE	o.				
Street Address	Home Phone			Work Phone	
17100 SE SUNAYSIDE P.O. BOX 2564		A le	gal descriptio	and a copy of the	
Mailing Address		ass	essor's map ∕o	f the property must be	
CLACKAMAS, OF 97015 submitted with this petition.					
City, State and Zip Code					
We, the owner(s) of the property described above and/or elector(s) residing on said property understand the annexation process can take more than a year. Therefore, we agree to waive the one-year time limitation on this consent established by ORS 222.173, and further agree that this contract shall be effective					
			/ 1		
Signature Date	Sign	ature		Date	
The Population Research Center at Portland State University compiles population estimates which they report to the State of Oregon on an annual basis. The State of Oregon then uses these estimates to determine the City's Fair Share of state funds. Please help us with this effort by indicating below the number of housing units on the above indicated tax lots and the number of people residing in these housing units. THANK YOU!					
Number of housing unit on above lot:Single familyMulti-familyMobile home or trailer Number of people occupying these units:					

C:\Documents and Settings\Chery\text{FWAMy Documents\New Website\Application Forms\Petition To Annex Application.doc

ORDINANCE NO. 413 CITY OF HAPPY VALLEY

AN ORDINANCE ANNEXING TERRITORY INTO THE CITY OF HAPPY VALLEY, OREGON AND THE NORTH CLACKAMAS PARKS AND RECREATION DISTRICT, WITHDRAWING SAID TERRITORY FROM THE CLACKAMAS COUNTY ENHANCED LAW ENFORCEMENT DISTRICT, AMENDING OFFICIAL MAP EXHIBIT 11 OF THE CITY OF HAPPY VALLEY L AND DEVELOPMENT ORDINANCE NO. 97, AND DECLARING AN EMERGENCY.

WHEREAS, pursuant to ORS 222.125 the City of Happy Valley received petitions signed by 100 percent of the owners of 100 percent of the properties with 100 percent of the assessed value of territory requesting annexation (ANN-01-11/LDC-01-11/CPA-01-11); and

WHEREAS, the proposed annexation territory consists of 11 tax lots totaling 3.76 acres of land adjacent to existing city boundaries; and

WHEREAS, the specific tax lots to be annexed include:

12E25A00700, 12E25A00800, 22E12BB05400, 22E12BB05500, 22E12BB05700, 22E12BB05800, 22E12BB05900, 22E12BB06000, 22E12BB06500, 23E06B 00490, 23E06B01100; and

WHEREAS, the City provided notice that the City Council would consider the annexation petitions, consistent with the applicable notice requirements of (1) applicable provisions of Metro Code Chapter 3.09, (2) Section 2(d) of the Urban Growth Management Agreement dated June 19, 2001, and (3) applicable state law requirements; and

WHEREAS, the City has adopted an expedited decision process for annexations consistent with Metro Code Chapter 3.09.045; and

WHEREAS, pursuant to Section 16.67.070 of the Happy Valley Municipal Code, the tax lots proposed for annexation will be re-designated and re-zoned from existing Clackamas County zones to the applicable city zoning designations per the City's Development Code; and

WHEREAS, the City Council considered the proposed annexation at its regularly scheduled City Council meeting on April 5, 2011; and

WHEREAS, the City Council finds that the proposed annexation is consistent with the City's Urban Growth Management Agreement and the approval of the voters and the consents of affected property owners; and

WHEREAS, the property described as Clackamas County Map Numbers 22E06B00490 is included within this annexation file to correct an administrative error associated with Ordinance Number 301.

WHEREAS, the City Council deems it in the public's interest to declare an emergency so that this ordinance takes effect as specified below, prior to the expiration of the 30-day period specified in the City Charter, because several of the subject properties are vacant lots that the property owner will be submitting building permits to the City for single-family home construction, subsequent to the processing of this annexation.

Now, therefore, based on the foregoing,

THE CITY OF HAPPY VALLEY ORDAINS AS FOLLOWS:

- Section 1. The City Council declares the territory described in Exhibit A, and depicted in Exhibit B is annexed to Happy Valley effective April 5, 2011.
- Section 2. The City of Happy Valley declares through the legislative process that the following city comprehensive plan designations and zoning districts shall apply to the tax lots proposed for annexation, as pursuant to Section 16.67.070 of the Happy Valley Municipal Code:

12E25A00700 - Low Density Residential (R-10) 12E25A00800 - Low Density Residential (R-10) 22E12BB05400 - Low Density Residential (R-8.5) 22E12BB05500 - Low Density Residential (R-8.5) 22E12BB05700 - Low Density Residential (R-8.5) 22E12BB05800 - Low Density Residential (R-8.5) 22E12BB05900 - Low Density Residential (R-8.5) 22E12BB06000 - Low Density Residential (R-8.5) 22E12BB06500 - Low Density Residential (R-8.5) 23E06B01100 - Institutional Public Use (IPU)

- Section 3. The City Council adopts the subject annexation application (ANN-01-11/LDC-01-11/CPA-01-11) and the associated Staff Report to the City Council dated April 5, 2011.
- Section 4. The territory described in Exhibit A, and depicted in Exhibit B is hereby annexed to the North Clackamas Parks and Recreation District and is withdrawn from the Clackamas County Enhanced Law Enforcement District effective April 5, 2011.
- As a condition for the annexation of each property in the territory described in Exhibit A and depicted in Exhibit B, the property owners, on behalf of themselves, their heirs, successors and assigns, waive their right(s) of remonstrance against the creation of any Local Improvement District created consistent with ORS Chapter 223 and/or Happy Valley Municipal Code Chapter 3.12 for a period of 10 years from the effective date of the annexation.

<u>Section 6.</u> The City Recorder is directed to:

- 1. File a copy of this ordinance and the statements of consent to annexation consistent with ORS 222.180 with the Secretary of State and Department of Revenue;
- 2. Mail a copy of this ordinance to Metro including the required fee consistent with Metro Code Chapter 3.09.030(e); and
- 3. Mail a copy of this ordinance to Clackamas County and any other necessary parties consistent with Metro Code Chapter 3.09.030(e).

Section 7. An emergency is declared to exist and as provided by Section 17 of the Happy Valley City Charter this ordinance takes effect on April 5, 2011.

COUNCIL APPROVAL AND UNANIMOUS ADOPTION AT ONE MEETING: [April 5, 2011]

Lori DeRemer Mayor

Adoption and date attested by:

Marylee Walden City Recorder

13910 S.W. Galbreath Dr., Suite 100 Sherwood, Oregon 97140

Phone: (503) 925-8799 Fax: (503) 925-8969



LANDSCAPE ARCHITECTURE SURVEYING

AKS Group of Companies: SHERWOOD, OREGON REDMOND, OREGON VANCOUVER, WASHINGTON www.aks-eng.com


EXHIBIT A

Legal Description Annexation Parcel

A tract of land located in the Northeast One-Quarter of Section 25, Township 1 South, Range 2 East, Willamette Meridian, Clackamas County, Oregon and being more particularly described as follows:

Beginning at the North One-Quarter Corner of Section 25, thence along the north line of said Section, also being the centerline of SE Clatsop Street, South 86°31'06" East 978.26 feet to a point; thence South 01°35'40" West 262.52 feet to the southeast corner of Document Number 2010-43570 and the True Point of Beginning; thence along the east line of Deed Book 611 Page 180 and Document Number 69-10827 and the City of Happy Valley City Limits South 01°35'40" West 100.00 feet to a point; thence leaving the City of Happy Valley City Limits and along the south line of said Document Number 69-10827 North 86°31'06" West 140.02 feet to a point on the easterly line of SE 155th Avenue (the northerly east line of Parcel 1 of Partition Plat Number 2004-075); thence along said easterly lines of SE 155th Avenue and the City of Happy Valley City Limits North 01°35'40" East 100.00 feet to the northwest corner of said Deed Book 611 Page 180; thence along the north line of said Deed and the City of Happy Valley City Limits South 86°31'06" East 140.02 feet to the True Point of Beginning.

The above described tract of land contains 13,994 square feet, more or less. The Basis of Bearings is Partition Plat Number 2004-075, Clackamas County Surveyor's office.



13910 S.W. Galbreath Dr., Suite 100 Sherwood, Oregon 97140

Phone: (503) 925-8799 Fax: (503) 925-8969



LANDSCAPE ARCHITECTURE SURVEYING

AKS Group of Companies: SHERWOOD, OREGON REDMOND, OREGON VANCOUVER, WASHINGTON www.aks-eng.com

EXHIBIT A

Legal Description Annexation Parcel

Lots 1, 2, 4, 5, 6, and 11 of the Plat of "Waterford Park" Plat Number 4219, Parcel 1 of Partition Plat Number 2002-103 and a tract of land located in the Northwest One-Quarter of Section 12, Township 2 South, Range 2 East, and in the Northeast One-Quarter of Section 11, Township 2 South, Range 2 East, Willamette Meridian, Clackamas County, Oregon and being more particularly described as follows:

Beginning at the northeast corner of Lot 1 of the Plat of "Waterford Park", thence along the east line of said Plat and the southerly extension thereof South 00°03'36" West 445.61 feet to the southerly rightof-way line of SE Wenzel Drive (variable width right-of-way); thence along said southerly right-ofway line North 89°58'07" West 285.34 feet to a point; thence along a curve to the left with a Radius of 150.00, Delta of 40°46'32", Length of 106.75 feet, and a Chord of South 69°38'40" West 104.51 feet to a point; thence along a curve to the right with a Radius of 250.00 feet, Delta 39°52'25", Length of 173.98 feet, and a Chord of South 69°11'36" West 170.49 feet to a point; thence South 89°07'49" West 60.82 feet to a point; thence along a curve to the left with a Radius of 14.50 feet, Delta of 90°04'28", Length of 22.80 feet, and a Chord of South 44°05'35" West 20.52 feet to a point on the easterly rightof-way line of SE 142nd Avenue (35.00 feet from centerline); thence along said easterly right-of-way line South 00°56'39" East 138.79 feet to a point; thence South 14°23'21" West 192.78 feet to a point; thence North 75°36'39" West 5.00 feet to a point on said easterly right-of-way line (30.00 feet from centerline); thence continuing along said easterly right-of-way line South 14°23'21" West 14.99 feet to a point on the City of Happy Valley City Limits; thence along said City Limits South 88°53'34" West 62.26 feet to point on the westerly right-of-way line of SE 142nd Avenue (30.00 feet from centerline); thence leaving said City Limits and along said westerly right-of-way line North 14°23'21" East 215.66 feet to a point; thence North 00°56'39" West 194.64 feet to a point on the westerly extension of northerly right-of-way line of SE Wenzel Drive; thence along said westerly extension and said northerly right-way-way line North 89°07'49" East 140.40 feet to a point; thence along a curve to the left with a Radius of 200.00 feet, Delta of 39°51'56", Length of 139.16 feet, and a Chord of North 69°11'51" East 136.37 feet to a point; thence along a curve to the right with a Radius of 200.00 feet, Delta of 40°44'37", Length of 142.22 feet, and a Chord of North 69°38'11" East 139.24 feet to a point; thence South 89°59'30" East 239.48 feet to a point; thence along a curve to the left with a Radius of 14.00 feet, Delta of 89°56'54", Length of 21.98 feet, and a Chord of North 45°02'03" East 19.79 feet to a point on the westerly right-of-way line of SE Crosswater Way (32.00 foot wide right-of-way); thence along said westerly right-of-way line North 00°03'36" East 52.41 feet to the southeast corner of Lot 11 of said Plat; thence along the south line of said Lot 11 North 89°59'35" West 110.00 feet to the southwest corner of said Lot 11; thence along the west line of said Lot 11 North 00°00'25" East 62.00 feet to the northwest corner of Said Lot 11; thence along the north line of said Lot 11 South 89°59'35" East 110.06 feet to a point on the westerly right-of-way line of SE Crosswater Way (32.00 foot wide right-of-way); thence along said westerly right-of-way line North 00°03'36" East 56.71 feet to a point; thence along a curve to the left with a Radius of 11.00 feet, Delta of 28°45'28", Length of 5.52 feet, and a Chord of North 14°19'18" West 5.46 feet to the southeast corner of Parcel 1 of Partition Plat

Number 2002-103; thence along the south line of said Parcel 1 North 89°59'40" West 218.76 feet to the easterly northeast corner of Lot 6 of the Plat of "Waterford Park"; thence along the east line of said Lot 6 South 00°00'25" West 91.01 feet to the southeast corner of said Lot 6; thence along the south line of said Lot 6 North 89°55'10" West 77.83 feet to the southwest corner of said Lot 6; thence along the west line of said Lot 6 and the west line of Lots 5 and 4 of said Plat North 00°04'50" East 294.54 feet to the northwest corner of said Lot 4; thence along the north line of said Lot 4 North 89°44'46" East 83.77 feet to the northeast corner of said Lot 4; thence along the east line of said Lot 4 South 00°15'14" East 90.00 feet to the southwest corner of Lot 3 of said Plat; thence along the south line of said Lot 3 North 89°44'46" East 82.00 feet to the southwest corner of Lot 2 of said Plat; thence along the west line of said Lot 2 North 00°15'14" West 90.00 feet to the northwest corner of said Lot 2; thence along the north line of said Lot 2 and the north line of Lot 1 of said Plat North 89°44'46" East 163.99 feet to the Point of Beginning.

The above described tract of land contains 3.19 acres, more or less. The Basis of Bearings is per the Plat of "Waterford Park" Plat Number 4219, Clackamas County Survey Records.

PROFESSIONAL LAND SUPVINOR LAN

13910 S.W. Galbreath Dr., Suite 100 Sherwood, Oregon 97140

Phone: (503) 925-8799 Fax: (503) 925-8969



LANDSCAPE ARCHITECTURE SURVEYING

AKS Group of Companies: SHERWOOD, OREGON REDMOND, OREGON VANCOUVER, WASHINGTON www.aks-eng.com

EXHIBIT A

Legal Description Annexation Parcel

A tract of land located in the Northwest One-Quarter of Section 6, Township 2 South, Range 3 East, Willamette Meridian, Clackamas County, Oregon and being more particularly described as follows:

Beginning at the Northwest Corner of Section 6 thence South 00°00'00" East 931.37 feet to a point; thence North 90°00'00" East 919.34 feet to the northwest corner of Document Number 96-028388 and the True Point of Beginning; thence along the north line of said Document South 89°26'07" East 16.00 feet to the northeast corner of said Document; thence along the east line of said Document and the City of Happy Valley City Limits South 01°37'53" West 577.57 feet to a point on the northerly right-of-way line of SE Sunnyside Road (variable width); thence along said northerly right-of-way line North 88°51'48" West 16.00 feet to a point; thence along the west line of said Document and the City of Happy Valley City Limits North 01°37'53" East 577.41 feet to the True Point of Beginning.

The above described tract of land contains 9,237 square feet, more or less. The Basis of Bearings is Clackamas County Survey Number 2009-170.

PROFESSIONAL LAND SURVEYOR

OPEGON

JAN 8, 2007

MICH MARITIE

13910 S.W. Galbreath Dr., Suite 100 Sherwood, Oregon 97140

Phone: (503) 925-8799 Fax: (503) 925-8969



LANDSCAPE ARCHITECTURE SURVEYING

AKS Group of Companies: SHERWOOD, OREGON REDMOND, OREGON VANCOUVER, WASHINGTON www.aks-eng.com

EXHIBIT A

Legal Description Annexation Parcel

Parcel 1 of Partition Plat Number 1996-62, located in the Northwest One-Quarter of Section 6, Township 2 South, Range 3 East, Willamette Meridian, Clackamas County, Oregon and being more particularly described as follows:

Beginning at the northwest corner of Parcel 1 of Partition Plat Number 1996-62, being on the southerly right-of-way line of SE Sunnyside Road (55.94 feet from centerline) and the southerly line of City of Happy Valley City Limits, thence along said southerly right-of-way line South 76°22'02" East 305.00 feet to the northeast corner of said Parcel; thence along the east line of said Parcel and the City of Happy Valley City Limits South 00°46'43" West 174.41 feet to the southeast corner of said Parcel; thence along the southerly line of said Parcel and the City of Happy Valley City Limits South 89°40'17" West 333.30 feet to the southwest corner of said Parcel 1; thence along the southerly westerly line of said Parcel 1 and the easterly line of City of Happy Valley City Limits North 03°57'25" East 161.67 feet to an angle point in said west line; thence continuing along said west line and said east line of City of Happy Valley City Limits North 17°55'02" East 91.34 feet to the Point of Beginning.

The above described tract of land contains 1.58 acres, more or less. The Basis of Bearings is Clackamas County Survey Number 2009-170.


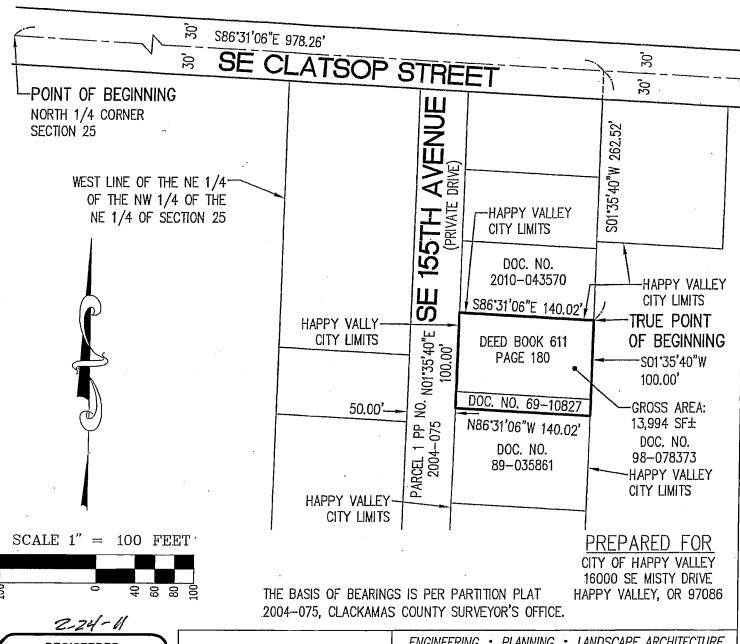


EXHIBIT B

A TRACT OF LAND LOCATED IN THE NORTHEAST 1/4 OF SECTION 25, TOWNSHIP 1 SOUTH, RANGE 2 EAST, WILLAMETTE MERIDIAN, CLACKAMAS COUNTY, OREGON



REGISTERED PROFESSIONAL AND SURVEYOR

OREGON JANUARY 9, 2007 NICK WHITE 70652LS

RENEWS: 6/30/12

JOB NAME: COHV ANNEX

JOB NUMBER: 2582

DRAWN BY: MSK

CHECKED BY: NSW

DWG NO.: 2582ANNEX

ENGINEERING • PLANNING • LANDSCAPE ARCHITECTURE FORESTRY • SURVEYING



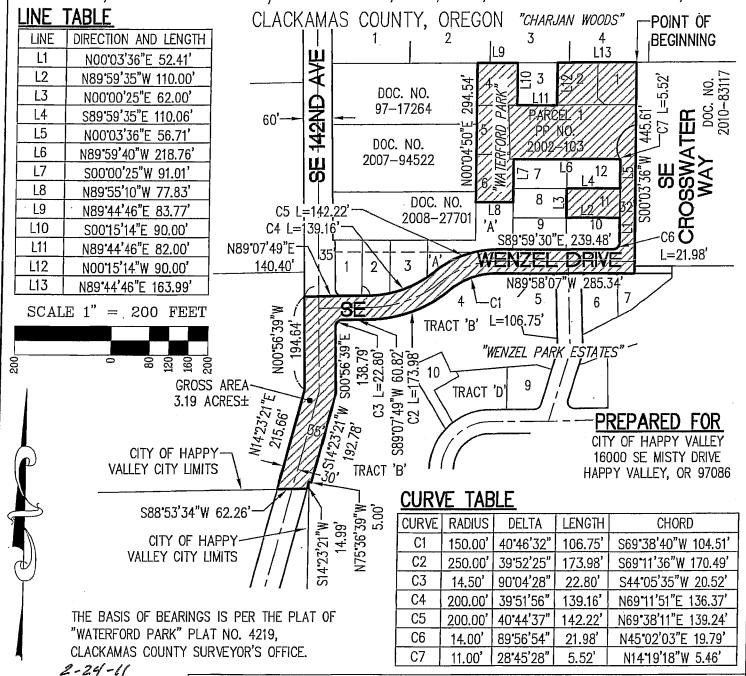
LICENSED IN OR & WA

13910 SW GALBREATH DRIVE, SUITE 100 SHERWOOD, OR 97140 PHONE: (503) 925-8799 FAX: (503) 925-8969

OFFICES LOCATED IN REDMOND, OR & VANCOUVER, WA

EXHIBIT B

LOTS 1, 2, 4, 5, 6, AND 11 OF "WATERFORD PARK", PARCEL 1 OF PARTITION PLAT NO. 2002—103, AND A TRACT OF LAND LOCATED IN THE NW 1/4 OF SEC. 12, T2S, R2E, AND IN THE NE 1/4 OF SEC. 11, T2S, R2E, WILLAMETTE MERIDIAN,



REGISTERED PROFESSIONAL LAND SURVEYOR

> OREGON JANUARY 9, 2007 NICK WHITE 70652LS

RENEWS: 6/30/12

JOB NAME: COHV ANNEX

JOB NUMBER: 2582

DRAWN BY: MSK

CHECKED BY: NSW

DWG NO.: 2582ANNEX

ENGINEERING • PLANNING • LANDSCAPE ARCHITECTURE FORESTRY • SURVEYING



LICENSED IN OR & WA

13910 SW GALBREATH DRIVE, SUITE 100 SHERWOOD, OR 97140 PHONE: (503) 925–8799 FAX: (503) 925–8969

OFFICES LOCATED IN REDMOND, OR & VANCOUVER, WA

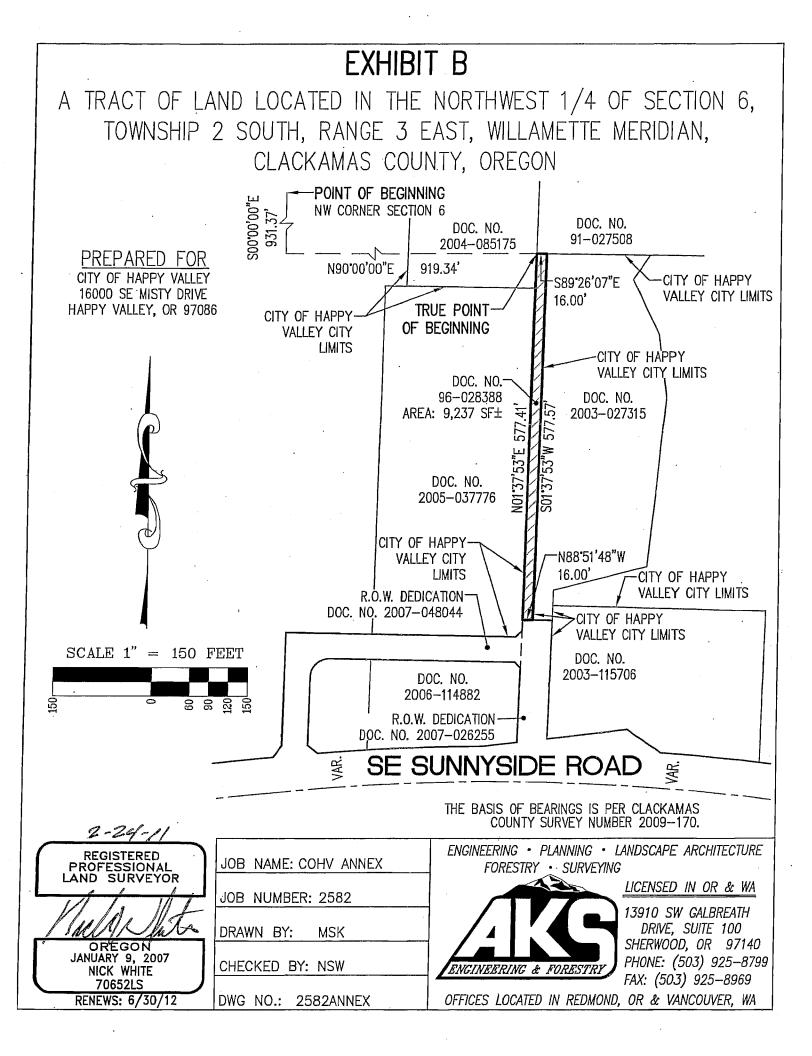
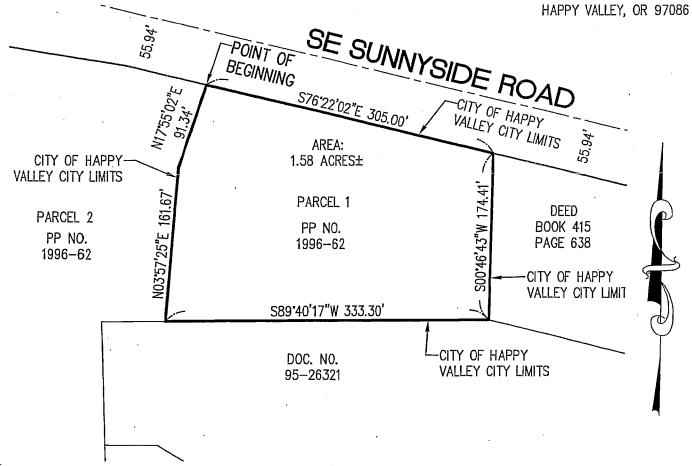


EXHIBIT B

PARCEL 1 OF PP NO. 1996-62, LOCATED IN THE NORTHWEST 1/4 OF SECTION 6, TOWNSHIP 2 SOUTH, RANGE 3 EAST, WILLAMETTE MERIDIAN, CLACKAMAS COUNTY, OREGON

PREPARED FOR

CITY OF HAPPY VALLEY 16000 SE MISTY DRIVE



SCALE 1" = 100 FEET 5 8 8

THE BASIS OF BEARINGS IS PER CLACKAMAS COUNTY SURVEY NUMBER 2009-170.

REGISTERED. PROFESSIONAL LAND SURVEYOR

2.24-11

OREGON JANUARY 9, 2007 NICK WHITE

70652LS RENEWS: 6/30/12 JOB NAME: COHV ANNEX

JOB NUMBER: 2582

DRAWN BY: MSK

CHECKED BY: NSW

DWG NO.: 2582ANNEX

ENGINEERING • PLANNING • LANDSCAPE ARCHITECTURE FÖRESTRY • SURVEYING



LICENSED IN OR & WA

13910 SW GALBREATH DRIVE, SUITE 100 SHERWOOD, OR 97140 PHONE: (503) 925-8799

FAX: (503) 925-8969

OFFICES LOCATED IN REDMOND, OR & VANCOUVER, WA

ALLEY DRIVE ON 97086





Attn: Plan Amendment Specialist
Dept. of Land Conservation &
Development
635 Capitol Street NE, Suite 150
Salem, OR 97301-2540

Attn: Angela Houck