

#### **Department of Land Conservation and Development**

635 Capitol Street, Suite 150 Salem, OR 97301-2540 (503) 373-0050 Fax (503) 378-5518 www.lcd.state.or.us

#### NOTICE OF ADOPTED AMENDMENT

July 29, 2008

TO: Subscribers to Notice of Adopted Plan

or Land Use Regulation Amendments

FROM: Mara Ulloa, Plan Amendment Program Specialist

SUBJECT: City of Dallas Plan Amendment

DLCD File Number 004-07

The Department of Land Conservation and Development (DLCD) received the attached notice of adoption. A copy of the adopted plan amendment is available for review at the DLCD office in Salem and the local government office.

Appeal Procedures\*

#### **DLCD ACKNOWLEDGMENT or DEADLINE TO APPEAL: August 15, 2008**

This amendment was submitted to DLCD for review 45 days prior to adoption. Pursuant to ORS 197.830 (2)(b) only persons who participated in the local government proceedings leading to adoption of the amendment are eligible to appeal this decision to the Land Use Board of Appeals (LUBA).

If you wish to appeal, you must file a notice of intent to appeal with the Land Use Board of Appeals (LUBA) no later than 21 days from the date the decision was mailed to you by the local government. If you have questions, check with the local government to determine the appeal deadline. Copies of the notice of intent to appeal must be served upon the local government and others who received written notice of the final decision from the local government. The notice of intent to appeal must be served and filed in the form and manner prescribed by LUBA, (OAR Chapter 661, Division 10). Please call LUBA at 503-373-1265, if you have questions about appeal procedures.

\*NOTE: THE APPEAL DEADLINE IS BASED UPON THE DATE THE DECISION WAS MAILED BY LOCAL GOVERNMENT. A DECISION MAY HAVE BEEN MAILED TO YOU ON A DIFFERENT DATE THAN IT WAS MAILED TO DLCD. AS A RESULT YOUR APPEAL DEADLINE MAY BE EARLIER THAN THE ABOVE DATE SPECIFIED.

Cc: Gloria Gardiner, DLCD Urban Planning Specialist Steve Oulman, DLCD Regional Representative Jason Locke, City of Dallas



## £ 2

# **DLCD** THIS FORM MUST BE MAILED TO DLCD WITHIN 5 WORKING DAYS AFTER THE FINAL DECISION PER ODS 107 610 CAR CHAPTER 660 DIVISION 18

PER ORS 197.610, OAR CHAPTER 660 - DIVISION 18

	In person electronic mailed
D A	DEPT OF
E	JUL 28 2008
3	LAND CONSERVATION AND DEVELOPMENT
A	AND DEVELOPMENT
	For DLCD Use Only

Jurisdiction: Dallas	Local file number:	ZC 2-07
Date of Adoption: 7/16/2007	Date Mailed: 7/24	/2008
Was a Notice of Proposed Amendment (Form 1) n		
Comprehensive Plan Text Amendment		e Plan Map Amendment
☐ Land Use Regulation Amendment		mendment
New Land Use Regulation	Other:	
Summarize the adopted amendment. Do not use	technical terms. Do n	ot write "See Attached".
The Comprehensive Plan Map designation changed frozoning designation is changed from Residential High I	om Multi-Family to Cent Density to Central Busine	ral Business District, and the ess District.
Zonnig doorgination to changed from recorder triga.		
Decate Adaption differ from proposal? No po	volgination is necessa	rv.
Does the Adoption differ from proposal? No, no e	explaination is necessa	
Plan Map Changed from: MF	to: CBD	
Zone Map Changed from: RHD	to: CBD	
Location: TL7.5.33BC 11400,12000,12100,11900		Acres Involved: 0
Specify Density: Previous: NA	New: NA	
Applicable statewide planning goals:		
1 2 3 4 5 6 7 8 9 10	$\begin{array}{c ccccccccccccccccccccccccccccccccccc$	16 17 18 19
Was an Exception Adopted? ☐ YES ☒ NO		
Did DLCD receive a Notice of Proposed Amendm	nent	
45-days prior to first evidentiary hearing?		⊠ Yes □ No
If no, do the statewide planning goals apply?		☐ Yes ☐ No
If no, did Emergency Circumstances require imm	ediate adoption?	☐ Yes ☐ No
ALAN to And and I conso		

Please list all affected State or Federal Ag	gencies, Local Governments or Special Districts:
CITY OF DALLAS	
	and the same of th
Local Contact: Jason Locke	Phone: (503) 831-3565 Extension:
Address: 187 SE Court Street	Fax Number: 503-623-2339

Zip: 97338-

DLCD file No.

City: Dallas

#### **ADOPTION SUBMITTAL REQUIREMENTS**

E-mail Address: jason.locke@ci.dallas.or.us

This form <u>must be mailed</u> to DLCD <u>within 5 working days after the final decision</u> per ORS 197.610, OAR Chapter 660 - Division 18.

1. Send this Form and TWO Complete Copies (documents and maps) of the Adopted Amendment to:

# ATTENTION: PLAN AMENDMENT SPECIALIST DEPARTMENT OF LAND CONSERVATION AND DEVELOPMENT 635 CAPITOL STREET NE, SUITE 150 SALEM, OREGON 97301-2540

- 2. Electronic Submittals: At least **one** hard copy must be sent by mail or in person, but you may also submit an electronic copy, by either email or FTP. You may connect to this address to FTP proposals and adoptions: **webserver.lcd.state.or.us**. To obtain our Username and password for FTP, call Mara Ulloa at 503-373-0050 extension 238, or by emailing **mara.ulloa@state.or.us**.
- 3. <u>Please Note</u>: Adopted materials must be sent to DLCD not later than **FIVE** (5) working days following the date of the final decision on the amendment.
- 4. Submittal of this Notice of Adoption must include the text of the amendment plus adopted findings and supplementary information.
- The deadline to appeal will not be extended if you submit this notice of adoption within five working days of the final decision. Appeals to LUBA may be filed within TWENTY-ONE (21) days of the date, the Notice of Adoption is sent to DLCD.
- 6. In addition to sending the Notice of Adoption to DLCD, you must notify persons who participated in the local hearing and requested notice of the final decision.
- 7. Need More Copies? You can now access these forms online at http://www.lcd.state.or.us/. Please print on 8-1/2x11 green paper only. You may also call the DLCD Office at (503) 373-0050; or Fax your request to: (503) 378-5518; or Email your request to mara.ulloa@state.or.us ATTENTION: PLAN AMENDMENT SPECIALIST.

#### ORDINANCE NO. 1676

An Ordinance changing the Comprehensive Plan designation of real property owned by the City of Dallas from Multi-Family to Central Business District and changing the zoning designation of said real property from Residential High Density to Central Business District.

WHEREAS, the City of Dallas submitted a Comprehensive Plan Map amendment application to change the Comprehensive Plan designation of real property owned by the City of Dallas which is described on Exhibit 1 hereto, from Multi-Family to Central Business District and a zone change application to change the zoning designation of said Exhibit 1 real property from Residential High Density to Central Business District; and

WHEREAS, after due notice, the Planning Commission held a public hearing on the applications and at the conclusion thereof recommended to the City Council that the applications be granted; and

WHEREAS, after due notice, the City Council held a public hearing on the applications and at the conclusion thereof found there was substantial evidence that the applications met the requirements of the Dallas Development Code and were in compliance with the Comprehensive Plan and that the applications should be granted; NOW, THEREFORE,

#### THE CITY OF DALLAS DOES ORDAIN AS FOLLOWS:

- Section 1. The Comprehensive Plan Map designation of the Exhibit 1 real property is hereby changed from Multi-Family to Central Business District.
- Section 2. The zoning designation of the Exhibit 1 real property is hereby changed from Residential High Density to Central Business District.

Section 3. The Findings and Conclusions set forth in the staff report on this matter, and File No. CPC 1-07 and File No. ZC 2-07, first submitted into the record herein in a public hearing before the Planning Commission on May 8, 2007, are hereby adopted and approved as the Findings and Conclusions in support of this Comprehensive Plan Map amendment and zone change.

Read for the first time: July 2, 2007 Read for the second time: July 16, 2007 Passed by the City Council: July 16, 2007

Approved by the Mayor: July 26, 2007

James B. Fairchild, Mayor

PTEST:

Roger Jordan, City Manager


#### EXHIBIT 1

#### Zone Change RHD to CBD

Beginning at the Southwest corner of Lot 5 of Block 1 of the Love-Lady's Addition Part of the Original Town of Dallas as recorded in Polk County Oregon; thence East 50.00 Feet along South line of Said Lot 5, thence North100.00 feet, thence East 14.00 feet, thence North 119.00 feet, thence East 119.00 feet more or less to the Center line of SE Shelton Street, thence South alone said Centerline 259.00 more or less to the Center line of SE Washington Street, thence West along said Center line 183.00 feet, thence North 40.00 Feet to point of beginning.

#### Comp. Plan Change Multi Family to CBD

Beginning at the Southwest corner of Lot 5 of Block 1 of the Love-Lady's Addition Part of the Original Town of Dallas as recorded in Polk County Oregon; thence West 40.00 Feet along North line of SE Washington Street, thence North125.00 feet, thence East 40.00 feet, thence South 25.00 feet, thence East 64.00 feet, thence North 119.00 feet, thence East 86.00 feet more or less to the West line of SE Shelton Street, thence South alone said West line 219.00 more or less to the North line of SE Washington Street, thence West along said North line 150.00 feet to point of beginning.



#### CITY OF DALLAS PLANNING COMMISSION

## APPLICATION COMPLETE: APRIL 20, 2007

## STAFF REPORT DATE: MAY 1, 2007

File No.	COMP. PLAN CHG 1-07
	ZONE CHG 2-07
	(7.5)
HEARING DATE	MAY 8, 2007
	7:30 P.M. CITY HALL
	COUNCIL CHAMBERS
	187 SE COURT STREET
	DALLAS, OREGON 97338
OWNERS	CITY OF DALLAS
OWNERS	AND
REQUEST	COMPREHENSIVE PLAN MAP 1 CHANGE
	ZONE CHANGE
LOCATION	TAX LOT 7.5.33 BC 11400, 12000, 12100
	AND A PORTION OF 11900
*	
RECOMMENDATION	APPROVAL TO COUNCIL

# CITY OF DALLAS PLANNING COMMISSION COMMUNITY DEVELOPMENT TEAM STAFF REPORT



HEARING DATE:	MAY 8, 2007
APPLICATION TYPE:	ZONE CHANGE
	COMPREHENSIVE PLAN MAP 1 CHANGE
OWNERS:	CITY OF DALLAS
LOCATION:	TAX LOT 7.5.33 BC 11400, 12000, 12100 AND A PORTION OF 11900
COMPREHENSIVE	MULTI FAMILY
PLAN MAP	CENTRAL BUSINESS DISTRICT
NO. 1 LAND USE	
<b>DESIGNATION:</b>	

**PROJECT DESCRIPTION:** This is a request for Tax Lot 7.5.33 BC 11400, 12000, 12100 and a portion of 11900 to change the Comprehensive Plan Map #1 designation from Multi Family to Central Business District and the zoning designation on Tax Lot 7.5.33 BC 11400, 12000, 12100 and a portion of 11900 from RHD-Residential High Density to CBD –Central Business District.

Location	Comp. Plan	Proposed	Zoning	Proposed
T.L. 7.5.33 BC 11400	Multi Family	CBD	CBD / RHD	CBD
T.L. 7.5.33 BC 12000	Multi Family	CBD	RHD	CBD
T.L. 7.5.33 BC 12100	Multi Family	CBD	RHD	CBD
T.L. 7.5.33 BC 11900	CBD	CBD	RHD	CBD

#### **CRITERIA:**

SE Washington Street and SE Shelton Street are improved streets with curbs and sidewalks.

FINDINGS: The street system is adequate to serve the subject property for the proposed use.

Water. Existing is a 6" CI line in SE Shelton Street.

**FINDINGS:** The water system is adequate to serve the subject property.

Storm. Existing is a 15" concrete storm line in SE Washington Street and a 12" concrete storm line SE Shelton Street that serves the subject property.

**FINDINGS:** The storm system is adequate to serve the subject property.

Sanitary. Existing is a 10" sanitary line SE Washington Street that serves the subject property.

**FINDINGS:** The sanitary system is adequate to serve the subject property.

Public Notice:

The City has provided public notice identifying the owner/applicant, describing the project, location, and the scheduled date of the public hearing. The notice has been mailed to all property owners within 100 feet of the subject property.

#### Standards for Review: Dallas Development Code.

Article I Procedures:

1.3.40 Complete Application Required

Complies. A complete application has been filed.

1.3.60-1.3.140 Public Hearings

Complies. Proper notice was issued.

Article II Zoning Districts and Use Categories:

Chapter 2.4 Commercial Zoning Districts

Chapter 2.3 Multi Family Residential Zoning Districts

Chapter 2.7 Land Use Categories

Article III Specific Land Use Review Procedures:

Chapter 3.2 Development Review

Complies. The applicant has submitted a proper site plan for review.

Chapter 3.7 Comprehensive Plan and Zoning Map Amendments

Chapter 3.7.40 Review Criteria.

Complies the zone change implements the Comprehensive Plan.

Complies.

- 1) The zone change as proposed is in conformance with the Comprehensive Plan Map 1 with the comprehensive plan proposed changes.
- 2) Adequate public facilities are available to meet the demand for services that may result from potential development allowed on the rezoned site.
- 3) All public facilities projects identified in Chapter VII of the Dallas Comprehensive Plan which serve the area where the zone change is proposed are constructed to serve the site.
- 4) Sanitary sewer, water and storm drainage collection and distribution systems are adequate to handle the loads required by the rezoning.
- 5) Streets serving the proposed site are adequate to accommodate increased vehicular, bicycle and pedestrian traffic safely and efficiently.
- 6) Complies with applicable Statewide Planning Goals.
- 7) Complies with all applicable Goals and Policies of the Dallas Comprehensive Plan (Volume I).

Chapter 3.7.50 Decision Options.

- (1) Quasi-Judicial/Legislative Amendments. In the case of a quasi-judicial or legislative zone change (whether or not a Comprehensive Plan amendment is proposed), the review body may:
  - (a) approve the zone change;
  - (b) approve the zone change with conditions;
  - (c) reduce the area of the zone change (provided that adequate public notice has been provided); or
  - (d) deny the zone change.

Article IV Development Standards:

Chapter 4.1 General Development Standards

Complies. The lots conform to the minimum standards.

Conclusions: The staff has concluded the following regarding this Zone Change request:

- 1) A proper application has been made and hearing notice given.
- 2) The application is in conformance with the standards listed above.

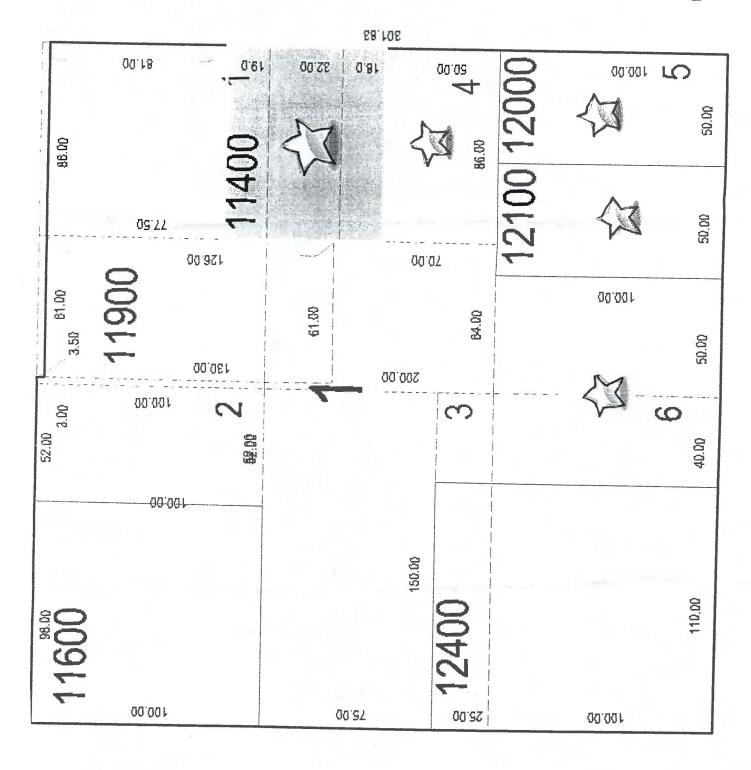
#### **Summary and Conditions:**

If it appears to the Planning Commission that the criteria for approval have been met, then this Comprehensive Plan Map 1 and Zone change request could be recommended to the City Council for approval.

COMMUNITY DEVELOPMENT TEAM

## RMD Residential Medium Density Passed by City Council Nov.16-1987 Approved by the Mayor Nov.16-1987 Commercial Neighborhood 4- 1187 SW Oakdale RS to CR 1-87 1- 1590 E. Ellendale RS to CG 1-85 3- 1962 SE Godsey RS to IP 12-86 6-696 E.Ellendale RS to CR 12-87 Read for second time Nov. 16-1987 CBD Central Business District RS Residential Single Family RHD Residential High Density 2- 135 SE Fir Villa RS to CG 1-86 revised 4-7-2003 POS Park and Open Space City of Dallas RA Residential Agriculture Commercial General Read for first time Nov.2-1987 Industrial Heavy Industrial Light CITY OF DALLAS Conditional Zoning **BOUNDARY LINE** CN Ξ

SHET COURT 11900 ( Isa)

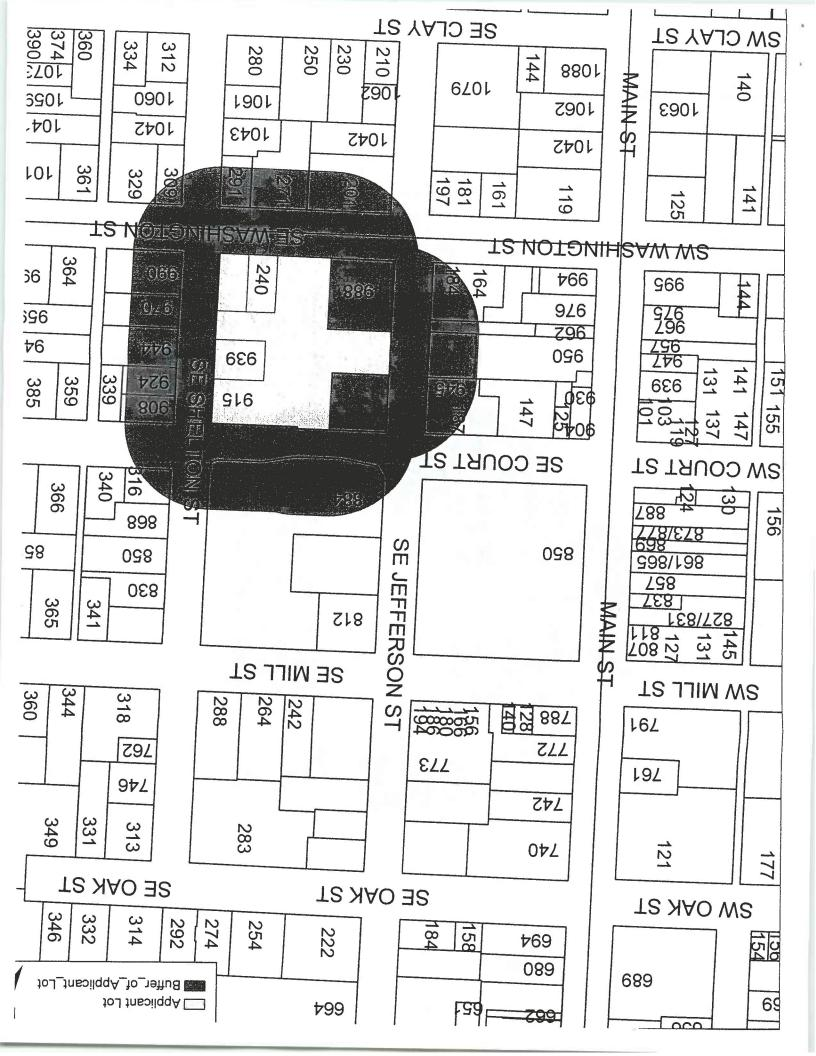


**HEFFERSON** 

35 °

# 00'07 100.00 Éwn 130.00 200,00





	PRIMARY_SI 884 JEFFERSON ST SE DALLAS	316 COURT ST SE DALLAS		240 MASHINGTON ST SEIDALLAS (M)	908 SHELTON ST SE DALLAS	924 SHELTON ST SE DALLAS	939 SHELTON ST SE DALLAS		944 SHELTON ST SE DALLAS		988 JEFFERSON ST SE DALLAS	970 SHELTON ST SE DALLAS	164 WASHINGTON ST SE DALLAS (M)	274 WASHINGTON STOREDS	266 WASHING ON STOLENS	201 WASHINGTON ST SE DALLAS	224 WASHINGTON ST SE DALLAS (M)	201 WASHINGTON ST SE DAIL AS	309 WASHINGTON ST SE DALLAS	99301-8722 329 WASHINGTON ST SE DALLAS (M)	
	M STATE ZIP				97.330 P 97.756			OR 97338		OR 97338									OR 97338	WA 99301-8	
	M_CITY M_S				DALLAS	DALLAS OR						INDEPENDENCE O					Š	H	DALLAS		
	M_ADDRESS	316 COURT ST SE	P O BOX 67	850 MAIN ST	P O BOX 67	7866 EAGLE UK NW	924 SMELTON ST SE	0 0 BOX 67	944 SHELTON ST SE	P O BOX 67	425 RIGGS ST NW	1070 MONMOUTH ST	7625 BROKEN TOP AVE NE	P O BOX 67	P O BOX 67	2983 D ST NE	P O BOX 483	15860 AIRLIE RD	387 COURT ST SW	60 HAWORTH RD	
													-	_					INIS & SHERRI DEY, TRS		
	AGENT												ON VALUE VOICE	YAN ANDY & MAT, AG					TALLON MICHAEL DENNIS &		
		TAXLOI OWNER	BC 8100 SNYDER LOUISE M	BC11200-CITY-OF-DALLAS	BC11600 POLK COUNTY PICK	BC(1900 CILVID CEDAL DINE R TRUST	BC12500 APLING GENALDING IN TO SEE TAMMID	BC12/00 SCI MCCCCCCCCCCCCCCCCCCCCCCCCCCCCCCCCCC	BC11100 CITY OF DALLAS	BC12800 JOHNSON DOUGLAS R & GEORGETTA	BC11000 OFF OF DALLAS	BC12400 SOLHEIM RICHARD E & SHARON E		BEATRICE M	BC12100 -CHTY-OF-DALLAS	BC12000 -CITY OF DALLAS	IBC13000 CHILCOTE KEITH C & SARAH W	700 REITH, INC	KUTZER KEITH & RHONDA K TALLON MICHAEL & SHERRI, LIVING TR ET AL		
		TAXL	BC 81(	BC112	BC116	BC118	BC12	90.14	200	27.70	#C11	BC12	BC12	BC10	<b>IBC12</b>	<b>IBC12</b>	<b>IBC13</b>	ICB 8700	ICB 8501	ICB 8200	200 0 100



PRESORTED
FIRST CLASS

00 1A \$ 00.619 0004634961 JUL 25 2008 MAILED FROM ZIP CODE 97338

DEPT OF LAND CONSERVATION & DEVELOPMENT ATTN: PLAN AMENDMENT SPECIALIST 635 CAPITOL STREET NE, SUITE 150 SALEM OR 97301-2540