9.1 Butte Valley Region

LIMITED INFORMATION IS AVAILABLE AT THIS TIME

Fire history, water sources, maps, evacuation sites and transportation information are the only data provided in this first version of the CWPP.

Table of Contents

Boundaries	P.1-1
Key Stakeholders	P.1-1
Landscape/Land Use	P.1-1
Topography, slope, aspect, elevation	P.1-1
Meteorology	P.1-1
Hydrology	P.1-1
Ecosystem types	P.1-1
Threatened and endangered habitat types	P.1-2
Infrastructure	P.1-2
Emergency Services	P.1-2
Community legal structure, jurisdictional boundaries	P.1-2
Hazardous fuels	P.1-2
Fire History	P.1-3
Evacuation Plan	P.1-6
Community information	P.1-6
Community risk assessment	P.1-6
Overall community priority	P.1-6
Community hazard reduction priorities	P.1-6
Action plan	P.1-6
Cal Fire Ignition Management Plan	P.1-7
Maps	P.1-6
Safety Zones	P.1-11
Evacuation Sites	P.1-12
Transportation	P.1-16

BOUNDARIES

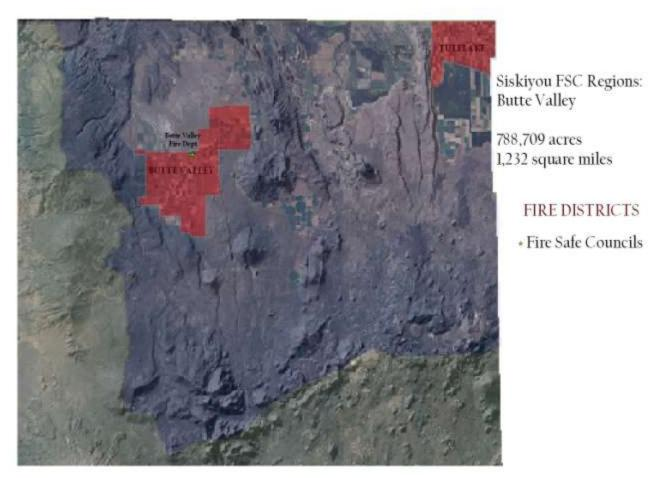


Figure 7: Map of Butte Valley Region

KEY STAKEHOLDERS

LANDSCAPE/LAND USE

TOPOGRAPHY, SLOPE, ASPECT, ELEVATION

METEOROLOGY

HYDROLOGY

ECOSYSTEM TYPES

THREATENED AND ENDANGERED HABITAT TYPES

INFRASTRUCTURE

EMERGENCY SERVICES

COMMUNITY LEGAL STRUCTURE, JURISDICTIONAL BOUNDARIES

HAZARDOUS FUELS

FIRE HISTORY

YEAR	STATE	UNIT_ID	FIRE_NAME	AGENCY	CAUSE	Acres
1910	CA	MDF	GLASS MOUNTAIN	USF	Lightning	1,386.84
1911	CA	MDF	NONAME	USF	Miscellaneous	112.77
1914	CA	KNF		USF	Unknown/Unidentified	1,099.83
1915	CA	KNF		USF	Unknown/Unidentified	44.15
1915	CA	KNF		USF	Unknown/Unidentified	771.51
1915	CA	KNF		USF	Unknown/Unidentified	411.35
1915	CA	KNF		USF	Unknown/Unidentified	390.06
1915	CA	KNF		USF	Unknown/Unidentified	7,346.89
1915	CA	KNF		USF	Unknown/Unidentified	2,714.27
1915	CA	KNF		USF	Unknown/Unidentified	1,051.07
1915	CA	KNF		USF	Unknown/Unidentified	119.53
1917	CA	KNF		USF	Unknown/Unidentified	12,731.40
1917	CA	KNF		USF	Unknown/Unidentified	287.20
1917	CA	KNF		USF	Unknown/Unidentified	271.47
1917	CA	KNF		USF	Unknown/Unidentified	134.59
1917	CA	KNF		USF	Unknown/Unidentified	123.91
1917	CA	KNF		USF	Unknown/Unidentified	131.71
1917	CA	KNF		USF	Unknown/Unidentified	1,190.90
1917	CA	KNF		USF	Unknown/Unidentified	590.16
1917	CA	KNF		USF	Unknown/Unidentified	13,257.14
1918	CA	KNF		USF	Unknown/Unidentified	14,643.29
1918	CA	KNF		USF	Unknown/Unidentified	715.03
1918	CA	KNF		USF	Unknown/Unidentified	649.10
1918	CA	KNF		USF	Unknown/Unidentified	886.73
1918	CA	KNF		USF	Unknown/Unidentified	23.01
1918	CA	KNF		USF	Unknown/Unidentified	262.23
1919	CA	KNF		USF	Unknown/Unidentified	114.79
1919	CA	KNF		USF	Unknown/Unidentified	1,351.61
1919	CA	KNF		USF	Unknown/Unidentified	250.74
1919	CA	KNF		USF	Unknown/Unidentified	161.93
1919	CA	KNF		USF	Unknown/Unidentified	131.18
1919	CA	KNF		USF	Unknown/Unidentified	243.05
1919	CA	KNF		USF	Unknown/Unidentified	1,141.21
1920	CA	KNF		USF	Unknown/Unidentified	120.68
1920	CA	KNF		USF	Unknown/Unidentified	222.25
1920	CA	KNF		USF	Unknown/Unidentified	323.42
1920	CA	KNF		USF	Unknown/Unidentified	362.03
1920	CA	KNF		USF	Unknown/Unidentified	110.38
1921	CA	KNF		USF	Unknown/Unidentified	356.56
1921	CA	KNF		USF	Unknown/Unidentified	381.33
1924	CA	MDF	INDIAN WELL	USF	Miscellaneous	740.83
1924	CA	KNF		USF	Unknown/Unidentified	203.49
1924	CA	KNF		USF	Unknown/Unidentified	343.77
1924	CA	KNF		USF	Unknown/Unidentified	523.38
1924	CA	KNF		USF	Unknown/Unidentified	1,222.51
1924	CA	KNF		USF	Unknown/Unidentified	4,757.01

1924	CA	KNF		USF	Unknown/Unidentified	1,008.36
1924	CA	KNF		USF	Unknown/Unidentified	750.60
1924	CA	KNF		USF	Unknown/Unidentified	1,071.69
1924	CA	KNF		USF	Unknown/Unidentified	1,261.31
1926	CA	KNF		USF	Unknown/Unidentified	185.67
1926	CA	KNF		USF	Unknown/Unidentified	1,185.54
1926	CA	KNF		USF	Unknown/Unidentified	31.78
1926	CA	KNF		USF	Unknown/Unidentified	90.33
1926	CA	KNF		USF	Unknown/Unidentified	553.60
1928	CA	KNF		USF	Unknown/Unidentified	380.75
1929	CA	KNF		USF	Unknown/Unidentified	697.41
1929	CA	KNF		USF	Unknown/Unidentified	9,701.31
1930	CA	MDF	COUGER BUTTE	USF	Miscellaneous	672.44
1931	CA	KNF	COOCEREDOTTE	USF	Unknown/Unidentified	206.58
1933	CA	KNF		USF	Unknown/Unidentified	5,223.58
1933	CA	KNF		USF	Unknown/Unidentified	508.30
1934	CA	KNF		USF	Unknown/Unidentified	122.19
1935	CA	KNF		USF	Unknown/Unidentified	1,706.77
1938	CA	MDF	GUILLEMS	USF	Lightning	168.52
1938	CA	MDF	GUILLEMS	USF	Lightning	1,207.96
1938	CA	KNF	GOILLLIVIO	USF	Unknown/Unidentified	357.67
1941	CA	MDF	BARNTOP MT.	USF	Lightning	2.94
1941	CA	KNF	DARRITOF WIT.	USF	Unknown/Unidentified	603.70
1941	CA	KNF		USF	Unknown/Unidentified	794.09
1941	CA	KNF		USF	Unknown/Unidentified	6.82
1941	CA	KNF		USF	Unknown/Unidentified	15.54
1941	CA	KNF		USF	Unknown/Unidentified	13,165.45
1941	CA	MDF	MT. DOME	USF	Lightning	398.00
1942	CA	KNF	IVIT. DOIVIE	USF	Unknown/Unidentified	531.29
1942	CA	KNF		USF	Unknown/Unidentified	299.08
1942	CA	KNF		USF	Unknown/Unidentified	1,329.18
1943	CA	KNF		USF	Unknown/Unidentified	329.11
1943	CA	KNF		USF	Unknown/Unidentified	407.84
1944	CA	KNF		USF	Unknown/Unidentified	11.66
1947	CA	MDF	SHEEPY PEAK	USF	Miscellaneous	408.04
1949	CA	KNF	SHEEFT PEAK	USF	Unknown/Unidentified	10,730.42
1949	CA	MDF	CITY DUMP	USF	Miscellaneous	99.67
1951	CA	KNF	WEST HEIGHT	USF	Unknown/Unidentified	
		_				185.04
1952	CA	MDF	SHEEP CAMP	USF	Lightning	193.00
1953	CA	MDF	YELLOW BUTTE JUNIPER LODGE	USF	Lightning	31.77
1955	CA	KNF		USF	Campfire	1,702.01
1957	CA	MDF	GOLD DIGGER	USF	Lightning	17.50
1957	CA	KNF	BALL MT	USF	Lightning	121.72
1957	CA	KNF	BOGUS ESCAPE	USF	Miscellaneous	10.12
1959	CA	KNF	ANTELOPE #1	USF	Smoking	3.39
1959	CA	KNF	DOLLIO	USF	Unknown/Unidentified	343.02
1961	CA	KNF	POLLIC RAINBOW	USF	Lightning	16.59
1961	CA	KNF	MOUNTAIN	USF	Lightning	1,345.15
1962	CA	MDF	STATE	USF	Lightning	438.82

1962	CA	KNF	KEN-DEL	USF	Debris	98.40
1964	CA	KNF	GARNER RANCH	USF	Smoking	979.40
1964	CA	KNF	DYSERT CDF	USF	Miscellaneous	1,409.02
1964	CA	MDF	DOME	USF	Miscellaneous	162.56
1967	CA	KNF	DEER MTN	USF	Debris	426.71
1967	CA	MDF	WINEMA	USF	Miscellaneous	27.79
1968	CA	KNF	ROCK SPRINGS	USF	Debris	410.79
1968	CA	KNF	BLUE CANYON	USF	Debris	1,350.86
1968	CA	KNF	LOUIE	USF	Debris	407.69
1968	CA	KNF	DRY LAKE	USF	Debris	4,392.19
1968	CA	KNF	HORSETHIEF	USF	Arson	669.56
1968	CA	SKU	LOUIE	CDF	Unknown/Unidentified	798.60
1969	CA	KNF	SPUR 900	USF	Lightning	105.72
1970	CA	KNF	ERICKSON	USF	Smoking	146,906.91
1971	CA	KNF	SISTERS	USF	Lightning	33,634.12
1973	CA	MDF	BIGHORN	USF	Lightning	10.26
1974	CA	MDF	DRENCH	USF	Lightning	32.47
1975	CA	MDF	SCORPION	USF	Railroad	9,670.12
1975	CA	MDF	SARDINE	USF	Miscellaneous	215.17
1977	CA	KNF	BOARDTREE	USF	Lightning	60.33
1978	CA	MDF	GOLD DIGGER	USF	Lightning	131.92
1980	CA	MDF	GOLD DIGGER	USF	Lightning	23,990.75
1985	CA	MDF	FLEENER	USF	Lightning	34.75
1988	CA	KNF	EAGLE	USF	Lightning	72.14
1988	CA	KNF	CROSSING	USF	Lightning	43.53
1988	CA	KNF	PANTHER	USF	Campfire	225.90
1989	CA	KNF	GARNER	USF	Debris	58.51
1990	CA	KNF	BUTTE	USF	Lightning	12.47
1990	CA	KNF	FIVE POINTS	USF	Debris	11.25
1998	CA	MDF	REFUGE	USF	Equipment Use	52.90
1999	CA	MDF	SHEEP	USF	Lightning	152.85
1999	CA	SKU	DOME	CDF	Lightning	1,458.64
1999	CA	MDF	YELLOW	USF	Miscellaneous	554.58
2001	CA	SKU	BESWICK	CDF	Equipment Use	44.10
2002	CA	KNF	RAINBOW	USF	Lightning	72.19
2003	CA	MDF	YELLOW	USF	Lightning	35.01
2004	CA	MDF	HILL	USF	Debris	126.80
						363,888.59

EVACUATION PLAN

COMMUNITY INFORMATION

Butte Valley Water Sources

City of Doris: Numerous hydrants

Butte Valley Volunteer Fire Department: Old State Hwy in Macdoel

(Need a State key to Access the pump)

USFS Mt. Hebron Work Center: Old State Hwy in Mt Hebron

Natural Bodies of water

Butte Creek: along Old State Hwy South of Mt Hebron to Bray

Antelope Creek: Just north of Tennant, Sec 12 T43N R1W,

Just south of Tennant on Tennant Rd; Sec 14 T43N R1W

Orr Lake; Sec17 T44N R1W

Juanita Lake; Sec 20 T46n R2W

Shovel Creek on USFS Rd 3; Sec25 T47N R3W

Meiss Lake off of Meiss Lake Rd

Jewel Spring; Sec27 T47N R3W

Indian Tom Lake off of Hwy 161, just east of Hwy 97

COMMUNITY RISK ASSESSMENT

OVERALL COMMUNITY PRIORITY

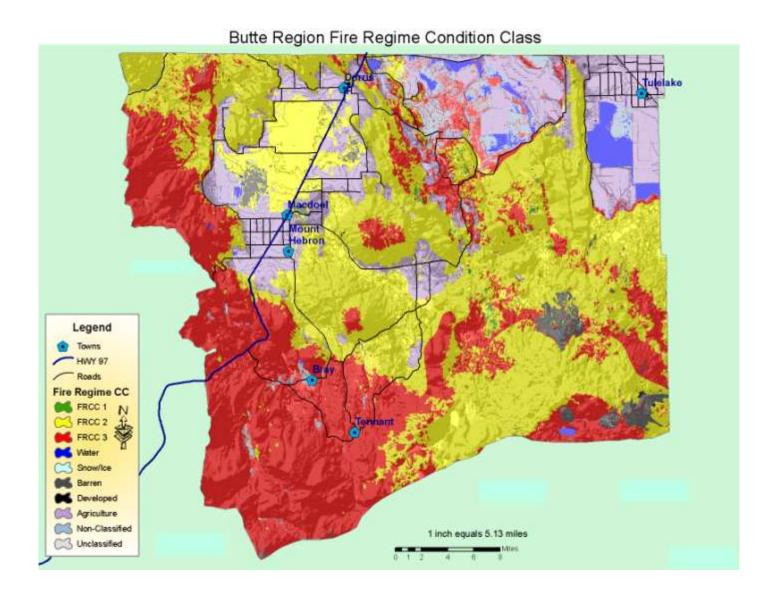
COMMUNITY HAZARD REDUCTION PRIORITIES

ACTION PLAN

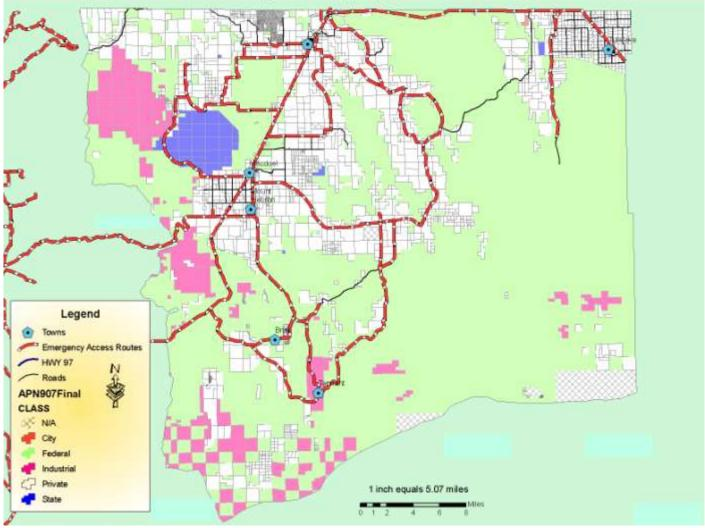
CAL FIRE IGNITION MANAGEMENT PLAN

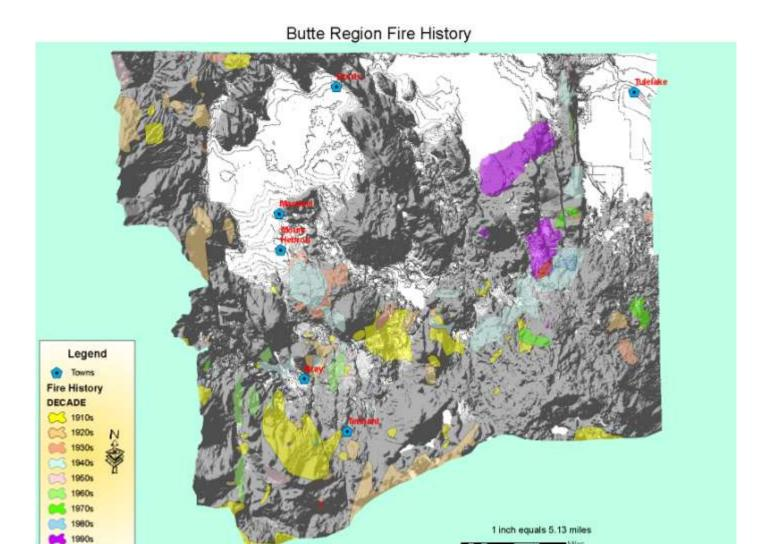
MAPS

Fire Regime Condition Class Emergency Access Routes Fire History Fire Starts WUI Areas

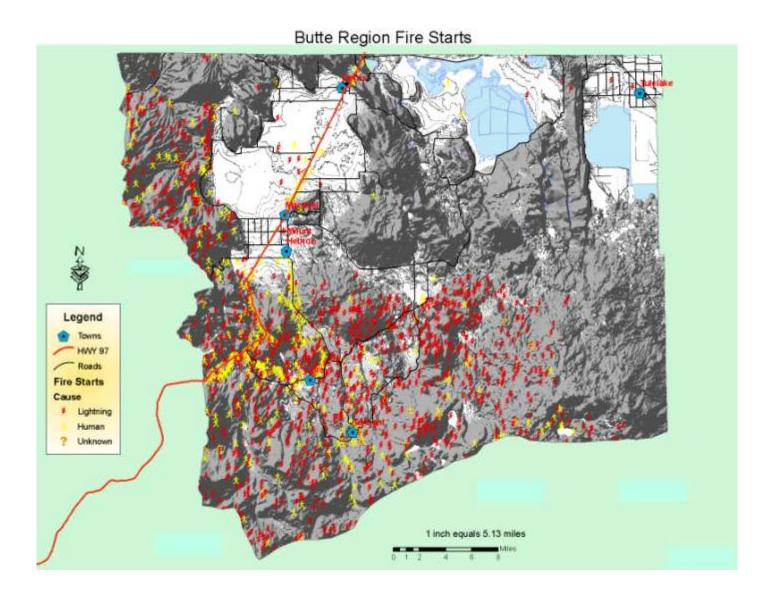


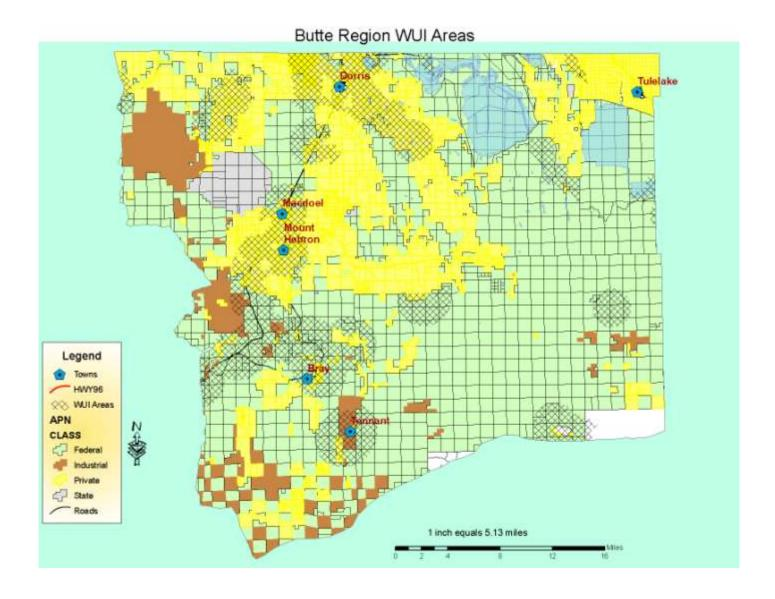
Butte Region Emergency Access Routes





2000 thru 2006





SAFETY ZONES

EVACUATION SITES

Families

	_			1	1				1
ADA	NAME Tulelake Middle	ADDRESS	CITY	CONTACT	PHONE	CAP	H/CAP	KIT	NOTE
YES	School School	Physical Address: 461 2nd Street 96134	Tulelake	Patricia Reeder, Principal	Day:667-2294 Eve: W/E:				
		Mailing Address: P.O. Box 610 96134							
YES	Tulelake High School	Physical Address: 850 Main St. 96134	Tulelake	William V. Figgess, Principal	Day:667-2292 Eve:667-5542 W/E:	200	Yes		
		Mailing Address: P.O. Box 640 96134							
	Tulelake-Butte Valley Fair Grounds	Physical Address:	Tulelake	Dave Dillabo	Day:667-5312	300	Yes	Full	Lots of floor space, fridge, stove,
YES		800 S. Main St. 96134			Eve: W/E:				tables, chairs, bathrooms,
		Mailing Address: P.O. Box 866 96134							showers

Adults/Elderly & Invalid

ADA	NAME	ADDRESS	CITY	CONTACT	PHONE	CAP	H/CAP	KIT	NOTE
	Dutra Guest House	Physical Address:	Montague	Lynelle Dutra	Day: 459-3266	**	**	Full	** Determined by
YES		170 N. 8th			Eve: 459-3266				Available Beds

ADA	NAME	ADDRESS	CITY	CONTACT	PHONE	CAP	H/CAP	KIT	NOTE	
,		96064			W/E:459-3266		, 3,			
						-				
YES	Laurel Crest Manor	Physical Address: 201 Eugene Avenue 96067 Mailing Address: 201 Eugene Avenue 96067	Mt Shasta	Dan Dimapilis	Day:926-5410 Eve:926-5410 W/E:926-5410	*	*	Full	* Depends on Availability of Space	
YES	Shasta Healthcare	Physical Address: 3550 Churn Crrek Rd. 96002 Mailing Address: 3550 Churn Crrek Rd.	Redding	Jeremy Pantovich	Day:530/222- 3630 Eve:530/222- 3630 W/E:530/222- 3630	*	*	Full	24 Hours Phone Coverage. * Availability of space will determine if they can take patients in	
YES	Northern California Rehab. Hospital	96002 Physical Address: 2801 Eureka Way 96001 Mailing Address: 2801 Eureka Way	Redding	Chris Jones, Administrator	Day:530/246- 9000 Eve:530/246- 9000 W/E:530/246- 9000	*	*	Full	an emergency 24 Hours Phone Coverage. NO LONG TERM CARE. * Availability of space will determine if they can take patients in	
	SunBridge Care & Rehabilitation for	96001 Physical Address:	Weed	Betty Groton,	Day:938-4429	5		Full	an emergency Care Center	
YES	Weed	445 Park 96094		Administrator Loretta Healy,	Eve:926-6884 * W/E:244-4803	- -			* 90% of weekends at 926-6884	
		Mailing Address: 445 Park		Director of Nursing	Day:938-4429 Eve:435-2283 W/E:435-2283					
		96094		Lynnette Jasmer, Business Office	Day:938-4429 Eve:235-4391					

ADA	NAME	ADDRESS	CITY	CONTACT	PHONE	CAP	H/CAP	KIT	NOTE
				Manager					
					W/E:235-4391				
				Jason Aquila,	Day: 938-4429				
				Maintenance					
				Supervisor	Eve:938-4297				
					W/E:938-4297				

Animals

ADA	NAME	ADDRESS	CITY	CONTACT	PHONE	CAP	H/CAP	KIT	NOTE
NO	NAME Larry & Frances Stidham	ADDRESS Physical Address: Dogs: 321 Payne Lane Yreka, CA 96097 Horses: 10004 So. Hwy. 99 Grenada, CA or 11820 & 11822 Old Hwy 99 Grenada, CA	Gazelle	Larry & Frances Stidham Mary Stidham	Day: 842-4161 Eve: 842-3268 24-Hr: 1-800-827-9500 Day: 842-4161 Eve and 24 Hrs: 1-800-827-9500	CAP	H/CAP	KIT	Call first. They will put animals uphave room for horses and have capability of making cages for dogs on-site. They would be willing to help with dog food. Areas: Yreka, Grenada, Gazelle, Hornbrook, Ft.Jones, Montague.
	Rescue Ranch -	Mailing Address: P.O. Box 308 Yreka, CA 96097 Physical Address:	Montague	Dan Viera	Day: 459-0653				Takes in dogs
NO	Animals	4400 Black Mt Rd 96064 Mailing Address:	Workague	Dail viola	Eve: 459-0653 W/E:459-0653				Takes III dogs

ADA	NAME	ADDRESS	CITY	CONTACT	PHONE	CAP	H/CAP	KIT	NOTE
	Siskiyou Humane	Physical Address: 1208 N. Mt. Shasta	Mt	Cathy Chastain	Day:926-4052				Animal Pound
NO	Society, Inc.	Blvd 96067	Shasta		Eve: W/E:				
		Mailing Address: P.O. Box 484 96067							
	Siskiyou Co Animal	Physical Address:	Yreka	Ron Fisher	Day:841- 4028/841-4025	**			Animal Control Shelter
NO	Control	550 Foothill Dr			Eve: 841-1596				
		96097		_	W/E:841-1596				
		Mailing Address:		Terry Layton	Day:841- 4028/841-4025				
		525 Foothill Dr			Eve:842-4876				
		96097			W/E:842-4876				
					Cell:530/598- 6803				
	Loving Care Pet	5		L.S. Friedman		**			
NO	Motel	Physical Address:	Yreka		Day:842-5710	**			Animal Motel
NO		201 Greenhorn Rd 96097			Eve:459-5732 W/E:459-5732				
					W/E.409-0732				
		Mailing Address: 201 Greenhorn Rd 96097							

TRANSPORTATION

ADA	NAME	ADDRESS	CITY	AREA	CONTACT	PHONE	NOTE
	Tulelake Middle						
	School	Physical Address:	Tulelake	Klamath	Patricia Reeder,	Day:667-2294	Transportation
YES		461 Second St		Basin	Principal	Eve:	Information:
		96134				W/E:	Same as Tulelake
		Mailing Address:					H.S. (4 buses @ 84
		P.O. Box 610					1 Bus @ 71 pass
		96134					1 Bus @ 66 pass)
	Tulelake High School	Physical Address:	Tulelake	Klamath	Willliam V Figgess,	Day:667-2292	4 Buses @ 84 pass
YES		850 Main St.		Basin	Principal	Eve:667-5542	1 Bus @ 71 pass
		96134				W/E:	1 Bus @ 66 pass
		Mailing Address:					TOTAL = 473 pass
		P.O. Box 640					
		96134					
	Butte Valley	Physical Address:	Dorris	Butte	Ed Traverso,	Day:397-3840	Butte Valley Elementary,
					District		
YES	Elementary	615 West Third St		Valley	Superintendent	Eve:397-4151	Butte Valley High School,
		96023				W/E:397-4151	and Butte Valley Middle
		Mailing Address:			Perry Fields,	Day:398-4113	School are all components
		P.O. Box 709			Board Member	Eve:398-4113	of the Butte Valley Unified
		Dorris, CA 96023				W/E:398-4113	School District Office.
	Butte Valley	Physical Address:	Macdoel	Butte	Ed Traverso,	Day:397-3840	
YES	High Cohool	615 West Third St		Valley	District	Fyo:207 4454	0
150	High School	96023		Valley	Superintendent	Eve:397-4151	1 Bus @ 17 pass
					Chidina Makay	W/E:397-4151	2 Buses @ 46 pass
		Mailing Address:			Clydine McKay	Day:397-8034	1 Bus @ 42 pass
		P.O. Box 709			Board Member	Eve:397-8034	1 Bus @ 56 pass
	Double Maller Martille	Dorris, CA 96023	NA I I	Dutte	FIT	W/E:397-8034	TOTAL = 207
	Butte Valley Middle	Physical Address:	Macdoel	Butte	Ed Traverso, District	Day:397-4575	Butte Valley Elementary,
YES	School	13001 Old State Hwy		Valley	Superintendent	Eve:397-4151	Butte Valley High School,
''-0		96058		vancy	Caponinionaoni	W/E:397-4151	and Butte Valley Middle
		Mailing Address:			Clydine McKay	Day:397-8034	School are all components
		P.O. Box 709			Board Member	Eve:397-8034	of the Butte Valley Unified
					Doute Mollipol	W/E:397-8034	
		Dorris, CA 96023				VV/E.397-0U34	School District Office.