



Department of Land Conservation and Development 635 Capitol Street NE, Suite 150 Salem, Oregon 97301-2524 Phone: (503) 373-0050 First Floor/Coastal Fax: (503) 378-6033 Second Floor/Director's Office: (503) 378-5518 Web Address: http://www.oregon.gov/LCD

NOTICE OF ADOPTED AMENDMENT

May 23, 2006



Ŷ

TO: Subscribers to Notice of Adopted Plan or Land Use Regulation Amendments

- FROM: Mara Ulloa, Plan Amendment Program Specialist
- SUBJECT: City of Happy Valley Plan Amendment DLCD File Number 001-06

The Department of Land Conservation and Development (DLCD) received the attached notice of adoption. A copy of the adopted plan amendment is available for review at the DLCD office in Salem and the local government office.

Appeal Procedures*

DLCD ACKNOWLEDGMENT or DEADLINE TO APPEAL: June 9, 2006

This amendment was submitted to DLCD for review 45 days prior to adoption. Pursuant to ORS 197.830 (2)(b) only persons who participated in the local government proceedings leading to adoption of the amendment are eligible to appeal this decision to the Land Use Board of Appeals (LUBA).

If you wish to appeal, you must file a notice of intent to appeal with the Land Use Board of Appeals (LUBA) no later than 21 days from the date the decision was mailed to you by the local government. If you have questions, check with the local government to determine the appeal deadline. Copies of the notice of intent to appeal must be served upon the local government and others who received written notice of the final decision from the local government. The notice of intent to appeal must be served and filed in the form and manner prescribed by LUBA, (OAR Chapter 661, Division 10). Please call LUBA at 503-373-1265, if you have questions about appeal procedures.

- *<u>NOTE:</u> THE APPEAL DEADLINE IS BASED UPON THE DATE THE DECISION WAS MAILED BY LOCAL GOVERNMENT. A DECISION MAY HAVE BEEN MAILED TO YOU ON A DIFFERENT DATE THAN IT WAS MAILED TO DLCD. AS A RESULT YOUR APPEAL DEADLINE MAY BE EARLIER THAN THE ABOVE DATE SPECIFIED.
- Cc: Gloria Gardiner, DLCD Urban Planning Specialist Meg Fernekees, DLCD Regional Representative Lynette Garbarino, City of Happy Valley

<paa> ya

2 Notice of Adopti	lon	A DEPTOF		
THIS FORM <u>MUST BE MAILED</u> TO DLCD <u>WITHIN 5 WORKING DAYS AFTER THE FINAL DECI</u> PER ORS 197.610, OAR CHAPTER 660 - DIVISION 18		MAY 1 9 2006 LAND CONSERVATION AND DEVELOPMENT For DLCD Use Only		
Jurisdiction: City of Happy Valley	_ Local file num	per: ANN-08-05		
Date of Adoption: 5/16/06	Date Mailed:5/17/06			
Date original Notice of Proposed Amendment was maile	d to DLCD:	2/6/06		
Comprehensive Plan Text Amendment	Compreher	sive Plan Map Amendment		
Land Use Regulation Amendment		Zoning Map Amendment		
New Land Use Regulation		nnexation		
Summarize the adopted amendment. Do not use technica Annexation of 14 parcels of rea				
Annexation of 14 parcels of rea	al property t	otaling 38.06 acres.		
Annexation of 14 parcels of rea	al property t oposed amendmen write "N/A".	otaling 38.06 acres.		
Annexation of 14 parcels of real Describe how the adopted amendment differs from the pr If you did not give Notice for the Proposed Amendment, 2 properties added since origin	al property t oposed amendmen write "N/A". nal notice se	otaling 38.06 acres.		
Annexation of 14 parcels of real Describe how the adopted amendment differs from the pr If you did not give Notice for the Proposed Amendment, 2 properties added since origin Plan Map Changed from: <u>N/A</u>	al property t oposed amendmen write "N/A". nal notice se	ent 2/6/06 N/A		
Annexation of 14 parcels of real Describe how the adopted amendment differs from the pr If you did not give Notice for the Proposed Amendment, 2 properties added since origin Plan Map Changed from: <u>N/A</u> Zone Map Changed from: <u>N/A</u>	al property t	N/A N/A N/A		
Annexation of 14 parcels of rea Describe how the adopted amendment differs from the pr If you did not give Notice for the Proposed Amendment, 2 properties added since origin Plan Map Changed from: N/A Zone Map Changed from: N/A Location: See attached listing	al property t	N/A N/A N/A N/A		
Annexation of 14 parcels of real Describe how the adopted amendment differs from the pr If you did not give Notice for the Proposed Amendment, 2 properties added since origin Plan Map Changed from: N/A Zone Map Changed from: N/A Location: See attached listing Specify Density: Previous: no change	al property t	N/A N/A N/A N/A		
Annexation of 14 parcels of rea Describe how the adopted amendment differs from the pr If you did not give Notice for the Proposed Amendment, 2 properties added since origin Plan Map Changed from: N/A Zone Map Changed from: N/A Location: See attached listing	al property t	N/A N/A N/A N/A		

Did the Department of Land Conservation and Develop	ment receive a Notice of F	roposed Ame	endment
Forty-five (45) days prior to first evide	ntiary hearing?	X Yes	🗌 No
If no, do the statewide planning goals apply?			🗌 No
If no, did Emergency Circumstances require immediate adoption?			No No
Affected State or Federal Agencies, Local Government Metro, Clackamas County	s or Special Districts:		
Local Contact: Lynette Garbarino	Phone: (503) 760-33	25 Extensi	ion:
Address:12915 SE King Rd.	City: Happy Valle	<u>y</u>	
Zip Code + 4: 97236 -	Email Address: <u>lvnet</u>	teg@ci.ha	ppy-vallev.or.u

ADOPTION SUBMITTAL REQUIREMENTS

This form <u>must be mailed</u> to DLCD <u>within 5 working days after the final decision</u> per ORS 197.610, OAR Chapter 660 - Division 18.

1. Send this Form and TWO (2) Copies of the Adopted Amendment to:

ATTENTION: PLAN AMENDMENT SPECIALIST DEPARTMENT OF LAND CONSERVATION AND DEVELOPMENT 635 CAPITOL STREET NE, SUITE 150 SALEM, OREGON 97301-2540

- 2. Submit **TWO (2) copies** the adopted material, if copies are bounded please submit **TWO (2)** complete copies of documents and maps.
- 3. <u>Please Note</u>: Adopted materials must be sent to DLCD not later than **FIVE (5) working days** following the date of the final decision on the amendment.
- 4. Submittal of this Notice of Adoption must include the text of the amendment plus adopted findings and supplementary information.
- 5. The deadline to appeal will not be extended if you submit this notice of adoption within five working days of the final decision. Appeals to LUBA may be filed within **TWENTY-ONE (21)** days of the date, the Notice of Adoption is sent to DLCD.
- 6. In addition to sending the Notice of Adoption to DLCD, you must notify persons who participated in the local hearing and requested notice of the final decision.
- 7. Need More Copies? You can copy this form on to <u>8-1/2x11 green paper only</u>; or call the DLCD Office at (503) 373-0050; or Fax your request to:(503) 378-5518; or Email your request to mara.ulloa@state.or.us ATTENTION: PLAN AMENDMENT SPECIALIST.

J:\pa\paa\forms\form2word.doc

revised: 7/7/2005

ORDINANCE NO. 336 CITY OF HAPPY VALLEY

AN ORDINANCE ANNEXING TERRITORY INTO THE CITY OF HAPPY VALLEY, OREGON, WITHDRAWING SAID TERRITORY FROM THE CLACKAMAS COUNTY ENHANCED LAW ENFORCEMENT DISTRICT AND THE NORTH CLACKAMAS PARKS AND RECREATION DISTRICT AND DECLARING AN EMERGENCY

WHEREAS, pursuant to ORS 222.125 the City of Happy Valley received petitions signed by 100% of the owners of 100% of the properties with 100% of the assessed value of territory requesting annexation (File No. ANN-08-05); and

WHEREAS, the proposed annexation territory consists of 14 tax lots totaling 38.06 acres adjacent to existing City boundaries; and

WHEREAS, the City provided notice that the Planning Commission and City Council would consider the annexation petitions, consistent with the applicable notice requirements of (1) applicable provisions of Metro Code Chapter 3.09, (2) Section 2(d) of the Urban Growth Management Agreement dated June 19, 2001, and (3) applicable state law requirements; and

WHEREAS, the City has adopted an expedited decision process for annexations consistent with Metro Code Chapter 3.09.045; and

WHEREAS, the Planning Commission considered the proposed annexation at its regularly scheduled meeting of April 11, 2006 and recommended that the City Council approve the annexation; and

WHEREAS, the City Council considered the proposed annexation at its regularly scheduled City Council meeting on May 16, 2006, under the applicable provisions of Chapter 3.09 of the Metro Code, the Happy Valley Comprehensive Plan, and the applicable Statewide Planning Goals and state laws; and

WHEREAS, the Council finds that the proposed annexation is consistent with the City's Urban Growth Management Agreement and the approval of the voters and the consents of affected property owners; and

WHEREAS, the Council deems it in the public interest to declare an emergency so that this ordinance take effect as specified below, prior to the expiration of the 30-day period specified in the City Charter, because regional planning for the affected property is underway and the jurisdiction over the affected property should be established as soon as possible to facilitate the regional planning effort, as required by Metro.

Now, therefore, based on the foregoing,

THE CITY OF HAPPY VALLEY ORDAINS AS FOLLOWS:

City of Happy Valley Ordinance No. 336 Annexing Territory

ţ.

1

Section 1.	The City Council declares the territory described in Exhibit B, and depicted in Exhibit A is annexed to Happy Valley effective May 17. 2006.				
Section 2.	The City Council adopts the Annexation Application No.ANN-08-05 and the associated Staff Report to the City Council dated May 16, 2006.				
Section 3.	The annexed territory is hereby withdrawn from the Clackamas County Enhanced Law Enforcement District effective May 17, 2006.				
Section 4.	The City Recorder is directed to:				
	 File a copy of this Ordinance and the statements of consent to annexation consistent with ORS 222.180 with the Secretary of State and Department of Revenue; 				
	 Mail a copy of this ordinance to Metro including the required fee consistent with Metro Code Chapter 3.09.030(e); and 				
	3. Mail a copy of this Ordinance to Clackamas County and any other necessary parties consistent with Metro Code Chapter 3.09.030(e).				
Section 5.	An emergency is declared to exist and as provided by Section 32 of the Happy Valley City Charter this Ordinance takes effect on May 17, 2006.				

PASSED AND APPROVED THIS 16th day of May, 2006.

CITY OF HAPPY VALLEY Eugene L. Grant

ATTEST: Marylee Walden, City Recorder

City of Happy Valley Ordinance No. 336 Annexing Territory

٩

1

2

City of Happy Valley Annexation No. 08-05 Legal Description (Area No. 1)

A tract of land situated in Section 25, T1S, R2E. W.M. Clackamas County Oregon & more particularly described as follows:

Beginning at the common section corner of Sections 19 & 30, T1S, R3E and Section, 24 & 25 of T1S, R2E;

- Thence North 87⁰ 59' 25" West, along the common section line of said sections 24 & 25, 1294.2 feet to the true point of beginning, said point being the point of intersection with the northerly extension of the West line of 156th Ave. (a 33 foot R/W);
- 2. Thence South, along said west line, 330 feet to the southeast corner of a tract of land (12E25A200) as recorded in deed instrument no.99-110832;
- 3. Thence West, along the south line of said tract, 132 feet to the southwest corner of said tract;
- 4. Thence North, and parallel with said west line of 156th Ave., 300 feet to the south line of S.E. Clatsop St. (a 60 foot R/W);

 Thence North 87⁰ 59' 25" West, along said south line, 190 feet more or less to a point on the existing city limits of the City of Happy Valley, said point being South 87 59' 25" East and 140 feet in distance from the point of intersection of said south line and the east line of 155th Ave. (a 50 foot private road R/W);

6. Thence North, along said city limits on a line parallel with and 140 feet in distance from the east line of said 155th Ave., 30 feet to the common line between said Section 24 & 25 and the centerline of S.E. Clatsop St.;

C:Daily/BillSAnders/Ann 08-05 Area 1

7. Thence (leaving said city limits) South 87⁰ 59' 25" East, along said common line & center line, 325 feet more or less to the true point of beginning.

Note: All deed references are Clackamas County Records. All tax maps & tax lot numbers are for reference only and are not to be considered part of the legal description.

Exhibit "B"

City of Happy Valley Annexation No. 08-05 Legal Description (Area No. 2)

ι

A tract of land situated in Section 30, T1S, R3E. W.M. Clackamas County Oregon & more particularly described as follows:

Beginning at the point of intersection of the centerlines of S.E. 172nd Ave. & Hemrick Rd;

- 1. Thence North along the centerline of S.E. 172nd Ave. (a 60 foot R/W), 1602.07 feet;
- 2. Thence North , 30 feet to the east line of S.E. 172nd Ave. & the true point of beginning;

T

- 3. Thence North, along said east line, 131.49 feet to the northwest corner of a tract of land (13E30D2602) as recorded in deed instrument no. 99-069870;
- 4. Thence East, along the north line of said tract, 590.0 feet to the northeast corner thereof;
- 5. Thence South, along the east line of said tract, 163.99 feet to the southeast corner thereof;
- 6. Thence South 89⁰ 30' 39" West, along the most southerly south line of said tract, 295.5 feet;
- 7. Thence North, 32.5 feet;
- 8. Thence South 89⁰ 30' 39" West, along the most westerly south line of said tract, 294.50 feet to the true point of beginning.

Note: All deed references are Clackamas County Records. All tax maps & tax lot numbers are for reference only and are not to be considered part of the legal description.

C:Daily/BillSanders/Ann 08-05 Area 2

City of Happy Valley Annexation No. 08-05 Legal Description (Area No. 3)

Tract "A"

A tract of land situated in Section 31, T1S, R3E. W.M. Clackamas County Oregon & more particularly described as follows:

Beginning at the point of intersection of the centerlines of S.E. 172nd Ave. (a 60 foot R/W) & Hagen Rd. (a 60 foot R/W), said point also being the southwest corner of the northeast quarter of said section;

 Thence North 89⁰ 47' East, along the south line of said quarter section, 30 feet to the existing city limits of the City of Happy Valley and the existing east line of S.E. 172nd Ave. and the true point of beginning.

- Thence North 0⁰ 0' 40" West, along said east line & city limits, 160 feet more or less to the northwest corner of a tract of land (13E31A1602) as recorded in deed instrument no. 96-004237;
- 3. Thence (leaving said city limits) South 88⁰ 47' 56" East, along the north line of said tract, 832.18 feet to the northeast corner of said tract;
- 4. Thence along the following courses, South 21⁰ 45' 00' West, 59.29 feet; Thence South 62⁰ 57' West, 19 feet; Thence South 13⁰ 27' West, 25 feet; Thence South 30⁰ 04' East, 21 feet; Thence North 87⁰ 34' East, 37 feet; Thence South 45⁰ 55' East, 24 feet; Thence South 20⁰ 43' West, 18 feet; Thence South 66⁰ 08' West, 29 feet and Thence South 38⁰ 59' West, 20.47 feet to the southeast corner of said tract;
- 5. Thence South 89⁰ 47' West, 804.85 feet to the true point of beginning.

EXHIBIT "B"

•

Tract "B"

Beginning at the Southwest corner of the Northeast quarter of said Section, said corner being on the centerline of S.E. 172nd Ave. (a 60 foot R/W);

1

- Thence East , along the south line of said northeast quarter, 30 feet to the east line of S.E. 172nd Ave. and the existing city limits of the City of Happy Valley;
- Thence North 0° 00' 40" West, along said east line and city limits,1053.97 feet more or less to the southwest corner of a tract of land (13E31A 1204), as recorded in deed instrument no. 90-23845;
- 3. Thence North 88° 50' 19" East, along said city limits and south line of said tract, 742.40 feet;
- Thence North 0° 32' 33" West, along said city limits and the east line of said tract, 264 feet to the northeast corner of said tract;
- Thence North 89° 11'10" East, along said city limits,228 feet more or less to the southwest corner of a tract of land (13E31A 1002), as recorded in deed instrument no. 97-008738;
- Thence along the following courses, North 03° 47' 30" West, 16.20 feet; North 27° 18' 48" East, 32.40 feet; North 09° 43' 21" East, 31.44 feet; North 27° 21' 49" East, 24.38 feet; North 03° 03' 25" West, 50.36 feet and North 36° 28' 17" East, 7.93 feet to the northwest corner of said tract and the true point of beginning;
- 7. Thence North 88° 50' 52" East, 283.43 to the northeast corner of said tract;
- 8. Thence (leaving said city limits) North 00° 32' 23" West, 263.44 feet;

EXHIBIT "B"

9. Thence South 88° 53' 06" West, 45 feet; Exhibit "B"

- (

10. Thence South 30° 46' 31" West, 70.57 feet;

i

- 11. Thence South 69° 44' 00" West, 139.29 feet;
- 12. Thence South 53° 18'25" West, 29.74 feet;
- 13. Thence South 09° 07' 05" West, 83.72 feet;
- 14. Thence South 36° 28' 17" West, 53.32 feet to the true point of beginning.

Note: All deed references are Clackamas County Records. All tax maps & tax lot numbers are for reference only and are not to be considered part of the legal description.

City of Happy Valley Annexation No. 08-05 Legal Description (Area No. 4)

ł

í

A tract of land situated in Section 36, T1S, R2E. W.M. Clackamas County Oregon & more particularly described as follows:

- Beginning at the point of intersection of the centerlines of Monner Rd. (a 60 foot R/W) and S.E. 162nd Ave. (a 60 foot R/W), said point also being the northeast quarter corner of the southeast Quarter of the southeast quarter of said section;
- Thence South, along the east line of said southeast quarter and the center line of said S.E. 162nd Ave., a 30 feet to the point of intersection with the easterly extension of the south line of said Monner Rd.
- Thence West, along said extension, 30 feet to the point of intersection with the west line of said S.E. 162nd Ave., the northeast corner of a tract of land (12E36DD101) as recorded in deed instrument no. 70-1214, the existing city limits of the City of Happy Valley and the true point of beginning;
- Thence South, along said west line, city limits and the east line of said tract, 147.7 feet to the most northerly & easterly southeast corner of said tract;
- 5. Thence (leaving said city limits) West, along the most easterly south line of said tract, 180 feet;
- Thence South, along the most westerly line of a tract of land (12E36DD 200), as recorded in deed instrument no. 94-057010, 148 feet to the southwest corner of said tract and the existing city limits of the City of Happy Valley;
 - 7. Thence West, along said city limits

Exhibit "B"

Page 2 Annexation 08-05 Area 4

i

, 120 feet to the southeast corner of a tract of land (12E36DD 102), as recorded in deed instrument no. 89-45483;

- 8. Thence (leaving said city limits) North, along the west line of said tract, 300 feet to the northwest corner of said tract & the south line of said Monner Rd.;
- Thence West, along said south line, 165 feet to the northeast corner of a tract of land (12E36DD900) as recorded in deed instrument no. 98-35788 & the existing city limits of the City of Happy Valley;

 Thence Northwest, along said city limits, 175 feet more or less to a point on the north line of said Monner Rd.,said point being West of and 350 in distance from the southeast corner of a tract of land (12E36DA 1201) as

recorded in deed instrument no. 89-21526;

11. Thence (leaving said city limits) East, along said north line, 630

feet to the point of intersection with the west line of S.E. 162nd Ave. & the existing city limits of the City of Happy Valley;

12. Thence South, along said west line & city limits, 60 feet to the true point of beginning.

Exhibit "B"

Note: All deed references are Clackamas County Records. All tax maps & tax lot numbers are for reference only and are not to be considered part of the legal description.

ţ

ł

EXHIBIT "B"

City of Happy Valley Annexation No. 08-05 Legal Description (Area No. 5)

í

A tract of land situated in Section 31 T1S, R3E, W.M. Clackamas County Oregon & more particularly described as follows:

Beginning at the southwest corner of the northwest one-quarter of said section;

- 1. Thence North, along the west line of said quarter, 30 feet to the north line of Hagen Rd. (a 60 foot R/W) and the existing city limits of the City of Happy Valley;
- 2. Thence East, along said north line & city limits, 171.67 feet to the true point of beginning;
- 3. Thence (leaving said city limits) North 0° 41' 0" East, 634.25 feet
- to the northeast corner of a tract of land (13E31B801) as recorded in deed instrument no. 92-80945;
- Thence West, along the north line of said tract, 171.74 feet to the northwest corner of said tract & the west line of said northwest quarter;

5. Thence North 0° 41' 0" East, along said west line, 656.23 feet to the northwest

corner of a tract of land (13E31B802) as recorded in deed instrument no. 95-075053;

- 6. Thence East, along the north line of said tract, 368.61 feet to the northeast corner of said tract and the existing city limits of the City of Happy Valley;
- 7. Thence South, along said city limits and the east line of said tract, 656.57 feet to the northeast corner of a tract of land (13E31B800) as recorded in deed instrument no. 84-13467;

C:Daily/BillSanders/Ann 08-05 Area 5

Page 2 Ann 08-05 Area 5

ţ

8. Thence (leaving said city limits) West, 172 feet more or less to the northwest corner of said tract;

í.

- 9. Thence South, along the west line of said tract, 634.25 feet to the southwest corner of said tract and the existing city limits of the City
 - of Happy Valley and the north line of said Hagen Rd.;
- 10. Thence West, along said city limits & north line 25 feet to the true point of beginning.

Note: All deed references are Clackamas County Records. All tax maps & tax lot numbers are for reference only and are not to be considered part of the legal description.

EXHIBIT "B"

City of Happy Valley Annexation 08-05 Legal Description (Area No. 6)

ţ

Tract "A"

A tract of land situated in Section 2, T2S, R2E, W.M. Clackamas County Oregon & more particularly described as follows:

Beginning at the common section corner of Sections 35 & 36, T1S, R2E, & 1 & 2, T2S, R2E; said corner also being in the existing city limits of the City of Happy Valley;

- 1. Thence (leaving said city limits) South 0⁰ 10' West, along the common section line between said sections 1 & 2, 25 feet;
- 2. Thence North 88⁰ 34' West, 266.07 feet to an angle point in the north line of a tract of land (22E2A201) as recorded in deed instrument no. 94-047189 (lot line adjustment);
- 3. Thence South 83° 31' 39" West, 130.83 feet ;

t

 Thence South 0⁰ 07' 30" West, along the west line of said tract, 452 feet to the southwest corner of said tract and the most southeasterly corner of a tract of land (22E2A100) as recorded in deed instrument no. 99-043498;

 Thence North 88° 34' West, along the south line of said tract, 264.33 feet to the southwest corner thereof;

- 6. Thence North 0⁰ 07' 30" East, along the west line of said tract, 495 feet to the northwest corner of said tract, the existing city limits of the City of Happy Valley and the north line of said Section 2;
- 7. Thence South 88⁰ 34' East, along said city limits north line and the north line of said tract, 660.82 feet to the point of beginning.

C:Daily/BillSanders/Ann 08-05 Area 6

Tract "B"

(

. .

i

All of parcel 2 of Partition Plat No. 1994-152

Note: All deed references are Clackamas County Records. All tax maps & tax lot numbers are for reference only and are not to be considered part of the legal description.

EXHIBIT "B"

C:Daily/BillSanders/Ann 08-05 Area 6

•

City of Happy Valley Annexation No. 08-05 Legal Description (Area No. 7)

i

A tract of land situated in Section 1, T2S, R2E. W.M. Clackamas County Oregon & more particularly described as follows:

Beginning at the most southerly corner of Tract "A" of Emerald Meadows, Plat no. 3257;

1. Thence South 01⁰ 41' 14" West, 282.05 feet;

l

- 2. Thence North 89⁰ 12' 45" West, 214.48 feet to the east line of S.E. 152nd Dr. (a 55 foot R/W);
- 3. Thence North 0⁰ 07' 21" West, along said east line, 350.40 feet more or less to the south line of S.E. Sunnyside Rd. (a 60 foot R/W) & the existing city limits of the City of Happy Valley;
- 4. Thence North 56⁰ 55' East, along said south line & city limits, 262.49 feet;
- 5. Thence South 01⁰ 40' 14" West, along said city limits and a jog to the south in said south line of S.E. Sunnyside Rd., 30.43 feet to the northwest corner of Lot 1 of said Emerald Meadows;
- 6. Thence (leaving said city limits & south line), South 01⁰ 40' 14" West, 183.90 feet to the point of beginning.

Exhibit "B"

City of Happy Valley Annexation No. 08-05 Legal Description (Area No. 8)

A tract of land situated in Section 6, T2S, R3E. W.M. Clackamas County Oregon & more particularly described as follows:

Beginning at the southwest corner of Lot 5, of Turel Estates, Plat No. 3632;

1. Thence South 89° 56' 27" West, 178.74 feet;

2. Thence South 0⁰ 27' 21" West, 108 feet more or less to the northeast corner of a tract of land (23E6B 300) as recorded in deed

instrument no. 80-41475;

- Thence West, along the north line of said tract, 245 feet more or less to the northwest corner of said tract to the southerly bank of a creek;
- Thence Southwesterly along said creek bank, 140 feet more or less to the point of intersection with the easterly extension of the north line of a tract of land (23E6B302) as recorded in deed instrument no. 2003-027315 (Parcel 2);
- 5. Thence South 89⁰ 13' West, along said extension 6.39 feet to the centerline of said creek & the true point of beginning;
- 6. Thence along the centerline of said creek as follows; South 31⁰ 06' 20" West, 46.13 feet; South 26⁰ 13' 20" East, 96.52 feet; South 8⁰ 29' 40" East, 100.13 feet and South 4⁰ 17' 40" West, 266.50 feet;
- 7. Thence (leaving said creek centerline) South 74⁰ 18' 20" West, 150.68 feet to the point of intersection with the northerly extension of the west line of a tract of land (23E6B200) as recorded in deed instrument no. 94-053938;

C:Daily/BillSanders/Ann 08-05 Area 8

Page 2 Annexation 08-05 Area 8

- 8. Thence South, along said extension & west line, 250 feet more or less to the point of intersection with the north line of S.E. Sunnyside Rd.;
- 9. Thence Westerly, along said north line, 35 feet to the southwest corner of that tract of land recorded in deed instrument no. 2003-027315 (Parcel 2);
- 10. Thence North 0⁰ 17' East, along the west line of said tract, 775.00 feet to the northwest corner of said tract;
- 11. Thence North 89⁰ 13' East, along the north line of said tract, 162.31 feet to the true point of beginning.

Note: All deed references are Clackamas County Records. All tax maps & tax lot numbers are for reference only and are not to be considered part of the legal description.

Exhibit "B"

City of Happy Valley Annexation No. 08-05 Legal Description (Area No. 9)

Í

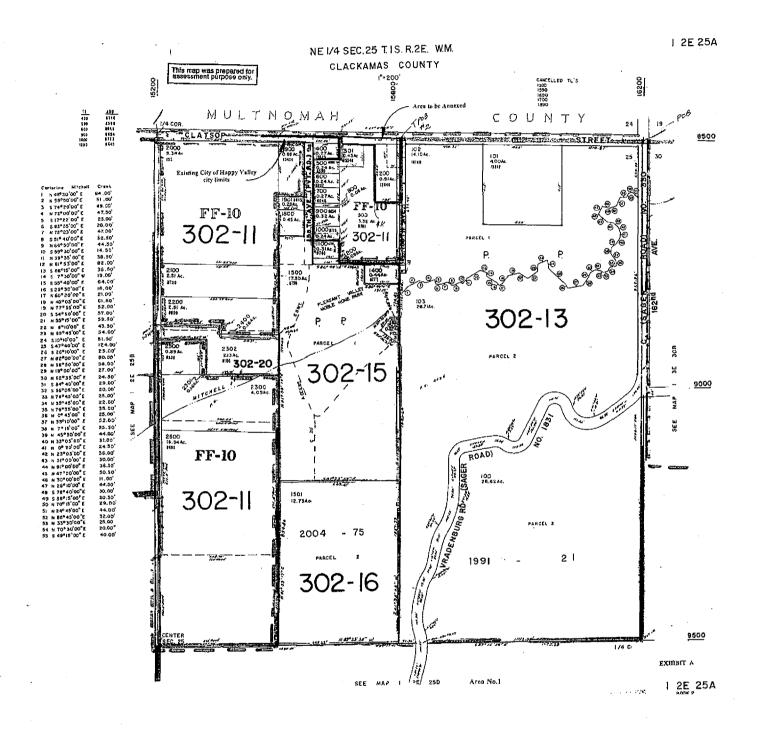
· , ,

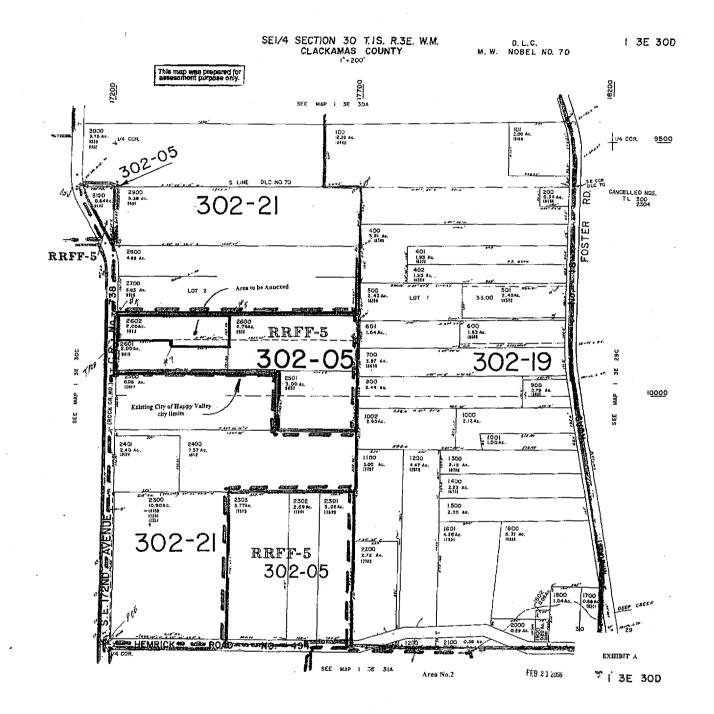
i

A tract of land situated in Section 34, T1S, R2E. W.M. Clackamas County Oregon & more particularly described as follows:

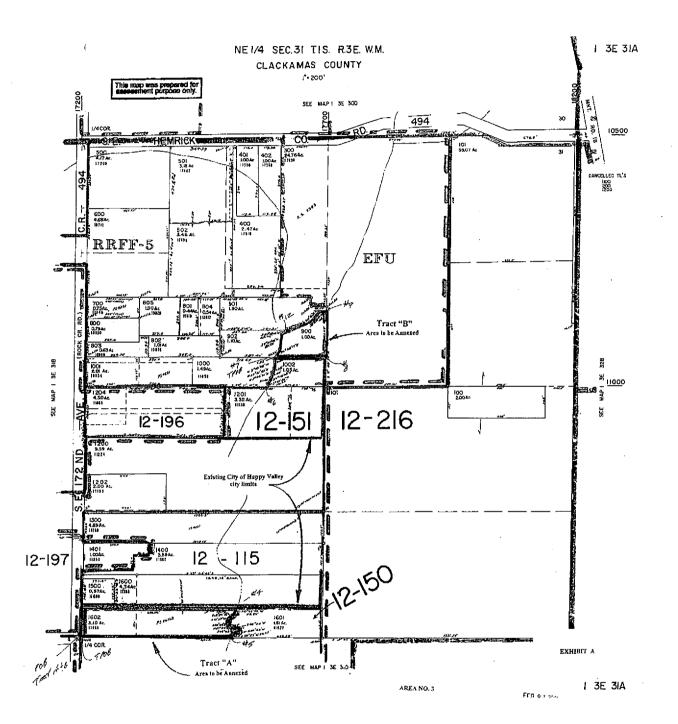
Beginning at the northeast corner of Tract "A" of Southern Lites, Plat no. 2365, said corner being on the existing city limits of the City of Happy Valley;

- 1. Thence North 0⁰ 26' East, along said city limits, 331.21 feet to the south line of William Otty Rd. (a 45 foot R/W);
- Thence North 89⁰ 20' 15" West, along said city limits & south line, 1092 feet more or less to the point of intersection with the east line of S.E. Valley View Terrace (a 50 foot R/W);
- 3. Thence (leaving said city limits) South 6⁰ 56' 20" West, along said east line, 290.10 feet;
- Thence South 87⁰ 09' 25" East, along the north lines of Partition Plat no. 2005-106, Partition Plat no. 2002-105, Robinson's Cascade & said Southern Lites, 1126.39 feet to the point of beginning.



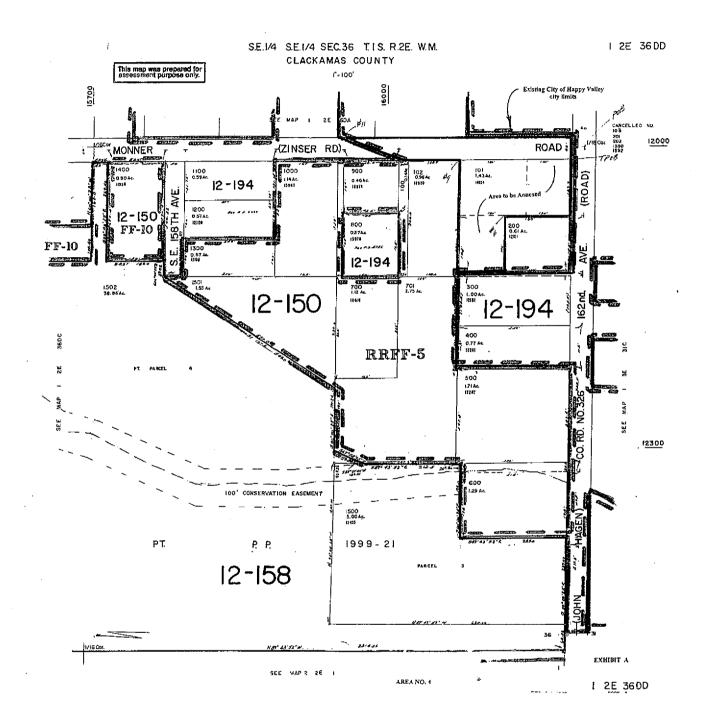


Ş

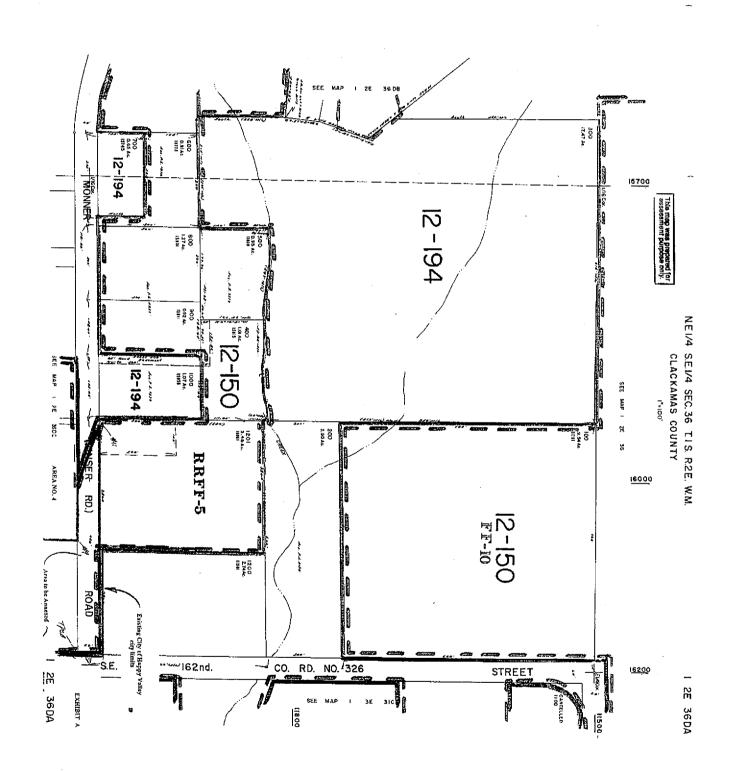


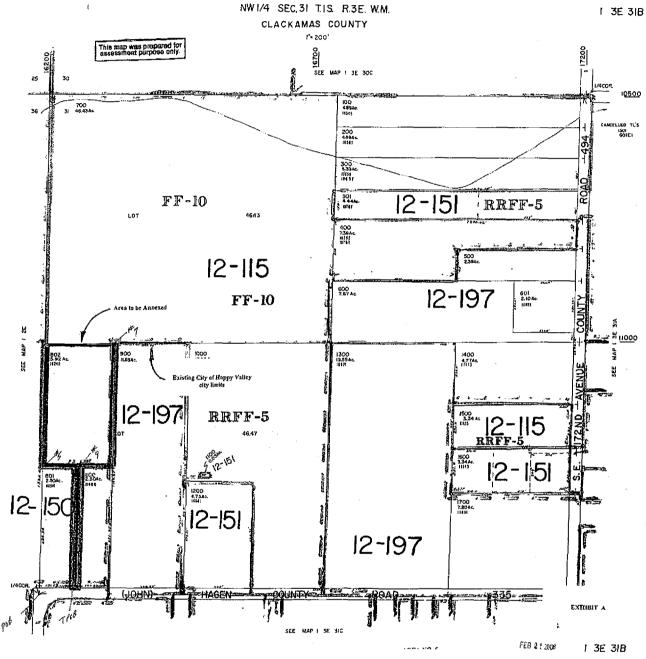
Ĺ

ţ

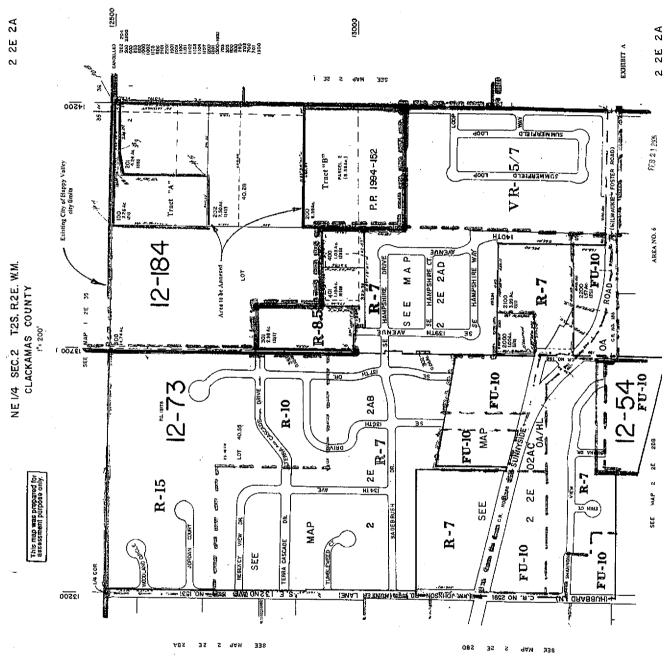


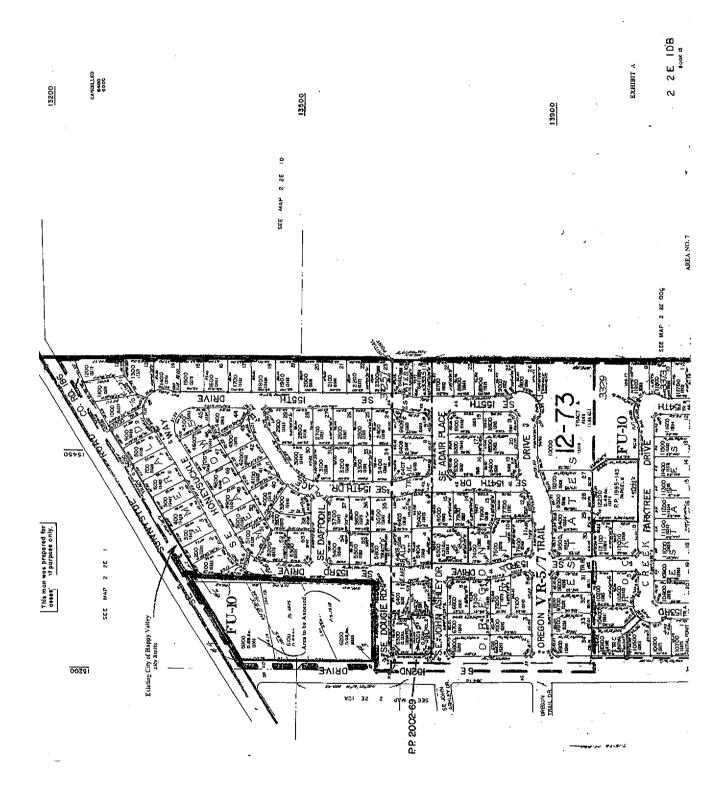
ţ

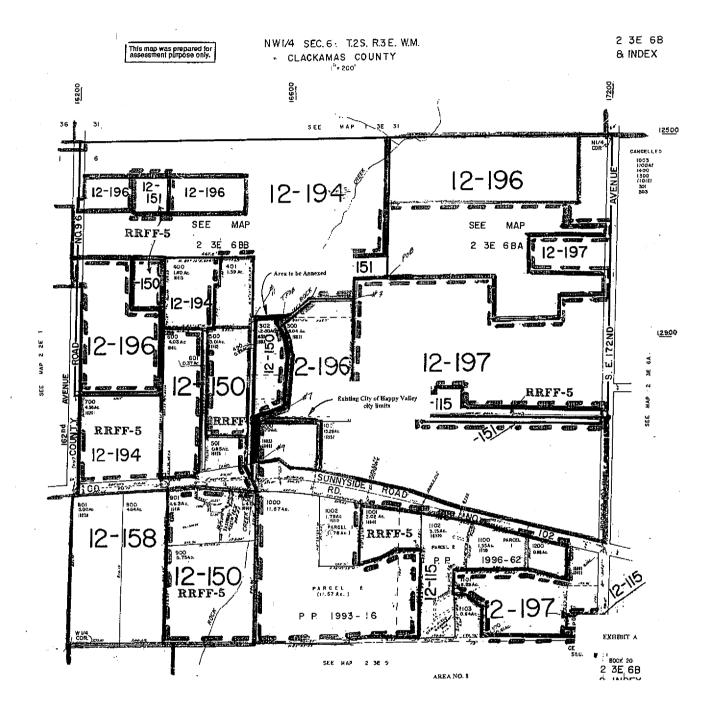


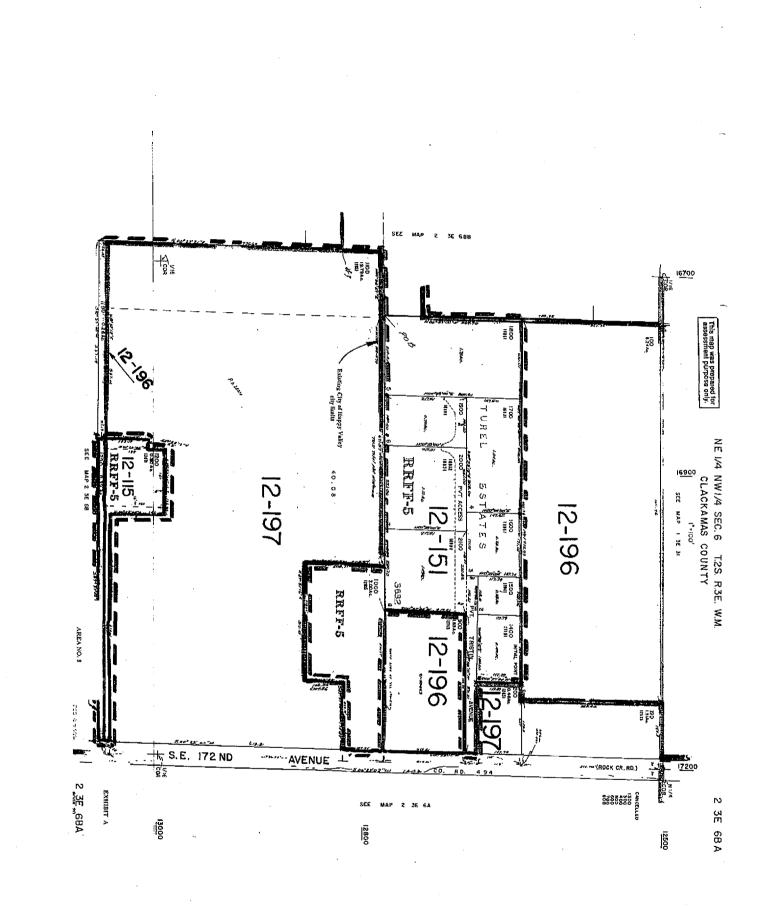


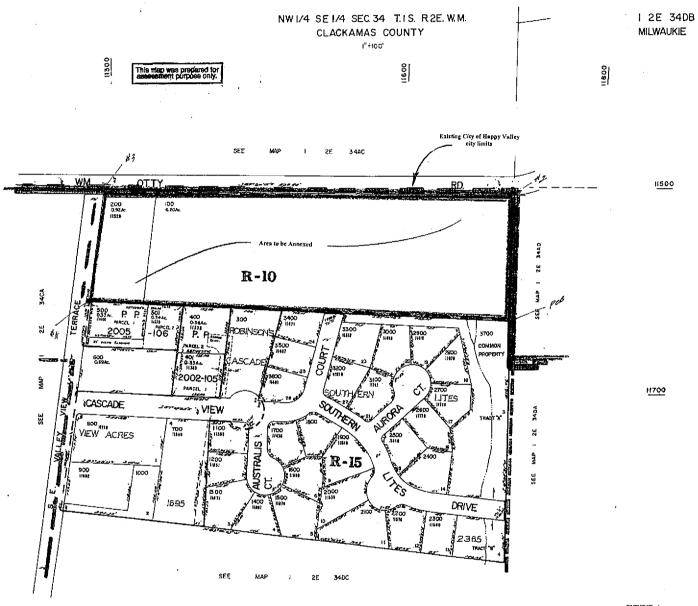
t





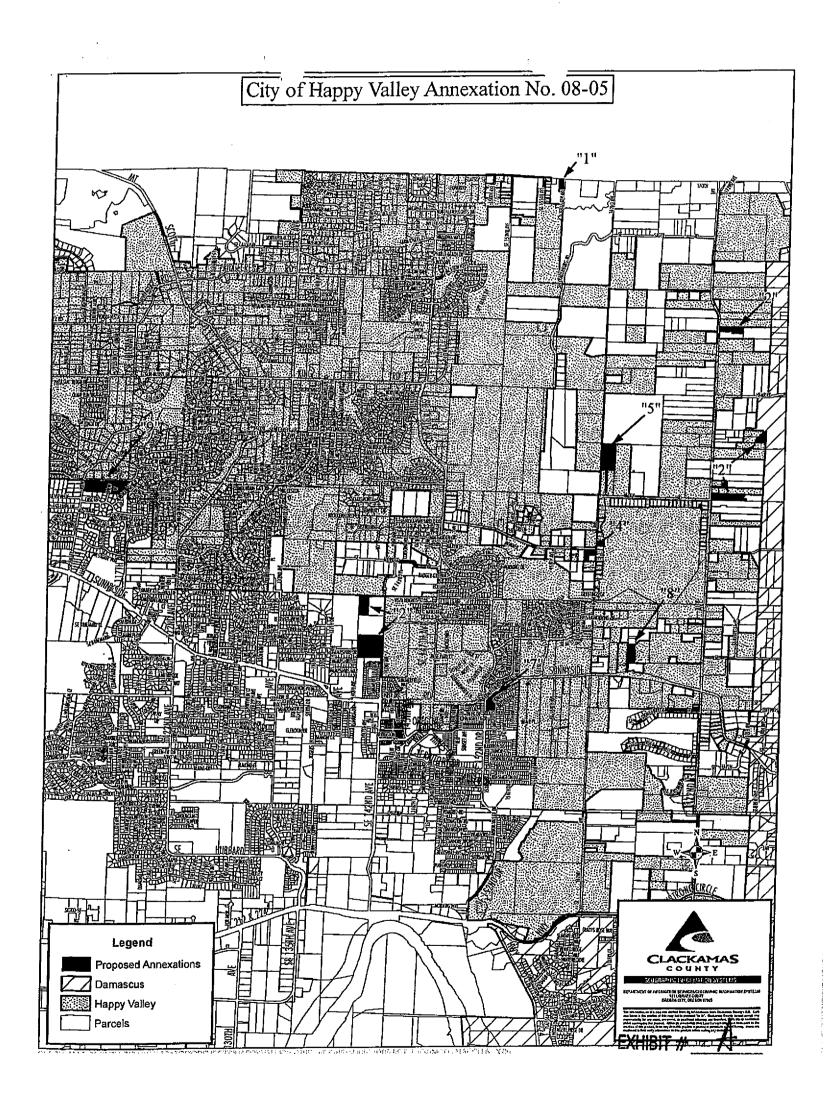






.

EXHIBIT A



AREA 1:

Consists of one tax lot on Clatsop Street adjacent to SE 156th Avenue. It is located on county assessor's map 12E25A.

AREA 2:

Consists of one tax lot on the east side of SE 172nd Avenue approximately 1600 feet north of Hemrick Road. It is located on county assessor's map 13E30D.

AREA 3:

Consists of two tax lots on the east side of SE 172nd Avenue. One tax lot is at the intersection with Hagen Road, while the second tax lot is approximately 1600 feet north of Hagen Road and 1100 feet east of SE 172nd Avenue. Both tax lots are located on county assessor's map 13E31A.

AREA 4:

Consists to one tax lot, located at the intersection of SE 162nd Avenue and Monner Road. It is located on county assessor's map 12E36DD.

AREA 5:

Consists of one tax lot located approximately 700 feet north of the intersections of SE 162nd Avenue and Hagen Road. It is located on county assessor's map 13E31B.

AREA 6:

Consists to two tax lots located south, off the end of SE 143rd Place, which is south of SE Aldridge Road. Both tax lots are located on county assessor's map 22E02A.

AREA 7:

Consists of three tax lots on the southeast corner of SE 152nd Drive and its intersection with SE Sunnyside Road. All three tax lots are located on county assessor's map 22E01DB.

AREA 8:

Consists of one tax lot located on the north side of SE Sunnyside Road, approximately 1000 feet east of SE 162nd Avenue. It is located on county assessor's map 23E06B.

AREA 9:

Consists of two tax lots, located on the south side of SE William Otty Road at its intersection with SE Valley View Terrace. Both tax lots are located on county assessor's map 12E34DB.

EXHIBIT # <u>A</u>



CITY[•] F HAPPY VALLEY 12915 SE King Road Portland, OR 97236 Phone: 503-760-3325 PETITION TO ANNEX

To the City Council of the City of Happy Valley, Oregon

I (we), the undersigned owner(s) of the property described below and/or elector(s) residing at the location below described, hereby petition and give consent to, annexation of said property to the City of Happy Valley.

15646	fe c	LATSOP	SF.	PORTIAND, OR.	
Street Address of	Property (if	address has been ass	signed)	st of the willamen	6
Partof section :	15 TOWN	ship / south)	Kange 2Ea.	st of the willamen	te presiden.
Legal Description	(Subdivisio	on Name, Lot nun	nber(s))	NERRERON	
in the cou	54 of	0200	and grant	y cr com	

SIGNATURE(S) OF LEGAL OWNER(S) AND/OR REGISTERED VOTER(S)

Portland OR 97266 Mailing Address Same City, State and Zip Code	. 1 1	the as	ssessor's n be submit	tion and a copy of hap of the property ted with this
9951 SE EastView DR Street Address	_52		146778	Work Phone
Other Authorized Signature	Owner Init		Voter Initial	Date
Signature Signature	Owner In	tial	M Voter Initial	10.18-05 Date
lete F	P.F. Owner Ini	itial	Voter Initial	10/18/05 Date

We, the owner(s) of the property described above and/or elector(s) residing on said property understand the annexation process can take more than a year. Therefore, we agree to waive the one-year time limitation on this consent established by ORS 222.173, and further agree that this contract shall be effective

Indefinitely, or until 10/18/05 10-18-05 Date Date Signature Signature

S:\Planning\Plan Forms\Land Use Apps\Planning Apps\Annexation\Petition to annex.doc

EXHIBIT # ___

	CITY OF HAPPY VALLEY 12915 SE King Road
	Portland, OR 97236 Phone: 503-760-3325
	PETITION TO ANNEX
To the City Council of the City of Happy	Valley, Oregon
I (we), the undersigned owner(s) of the particular residing at the location below described, is of said property to the City of Happy Val	v Valley, Oregon roperty described below and/or elector(s), hereby petition and give consent to, annexation, ley. r the following described property:
The consent for annexation is fo	or the following described property:
Street Address of Property (if addre <u>CREEKSTONE</u> Legal Description (Subdivision Na	ATES LOT# 1-27
<u>TAX LOTS 100 + 200 OF M</u> Tax Map and Tax Lot Number	AD 1 ZE 340B, WM
SPA EF	5 755 2/27/06
Signature Juson Suse President Internet Signature Owner	Initial Voter Initial Date Initial Voter Initial Date Initial Voter Initial Date
President Ente	Initial Voter Initial Date
Signature Owner Other Authorized Signature Owner	Initial Voter Initial Date
Signature Owner Other Authorized Signature Owner	Egrify Development Group Initial Voter Initial Date Initial Voter Initial Date Mome Phone 503-629-0455 Work Phone Work Phone A legal description and a copy of
Signature Owner Other Authorized Signature Owner 16505 NW Bethany OT Street Address Suitet # Ko SAME AG ABOUE	Initial Voter Initial Date Initial Voter Initial Date Home Phone Work Phone
Signature Other Authorized Signature Other Authorized Signature 16505 NW Bethan OT Street Address Street	EgrifyDevelopmentGroupInitialVoter InitialDateInitialVoter InitialDate $503-629-0955$ Home PhoneWork PhoneA legal description and a copy of the assessor's map of the property must be submitted with this petition.Wor elector(s) residing on said property understand the fore, we agree to waive the one-year time limitation
Signature Owner Other Authorized Signature Owner 16505 UW Bethany OT Street Address Suitetto SAME AS Address Suitetto SAME AS Street Address Suitetto SAME AS Street Address Suitetto SAME AS Street Address Suitetto SAME AS Aboue City, State and Zip Code We, the owner(s) of the property described above and annexation process can take more than a year. Therefore this consent established by ORS 222.173, and furthered stables about the stablished by ORS 222.173.	EgrifyDevelopmentGroupInitialVoter InitialDateInitialVoter InitialDate $503-629-0955$ Home PhoneWork PhoneA legal description and a copy of the assessor's map of the property must be submitted with this petition.Wor elector(s) residing on said property understand the fore, we agree to waive the one-year time limitation
Signature Owner Other Authorized Signature Owner 16505 UW Bethan OT Street Address Street Address Street Mailing Address Beavenber OF 97006 City, State and Zip Code We, the owner(s) of the property described above and annexation process can take more than a year. Therefore on this consent established by ORS 222.173, and furth Indefinitely, or until 6/1/06. 2/27/06	Initial Development Group Initial Voter Initial Date Home $\underline{SO2 - 629 - 0453}$ Home Phone Work Phone A legal description and a copy of the assessor's map of the property must be submitted with this petition. Wor elector(s) residing on said property understand the fore, we agree to waive the one-year time limitation her agree that this contract shall be effective Signature Date

and a later of the	PETITION TO AP'NEX
2	CITY OF HAPPY VALLEY
,	
	To the City Council of the City of Happy Valley, Oregon
	I (we), the undersigned owner(s) of the property described below and/or elector(s) residing at the location below described, hereby petition and give consent to, annexation of said property to the City of Happy Valley.
	The consent for annexation is for the following described property:
•	Street Address of Property (If address has been assigned)
	Legal Description (12851512E36DD00101 UNRUH MARION E & ANN M 16024 SE MONNER RD PORTLAND, OR 97236
	Tax Map and Tax Lot Number
	Signature(s) of Legal Owner(s) and/or Registered Voter(s)
	Marion E Unruch men 4/30/2005
	Marion E Unruch men 4/30/2005 Signature Owner Initial Voter Initial Date
	Marion E Unruch men 4/30/2005
	Marion E Unrich nie men 4/30/2005 Signature Owner Initial Voter Initial Date Date
S	Marion E Unruch nuce men 4/30/2005 Signature Owner Initial Voter Initial Date Date Multiplication Owner Initial One 5-27-2005 Owner Initial Voter Initial Date
S	Marion E Unrich nie men 4/30/2005 Signature Owner Initial Voter Initial Date Date
	Marion E Unrech men <u>Mene 4/30/2005</u> Signature Owner Initial Ovter Initial Date Date Multiplicature Owner Initial Ovter Initial Date
	Marion E Unruch nuce men 4/30/2005 Signature Owner Initial Voter Initial Date Date Multiplication Owner Initial One 5-27-2005 Owner Initial Voter Initial Date
	Marion E Unrich men Mar 4/30/2005 Signature Owner Initial Voter Initial Date Signature Owner Initial Over Initial Date Other Authorized Signature Owner Initial Voter Initial Date 16024 S.E. Monner III 503-658-8441 Ireet Address Home Phone Work Phone
	Marion E Umruch men 4/30/2005 Signature Owner Initial Voter Initial Date Muthorized Signature Owner Initial Owner Initial Date Other Authorized Signature Owner Initial Voter Initial Date IGD24 S.E. Monmer Rl 503-658-8441 Home Phone Work Phone alling Address A legal description of the property
	Marion E Umruch men 4/30/2005 Signature Owner Initial Voter Initial Date Muthorized Signature Owner Initial Owner Initial Date Other Authorized Signature Owner Initial Voter Initial Date IGD24 S.E. Monmer Rl 503-658-8441 Home Phone Work Phone alling Address A legal description of the property
	Marion E Umruch men 4/30/2005 Signature Owner Initial Voter Initial Date Muthorized Signature Owner Initial Owner Initial Date Other Authorized Signature Owner Initial Voter Initial Date IGD24 S.E. Monmer Rl 503-658-8441 Home Phone Work Phone alling Address A legal description of the property
	Marion E Umruch men 4/30/2005 Signature Owner Initial Voter Initial Date Muthorized Signature Owner Initial Owner Initial Date Other Authorized Signature Owner Initial Voter Initial Date IGD24 S.E. Monmer Rl 503-658-8441 Home Phone Work Phone alling Address A legal description of the property
	Marion E Unruch men men <u>4/30/2005</u> Signature Owner Initial Voter Initial Date Duth I Duth <u>Duth</u> <u>5-271-2005</u> Owner Initial <u>Voter Initial</u> <u>Date</u> Owner Initial <u>Voter Initial</u> <u>Date</u> <u>16024 S.E. Monner III 503-658-8441</u> Home Phone Work Phone alling Address <u>16024 OL 97236</u> A legal description of the property must be submitted with this petition.
	Marion E Umruch men 4/30/2005 Signature Owner Initial Voter Initial Date Muthorized Signature Owner Initial Owner Initial Date Other Authorized Signature Owner Initial Voter Initial Date IGD24 S.E. Monmer Rl 503-658-8441 Home Phone Work Phone alling Address A legal description of the property

	CITY FHAPPY VALLEY 12915 SE King Road Portland, OR 97236 Phone: 503-760-3325 PETITION TO ANNEX
To the City Council of the City of Happy I (we), the undersigned owner(s) of the pr residing at the location below described, l of said property to the City of Happy Vall	PETITION TO ANNEX
The consent for annexation is for <u> <u> <u> </u> <u> </u></u></u>	FID AVENUE
Legal Description (Subdivision Na <u> 13E 30 D</u> Tax Map and Tax Lot Number	time, Lot number(s)) TL 2602
Signature Owner Signature Owner	Initial Voter Initial Date $\frac{11/18/05}{11/18/05}$
	· · · ·
	11-563-5658 503-823-0660
97 Street Address <u>PO BOX 553</u> Mailing Address <u>PORTLAND OR 97207</u> City, State and Zip Code We, the owner(s) of the property described above and annexation process can take more than a year. There on this consent established by ORS 222.173, and furth X Indefinitely, or until <u>Mamma Construction</u> <u>TILMOS</u>	Home Phone 503-823-0660 Home Phone Work Phone A legal description and a copy of the assessor's map of the property must be submitted with this petition. d/or elector(s) residing on said property understand the fore, we agree to waive the one-year time limitation her agree that this contract shall be effective
97 Street Address <u>PO BOX 553</u> Mailing Address <u>PORTLAND OR 97207</u> City, State and Zip Code We, the owner(s) of the property described above and annexation process can take more than a year. There on this consent established by ORS 222.173, and further	Home Phone 503-823-0660 Home Phone Work Phone A legal description and a copy of the assessor's map of the property must be submitted with this petition. Mor elector(s) residing on said property understand the fore, we agree to waive the one-year time limitation her agree that this contract shall be effective $- \underbrace{Jegge Mage Mills/05}_{Date}$



CITY O. HAPPY VALLEY 12915 SE King Road Portland, OR 97236 Phone: 503-760-3325 PETITION TO ANNEX

To the City Council of the City of Happy Valley, Oregon

I (we), the undersigned owner(s) of the property described below and/or elector(s) residing at the location below described, hereby petition and give consent to, annexation of said property to the City of Happy Valley.

The consent for annexation is	for the following d	escribed prope	erty:
11050 SE 175	AVE.	BORING	97009
Street Address of Property (if ad			· · · · · · · · · · · · · · · · · · ·
Legal Description (Subdivision	Name, Lot number(s))	
13E BIA T.L.	-		
Tax Map and Tax Lot Number	100		
		<u> </u>	
SIGNATURE(S) OF LEGAL OWNE	R(S) AND/OR REC	SISTERED VO	DTER(S)
James Jranni	22	ali	3/22
Addition of the second	mer Initial Voter Init	al Date	
Mary Lear Annie m	R.J.	2/13	104
Signature	ner Initial Voter Initi	al Date	· · ·
· · · · · · · · · · · · · · · · · · ·			
	ner Initial Voter Initia		290 EIDE
11050 SE 172 PAVE	03-658-81 Home Phone	Work Phon	<u>-200-0</u> 120
SAME.	A legal desci	intion and a	copy of
Mailing Address	the assessor'	-	
BORING OR 47007	must be subr	nitted with t	his
City, State and Zip Code	petition.		
We, the owner(s) of the property described above a annexation process can take more than a year. The			
on this consent established by ORS 222.173, and find finitely, or until		ract shall be effec	tive
Signature Date	a Diset	22.	7 12 11
Signature Date	<u>I IIII Ka</u> Signature	Da	<u>2-13</u> -0p te
S:\Planning\Plan Forms\Land Use Apps\Planning Apps\A	Annexation\Petition to annex	c.doc	RECEIVED BY
	EXHIBIT #		FEB 1 3 2006



CITY OF HAPPY VALLEY 12915 SE King Road Portland, OR 97236 Phone: 503-760-3325 PETITION TO ANNEX

To the City Council of the City of Happy Valley, Oregon

I (we), the undersigned owner(s) of the property described below and/or elector(s) residing at the location below described, hereby petition and give consent to, annexation of said property to the City of Happy Valley.

	on is for the following described property:
	172nd Ave Portland OR 97009
Street Address of Property	(if address has been assigned)
$\frac{73 - 377}{1 egal Description (Subdivi$	ision Name, Lot number(s))
Legar Description (Subdivi	Ston Ivanc, Lot number(S))
Tax Map and Tax Lot Num	lber
SIGNATURE(S) OF LEGAL OY	VNER(S) AND/OR REGISTERED VOTER(S)
Sepond Tevs M	1'ST ST 11-8-05
Signature /	$\frac{1}{\frac{ST}{\text{Owner Initial}}} \frac{ST}{\text{Voter Initial}} \frac{11 - 8 - 0.8}{\text{Date}}$
Possil'2	RT RT 11-8-05
Signature	Owner Initial Voter Initial Date
2	
Other Authorized Signature	Owner Initial Voter Initial Date
344 NE 192mg AV.	e 503-492-8741
Street Address	Home Phone Work Phone
	A legal description and a copy of
Mailing Address	the assessor's man of the property
Portland OR 972	$\frac{30}{100}$ must be submitted with this
City, State and Zip Code	petition.
	above and/or elector(s) residing on said property understand the
annexation process can take more than a ver	ar. Therefore, we agree to waive the one-year time limitation , and further agree that this contract shall be effective
on this consent established by ORS 222.173 Indefinitely, or until	CP.
on this consent established by ORS 222.173	05 PT2 11-8-05 pff.
on this consent established by ORS 222.173 Indefinitely, or until	Signature Date
on this consent established by ORS 222.173 Indefinitely, or until Server Tevs Ju-B	Signature Date
on this consent established by ORS 222.173, Indefinitely, or until <u>Server Tevs</u> <u>U-B</u> Signature <u>Date</u>	Signature Date
on this consent established by ORS 222.173, Indefinitely, or until <u>Server Tevs</u> <u>U-B</u> Signature <u>Date</u>	Roselia Teus

 •

CITY HAPPY VALLEY
12915 SE King Road
Portland, OR 97236
Phone: 503 75 6 8325 1 1 5 5 5 5 5 5 5 5 5 5 5 5 5 5 5 5 5
Phone: 50375673151160 BY
NOV 1 4 2005

To the City Council of the City of Happy Valley, Oregon

CITY OF HAPPY VALLEY

I (we), the undersigned owner(s) of the property described below and/or elector(s) residing at the location below described, hereby petition and give consent to, annexation of said property to the City of Happy Valley.

The consent for annexation is for the following descr	ribed property:	
<u>111240 GE LAGEN RD.</u> Street Address of Property (if address has been assigned)	Boring	9700
Street Address of Property (if address has been assigned)	j	/
Legal Description (Subdivision Name, Lot number(s))		
13E31B 00802	·····	
Tax Map and Tax Lot Number		

SIGNATURE(S) OF LEGAL OWNER(S) AND/OR REGISTERED VOTER(S)

<u>Sume</u> Mailing Address City, State and Zip Code	the mus	assessor's n	tion and a copy of ap of the property ted with this
Street Address	Home	Phone	Work Phone
Other Authorized Signature	Owner Initial	Voter Initial	Date
EMSTINE JAWLOV Signature	Owner Initial	Voter Initial	11/14/05 Date
Signature	Ówner Initial	$-\frac{\langle PR \rangle}{\text{Voter Initial}}$	

Signature	Date	Signature	Date



S:\Planning\Plan Forms\Land Use Apps\Planning Apps\Annexation\Petition to annex.doc

EXHIBIT #

	RECEIVED BY	· ,
	NOV 2 CITY OF HAPPY VALLEY CITY OF HAPPY VALLEY CITY OF HAPPY VALLEY Portland, OR 97236 Phone: 503-760-3325 PETITION TO ANN EX	
	To the City Council of the City of Happy Valley, Oregon	
·	I (we), the undersigned owner(s) of the property described below and/or elector(s) residing at the location below described, hereby petition and give consent to, annexation of said property to the City of Happy Valley.	
	The consent for annexation is for the following described property:	
	13588 SE 152nd Drive, Clackamas, Oregon 97015	
	Street Address of Property (if address has been assigned) See attached description	
	Legal Description (Subdivision Name, Lot number(s))	
	22E01DB06200, 6100, 5900	
•	Tax Map and Tax Lot Number	
	SIGNATURE(S) OF LEGAL OWNER(S) AND/OR REGISTERED VOTER(S)	
	Signature Ida Langston Owner Initial Voter Initial Date	
	Significe Ralph Langston Owner Initial Voter Ibitial Date	
	Signifure Ralph Längstöhn Owner Initial Mail Mail Mail Mail Signifure Ralph Längstöhn Owner Initial Voter Ibitial Date Signifure Ida Langston Owner Initial Voter Initial Date Other Authorized Signature Owner Initial Voter Initial Date 13588 SE 152nd Drive (503) 653-4771 (503) 658-4549	
	Signifure Ralph Längstöhn Owner Initial Mail Mail Mail Signature Ida Langston Owner Initial Owner Initial Image: Construction of the state of	
) 	Signifure Ralph Längstöhn Owner Initial Mail Mail Mail Mail Signifure Ralph Längstöhn Owner Initial Voter Ibitial Date Signifure Ida Langston Owner Initial Voter Initial Date Other Authorized Signature Owner Initial Voter Initial Date 13588 SE 152nd Drive (503) 653-4771 (503) 658-4549	
	Signature Ralph Längstohn Owner Initial Voter Ibitial Date Signature Ida Langston Owner Initial Owner Initial II///05 Other Authorized Signature Owner Initial Voter Initial Date 13588 SE 152nd Drive (503) 653-4771 (503) 658-4549 13588 SE 152nd Drive Home Phone Work Phone 13588 SE 152nd Drive A legal description and a copy of	
	Significitie All and a store Significitie Ralph Längston Significitie Ralph Längston Significitie Image and a store Other Authorized Signature Owner Initial Voter Initial Date 13588 SE 152nd Drive Mailing Address Home Phone I3588 SE 152nd Drive Mailing Address A legal description and a copy of the assessor's map of the property must be submitted with this petition. We, the owner(s) of the property described above and/or elector(s) residing on said property understand the annexation process can take more than a year. Therefore, we agree to waive the one-year time limitation on this consent established by ORS 222.173, and further agree that this contract shall be effective	
	Signifure Ralph Längstöh Owner Initial Voter Initial Date Signifure Ida Langston Owner Initial Voter Initial Date Other Authorized Signature Owner Initial Voter Initial Date Other Authorized Signature Owner Initial Voter Initial Date Other Authorized Signature Owner Initial Voter Initial Date 13588 SE 152nd Drive (503) 653-4771 (503) 658-4549 Street Address Home Phone Work Phone 13588 SE 152nd Drive A legal description and a copy of the assessor's map of the property must be submitted with this petition. Clackamas, Oregon 97015 must be submitted with this petition. We, the owner(s) of the property described above and/or elector(s) residing on said property understand the annexation process can take more than a year. Therefore, we agree to waive the one-year time limitation	
ي چ	Alpha Andrew Alpha Andrew Alpha Andrew Alpha Andrew Alpha Andrew Signature Ralph Längston Owner Initial Voter Initial Date Signature Ida Langston Owner Initial Voter Initial Date Other Authorized Signature Owner Initial Voter Initial Date Other Authorized Signature Owner Initial Voter Initial Date 13588 SE 152nd Drive (503) 653-4771 (503) 658-4549 Street Address Home Phone Work Phone 13588 SE 152nd Drive A legal description and a copy of the assessor's map of the property must be submitted with this petition. We, the owner(s) of the property described above and/or elector(s) residing on said property understand the anexation process can take more than a year. Therefore, we agree to waive the one-year time limitation on this consent established by ORS 222.173, and further agree that this contract shall be effective xx Indefinitely, or until We And Wordw 11.1.6 Maddate Andrew	

.

-1 -1 -2-

t



CITY OF APPY VALLEY 12915 SE King Road Portland, OR 97236 Phone: 503-760-3325 PETITION TO ANNEX

EXHIBIT # ____

Л

To the City Council of the City of Happy Valley, Oregon

I (we), the undersigned owner(s) of the property described below and/or elector(s) residing at the location below described, hereby petition and give consent to, annexation of said property to the City of Happy Valley.

Street Address	of Property (if address has been ass	signed)
Legal Descripti	on (Subdivision Name, Lot nun	aber(s))
27 F 02 A	00200	

SIGNATURE(S) OF LEGAL OWNER(S) AND/OR REGISTERED VOTER(S)

Malla G Haran- Signature	<u>M</u> K Owner Initial	$-\frac{\mathcal{M}}{\text{Voter Initial}}$	
K Henrin 5 Krancon_ Signature	<u> - <</u> Owner Initial	$- \frac{H}{\text{Voter Initial}}$	_ <u>11/29/05</u>
Other Authorized Signature 10800 SE 129 the Ave Street Address	Owner Initial 503.698 Home	Voter Initial	<u> 29/05</u> Date 5D3. 698. 6012 Work Phone
Mailing Address Pov Hund, OR 97236 City, State and Zip Code	the mu	assessor's	otion and a copy of map of the property tted with this
We, the owner(s) of the property described a approximation process can take more than a year			

on this consent established by ORS 222.173, and further agree that this contract shall be effective \underline{X} Indefinitely, or until

= eren 11/23/05 Maura C. Kor 29/05 Signature Date Signature Date

S:\Planning\Plan Forms\Land Use Apps\Planning Apps\Annexation\Petition to annex.doc



CITY OF APPY VALLEY
12915 SE King Road
Portland, OR 97236
Phone: 503-760-3325
PETITION TO ANNEX
neurivene

To the City Council of the City of Happy Valley, Oregon

JAN 2 5 2006

I (we), the undersigned owner(s) of the property described below and/or elector(s)TY OF HAPPY VALLEY residing at the location below described, hereby petition and give consent to, annexation of said property to the City of Happy Valley.

The consent for annexation is for	r the following described property:
12145 SE 14	13rd Place
Street Address of Property (if addre.	
Legal Description (Subdivision Na	me, Lot number(s))
22FU2A 001	. ,
Tax Map and Tax Lot Number	
SIGNATURE(S) OF LEGAL OWNER(S) AND/OR REGISTERED VOTER(S)
· Hannie a Walf K	$\frac{1}{\text{Initial Voter Initial Date}} \frac{\chi 1/24/06}{\text{Date}}$
	2
X Signature X H	Initial Voter Initial Date
Other Authorized Signature Owner	
x 12145 SE143 ²⁴ p/ 57 Street Address	13-558-0424 5D3-788-6400 Home Phone Work Phone
in the states of	A legal description and a copy of
Mailing Address	
Mailing Address K <u>Doctland</u> DR 97236 City, State and Zip Code	must be submitted with this
We, the owner(s) of the property described above and annexation process can take more than a year. Theref	fore, we agree to waive the one-year time limitation
on this consent established by ORS 222.173, and furth	her agree that this contract shall be effective
Laurio Middl	x/ 1/104 1/24/06
Signature Date	Signature Date

Date Signature Signature S:\Planning\Plan Forms\Land Use Apps\Planning Apps\Annexation\Petition to annex.doc

C EXHIBIT #

NAINI- NE-NT



CITY CF HAPPY VALLEY 12915 SE King Road Portland, OR 97236 Phone: 503-760-3325 PETITION TO ANNEX

To the City Council of the City of Happy Valley, Oregon

JAN 0 5 2008

1.1

Water and the Water and

I (we), the undersigned owner(s) of the property described below and/or elector(s) which we have a walk of residing at the location below described, hereby petition and give consent to, annexation where a value of said property to the City of Happy Valley.

	xation is for the following described property:
16519,16521	SE Sunnysile Rd. erty (if address has been assigned)
Street Address of Prope	erty (if address has been assigned)
Sect Ob Township 28	Parge 3E Quarter B Tax Lots 301, 302, 301
Legal Description (Sub	Parge 3E Quarter B Tax Lots 301, 302, 300 division Name, Lot number(s))
12-150	
Tax Map and Tax Lot N	Jumber

SIGNATURE(S) OF LEGAL OWNER(S) AND/OR REGISTERED VOTER(S)

Signature Signature Signature	Owner Owner	}	Voter Initial	<u>10/10/05</u> Date
	U viller i		, order manual	
Other Authorized Signature	Owner I	nitial	Voter Initial	Date
16521 SE Sunnyside Rd. Street Address	<u>503-658-759 </u> Home Phone			Same Work Phone
16521 SE Sunnyside Kd. Mailing Address Clackamas, OR 97015		the : mus	assessor's m t be submit	ion and a copy of ap of the property ted with this
City, State and Zip Code		petit	tion.	

We, the owner(s) of the property described above and/or elector(s) residing on said property understand the annexation process can take more than a year. Therefore, we agree to waive the one-year time limitation on this consent established by ORS 222.173, and further agree that this contract shall be effective $\frac{1}{2}$ Indefinitely, or until

<u>10/10/2</u> Signature Date

Date Signature

S:\Planning\Plan Forms\Land Use Apps\Planning Apps\Annexation\Petition to annex.doc

EXHIBIT #

Ą EXHIBIT # _

÷

ANN-08-05

EXPEDITED

	A	В	C	D	E	F	G
1	—	Map/Tax Lot	Area #	Property Owner	Mailing Add	Site Address	Acreage
2	1	12E25A 00200	· · · ·	1 Fora, Petru	9951 SE Eastview Drive, PDX 97266	15646 SE Clatsop Street, PDX 97236	0.91
3	2	12E36DD00101		4 Unruh, Marion & Ann	16024 SE Monner Rd, Portland, 97236	same	1.41
4	3	13E30D 02602		2 Pasia Lee & Teng Cha	PO Box 553, Portland, OR 97207	9888 SE 172nd Avenue, Boring, 97009	2
5	4	13E31A 01602		3 Tevs, Sergey & Rosalie	11444 SE 172nd Ave, Boring, 97009	same	3.31
6	5	13E31B 00802		5 Lawlor, Rick & Kristine	16240 SE Hagen Road, Boring, 97009	same	5.8
7	6	22E01DB05900		7 Langston, Ralph & Ida	13588 SE 152nd Dr., Clackmas 97015	13504 SE 152nd Drive, Clackamas 97015	0.69
8	7	22E01DB06100		7 Langston, Ralph & Ida	13588 SE 152nd Dr., Clackmas 97015	13526 SE 152nd Drive, Clackamas, 97015	0.64
9	8	22E01DB06200		7 Langston, Ralph & Ida	13588 SE 152nd Dr., Clackmas 97015	13588 SE 152nd Drive, Clackamas, 97015	0.9
10	9	22E02A 00200		6 Karam, Moussa & Hanan	10800 SE 129th Avenue	no situs	8.59
11	10	23E06B 00302		8 Stricklin, Kenneth & Shaunda	16521 SE Sunnyside Rd, Clackamas 97015	same	2.5
12	11	22E02A 00100		6 Wolf, Alan and Laurie	12145 SE 143rd Pl., Portland, OR 97266	same	0.03
13	12	13E31A00900		3 Jianni, James Trustee	11050 SE 172nd Avenue, Boring, OR 97009	none	1.03
14	#	12E34DB00100		9 Integrity Development Grp	16505 NW Bethany Ct, Beaverton, OR 97006	11520 SE Valley View Terr., PDX 97236	1.03
15	14	12E34DB00200		9 Integrity Development Grp	16505 NW Bethany Ct, Beaverton, OR 97006	none	6.37
16	T						

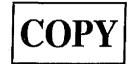
.

and a second second

S:\Planning\PIng Dev Rev\Dev Review\Annex\ANN-08-05\property owners spreadsheet 03/28/2006

,

HAPPY VALLEY, OREGON Resolution No. 5-13



A RESOLUTION OF THE CITY OF HAPPY VALLEY, OREGON ESTABLISHING AN EXPEDITED DECISION PROCESS FOR ANNEXATIONS PURSUANT TO METRO CODE CHAPTER 3.09.045.

WHEREAS, Metro Code Chapter 3.09.045 authorizes cities to establish an expedited decision process for annexations that are supported by the written consent of at least 100 percent of the property owners and 50 percent of the electors of the proposed annexation territory; and

WHEREAS, it is the current policy of the City of Happy Valley to only annex residential properties of consenting land owners; and

WHEREAS, the City wishes to have the option to annex territories pursuant to Metro Code Chapter 3.09.045; and

WHEREAS, there are no impediments to taking advantage of the expedited decision process in the City of Happy Valley Municipal Code.

NOW THEREFORE, BE IT RESOLVED BY THE CITY COUNCIL FOR THE CITY OF HAPPY VALLEY:

Section 1. The City shall, when it deems appropriate, conduct annexations pursuant to the expedited decision process outlined in Metro Code Chapter 3.09.045.

Section 2. The City reserves the right not to utilize the expedited decision process of Metro Code Chapter 3.09.045.

- // //
- || ||
- // //
- // //
- || ||

CITY OF HAPPY VALLEY RESOLUTION NO. 05-13

Section 4. This Resolution shall take effect immediately upon its adoption by the City Council and approval by the Mayor.



PASSED by City Council on this 7th day of June, 2005.

Approved by the Mayor on this 7th day of June, 2005.

Eugene Grant

Mayor

Atțest apapa -

Marylee Walden City Recorder

CITY OF HAPPY VALLEY **RESOLUTION NO. 05-13**

Mayor Hon. Eugene Grant

City Councilors CHUCK DALICH LORI DEREMER JONATHAN EDWARDS ROB WHEELER

City of Happy Valley

12915 SE KING ROAD, HAPPY VALLEY, OREGON 97236-6298 Telephone (503) 760-3325 ~ Fax (503) 760-9397 Web Site: www.ci.happy-valley.or.us

Affidavit of Mailing

State of Oregon

)1

)ss: City of Happy Valley

County of Clackamas)l

I, Jan Danielson, Administrative Assistant for the City of Happy Valley, hereby provide the following affidavit:

I certify that the following notice was mailed, a copy of which is attached hereto as Exhibit A, on the applicant identified as Pacific Landmark Development, and upon the owners of record of property on the most recent tax assessment roll where such property is located within 300 feet of the property which is the subject of the notice, by mailing to each person on Monday, March 20, 2006, contained in a sealed envelope, with postage paid, addressed to each such person at his/her mailing address. The names of the persons to whom notice was mailed is set forth on Exhibit B which is attached hereto. The mailing was deposited at the drop box located at 12915 SE King Road, Happy Valley, Oregon, 97236.

yan

Jan Danielson, Administrative Assistant

Subscribed and sworn before me this 20th day of March 2006.

Sisa Jamlyn

Notary Public for Oregon

.

My Commission Expires: 02.05.2010



Our Mission is **Our Community** Working with You to Preserve, Serve, and Enrich

CITY OF HAPPY VALLEY 12915 SE KING ROAD PORTLAND, OREGON 97236 (503) 760-3325 FAX: (503) 760-9397

NOTICE

NOTICE IS HEREBY GIVEN that the Happy Valley Planning Commission and City Council will consider an annexation of territory pursuant to the Expedited Decision process of Metro Code Chapter 3.09.045 in the City of Happy Valley Annex, 12915 SE King Road, in the City of Happy Valley, Oregon on the following dates/times:

Planning CommissionTuesday, April 11, 2006, 7:00 p.m.City CouncilTuesday, April 18, 2006, 7:00 p.m.

DOCKET <u>NUMBER</u> ANN-08-05

Annexation of approximately 27.81 acres of real property Location: see attached map Area #1: 12E25A TL 200; Area #2: 13E30D TL 2602; Area #3: 13E31A TL 900 and 1602: Area #4: 12E36DD TL 101; Area #5: 13E31B TL 802; Area #6: 22E02A TL 100 and 200; Area #7: 22E01DB TL 5900, 6100, and 6200; Area #8: 23E06B TL 302; Area #9: 12E34DB TL 100 and 200

The Planning Commission will make a recommendation to the City Council on annexation without a public hearing.

The City Council intends to decide on the annexation without a public hearing unless such a hearing is requested by a necessary party as that term is defined in Metro Code Chapter 3.09.020(j). The Council may approve or deny an annexation application in accordance with the applicable criteria of the City of Happy Valley Comprehensive Plan, and Articles 16.40.020, 16.40.030, 16.40.040, 16.40.041, 16.40.060, 16.12.070, of the City of Happy Valley Municipal Code, METRO code 3.09, and ORS 222.111, 222.125 and 222.170.

The decision will be made in accordance with the said criteria, and may be appealed to the Land Use Board of Appeals.

The decision-making criteria, application, and records concerning this matter are available at the City of Happy Valley City Hall at the above address during working hours (8:00 a.m. to 4:30 p.m. weekdays), please call for an appointment. For additional information, contact either Jason Tuck, Community Development Director, or Michael D. Walter, Planning Services Manager at the above address and phone number.

The meeting site is accessible to handicapped individuals. Assistance with communications (visual, hearing) must be requested 24 hours in advance by contacting Marylee Walden, City Recorder at the above phone number.

Jasen Tuck, Community Development Director

Exhibit A

ORDINANCE NO. 336 CITY OF HAPPY VALLEY

AN ORDINANCE ANNEXING TERRITORY INTO THE CITY OF HAPPY VALLEY, OREGON, WITHDRAWING SAID TERRITORY FROM THE CLACKAMAS COUNTY ENHANCED LAW ENFORCEMENT DISTRICT AND THE NORTH CLACKAMAS PARKS AND RECREATION DISTRICT AND DECLARING AN EMERGENCY

WHEREAS, pursuant to ORS 222.125 the City of Happy Valley received petitions signed by 100% of the owners of 100% of the properties with 100% of the assessed value of territory requesting annexation (File No. ANN-08-05); and

WHEREAS, the proposed annexation territory consists of 14 tax lots totaling 38.06 acres adjacent to existing City boundaries; and

WHEREAS, the City provided notice that the Planning Commission and City Council would consider the annexation petitions, consistent with the applicable notice requirements of (1) applicable provisions of Metro Code Chapter 3.09, (2) Section 2(d) of the Urban Growth Management Agreement dated June 19, 2001, and (3) applicable state law requirements; and

WHEREAS, the City has adopted an expedited decision process for annexations consistent with Metro Code Chapter 3.09.045; and

WHEREAS, the Planning Commission considered the proposed annexation at its regularly scheduled meeting of April 11, 2006 and recommended that the City Council approve the annexation; and

WHEREAS, the City Council considered the proposed annexation at its regularly scheduled City Council meeting on May 16, 2006, under the applicable provisions of Chapter 3.09 of the Metro Code, the Happy Valley Comprehensive Plan, and the applicable Statewide Planning Goals and state laws; and

WHEREAS, the Council finds that the proposed annexation is consistent with the City's Urban Growth Management Agreement and the approval of the voters and the consents of affected property owners; and

WHEREAS, the Council deems it in the public interest to declare an emergency so that this ordinance take effect as specified below, prior to the expiration of the 30-day period specified in the City Charter, because regional planning for the affected property is underway and the jurisdiction over the affected property should be established as soon as possible to facilitate the regional planning effort, as required by Metro.

Now, therefore, based on the foregoing,

THE CITY OF HAPPY VALLEY ORDAINS AS FOLLOWS:

City of Happy Valley Ordinance No. 313 Annexing Territory 1

Section 1.	The City Council declares the territory described in Exhibit B, and depicted in Exhibit A is annexed to Happy Valley effective May 17. 2006.	
Section 2.	The City Council adopts the Annexation Application No.ANN-08-05 and the associated Staff Report to the City Council dated May 16, 2006.	
Section 3.	The annexed territory is hereby withdrawn from the Clackamas County Enhanced Law Enforcement District effective May 17, 2006.	
Section 4.	The City Recorder is directed to:	
	1. File a copy of this Ordinance and the statements of consent to annexation consistent with ORS 222.180 with the Secretary of State and Department of Revenue;	
	 Mail a copy of this ordinance to Metro including the required fee consistent with Metro Code Chapter 3.09.030(e); and 	
	 Mail a copy of this Ordinance to Clackamas County and any other necessary parties consistent with Metro Code Chapter 3.09.030(e). 	
Section 5.	An emergency is declared to exist and as provided by Section 32 of the Happy Valley City Charter this Ordinance takes effect on May 17, 2006.	
PASSED AND APPROVED THIS 16 day of May, 2006.		

CITY OF HAPPY VALLEY

ATTEST:

Mayor Eugene L. Grant

Marylee Walden, City Recorder

City of Happy Valley Ordinance No. 313 Annexing Territory

,

æ.