



Department of Land Conservation and Development 635 Capitol Street, Suite 150 Salem, OR 97301-2540 (503) 373-0050 Fax (503) 378-5518

#### NOTICE OF ADOPTED AMENDMENT

December 27, 2006

TO: Subscribers to Notice of Adopted Plan or Land Use Regulation Amendments

FROM: Mara Ulloa, Plan Amendment Program Specialist

SUBJECT: City of Lake Oswego Plan Amendment DLCD File Number 003-06

The Department of Land Conservation and Development (DLCD) received the attached notice of adoption. A copy of the adopted plan amendment is available for review at the DLCD office in Salem and the local government office.

Appeal Procedures\*

#### **DLCD ACKNOWLEDGMENT or DEADLINE TO APPEAL: January 10, 2007**

This amendment was submitted to DLCD for review 45 days prior to adoption. Pursuant to ORS 197.830 (2)(b) only persons who participated in the local government proceedings leading to adoption of the amendment are eligible to appeal this decision to the Land Use Board of Appeals (LUBA).

If you wish to appeal, you must file a notice of intent to appeal with the Land Use Board of Appeals (LUBA) no later than 21 days from the date the decision was mailed to you by the local government. If you have questions, check with the local government to determine the appeal deadline. Copies of the notice of intent to appeal must be served upon the local government and others who received written notice of the final decision from the local government. The notice of intent to appeal must be served and filed in the form and manner prescribed by LUBA, (OAR Chapter 661, Division 10). Please call LUBA at 503-373-1265, if you have questions about appeal procedures.

#### \*<u>NOTE:</u> THE APPEAL DEADLINE IS BASED UPON THE DATE THE DECISION WAS MAILED BY LOCAL GOVERNMENT. A DECISION MAY HAVE BEEN MAILED TO YOU ON A DIFFERENT DATE THAN IT WAS MAILED TO DLCD. AS A RESULT YOUR APPEAL DEADLINE MAY BE EARLIER THAN THE ABOVE DATE SPECIFIED.

Cc: Gloria Gardiner, DLCD Urban Planning Specialist Meg Fernekees, DLCD Regional Representative Sidaro Sin, City of Lake Oswego

<paa> ya/



www.lcd.state.or.us

| ~ .                                                                                                                                                                                                                                                                                                                | Must be fi<br>Se                                                                                                               | CE OF ADOPTI<br>iled within 5 Working<br>ee OAR 660-18-040                                                                                                                                | g Days UEU 2 1 2006<br>LAND CONSERVATIO<br>AND DEVELOPMENT                                                                                                                                                                 |
|--------------------------------------------------------------------------------------------------------------------------------------------------------------------------------------------------------------------------------------------------------------------------------------------------------------------|--------------------------------------------------------------------------------------------------------------------------------|-------------------------------------------------------------------------------------------------------------------------------------------------------------------------------------------|----------------------------------------------------------------------------------------------------------------------------------------------------------------------------------------------------------------------------|
| Date<br>Date                                                                                                                                                                                                                                                                                                       |                                                                                                                                | <b>Date of Approval</b>                                                                                                                                                                   | LU 06-0038<br>12/19/06                                                                                                                                                                                                     |
| <u> </u>                                                                                                                                                                                                                                                                                                           | The second se                | Land Use<br>Regulation Amendmer                                                                                                                                                           | New Land Use<br>nt _✓ Regulation                                                                                                                                                                                           |
| Pleas<br>A.                                                                                                                                                                                                                                                                                                        | se complete (A) for text amendm<br>Summary of Adopted Action                                                                   |                                                                                                                                                                                           |                                                                                                                                                                                                                            |
| Crea<br>desi<br>proj<br>Resi<br>Den<br>Maj<br>Con<br>zon                                                                                                                                                                                                                                                           | nprehensive Plan Text Amendm<br>e.<br>.ing Map Amendment – Creation                                                            | rea (PNA) description i<br>? (Semi-Public) and OS<br>gnation of R-5, R-7.5, R-<br>sity Residential), OC/<br>Park) and I (Industrial)<br>eent – Add a policy und<br>n of the PNA zone to b | to be applied to properties<br>(Open Space) and to certain<br>2-10, R-15 (Low Density<br>R-3 (Office Commercial/High<br>), on the Comprehensive Plan<br>der Goal 8 to recognize the PNA<br>be applied to 81 parcels on the |
| Zon<br>Dev                                                                                                                                                                                                                                                                                                         | ing map currently zoned R-5, R-<br>ing Text Amendment – Adoptic<br>relopment Code (CDC) and othe<br>sistent with the PNA zone. | on of the PNA zone tex                                                                                                                                                                    | t in the Community                                                                                                                                                                                                         |
|                                                                                                                                                                                                                                                                                                                    | <b>Describe how the Adopted Ar</b><br>write "Same". If it was not prop<br>Same                                                 |                                                                                                                                                                                           | n the Proposal (If it is the same,                                                                                                                                                                                         |
| <ul> <li>B. If the Action Amends the Plan or Zone Map, Provide the I Each Area Which was Changed (Provide a separate sheet for sheets can be submitted as a single adoption action. Please in whenever possible. Do not use tax lot number alone.):</li> <li>Previous Plan Designation: New Plan Design</li> </ul> |                                                                                                                                | sheet for each area. Multiple<br>ease include street address                                                                                                                              |                                                                                                                                                                                                                            |
|                                                                                                                                                                                                                                                                                                                    | All designation                                                                                                                | PNA                                                                                                                                                                                       | :                                                                                                                                                                                                                          |

DLCD #003-06 (15290)

 For Residential Changes, Please Indicate the Change in Allowed Density in Units

 Per Net Acre
 New Density

 Previous Density
 New Density

 N/A
 N/A

If Notice of Proposal was not sent to DLCD 45 Days Prior to the Final Hearing Please Indicate Why:

\_\_\_\_\_ Statewide Planning Goals are Inapplicable Emergency Circumstances Required Expedited Review

List Statewide Goals Which May Apply:

Goals 2 and 8

List any State or Federal Agencies, Local Government or Local Special Service Districts Which May be Interested in or Impacted by the Adoption:

State of Oregon Parks & Recreation Department, Lake Oswego School District

**Direct Questions and Comments to:** 

Sidaro Sin, Senior Planner City of Lake Oswego P. O. Box 369 Lake Oswego, OR 97034 (Phone) (503) 503-697-7421

Send To: Department of Land Conservation and Development 635 Capitol St. NE, Suite 150 Salem, OR 97301-2540

Attach one (1) copy of the Adopted Action to this form and/or three (3) copies of Bound Materials and Maps larger than 8-1/2 by 11 inches.

**Note:** If more copies of this form are needed, please contact the DLCD office at 503-373-0050, or this form may be duplicated on green paper. Failure to provide notice of an adopted plan or land use regulation amendment results in an extension of the appeal period. Appeals may be filed within 21 days of the date the proposal is mailed to DLCD. Statutes require mailing within 5 days of the action becoming final (See OAR 660-18-040).

\*\*\*FOR DLCD OFFICE USE\*\*\*

**DLCD File Number** 

30 days, January 18, 2007

#### **ORDINANCE NO. 2462**

AN ORDINANCE OF THE CITY OF LAKE OSWEGO AMENDING GOAL 8 (PARKS AND RECREATION) OF THE COMPREHENSIVE PLAN, THE COMPREHENSIVE PLAN MAP, THE ZONING MAP AND THE COMMUNITY DEVELOPMENT CODE TO ESTABLISH A PARK AND NATURAL AREA (PNA) ZONE DESIGNATION, TO ADOPT DEVELOPMENT STANDARDS FOR THE PNA ZONE AND TO APPLY THE PNA ZONE DESIGNATION TO CERTAIN PROPERTIES WITHIN THE CITY AND ADOPTING FINDINGS (LU 06-0038-1630).

The City of Lake Oswego ordains as follows:

The Lake Oswego City Code is hereby amended as follows:

<u>Section 1</u>. Section 50.02.005 is hereby amended by adding new text shown in <u>bold and double</u> <u>underlined</u>:

Section 50.02.005 Definitions.

.

For the purposed of this Code certain terms and words are defined as follows: the words "used for" include "designed for" and vice-versa; words used in the present tense include the future, the singular tense includes the plural and vice-versa; the work "shall" is always mandatory; the word "may" is discretionary; the masculine gender includes the feminine gender, except as otherwise provided. The following terms shall mean:

#### Farming - To cultivate or produce a crop on.

Horticulture - The science or art of cultivating fruits, vegetables, flowers and plants.

<u>Park Lands - Lands that provide for protection of natural resources and/or developed for public</u> active and passive recreational uses.

<u>Minor Park Improvements – Park improvements with limited offsite impacts. Minor park</u> <u>improvements include:</u>

1. One play area that is not intended for organized sport games (regardless of size), without lighting.

2. Facilities that require a building permit, that may include park buildings, picnic shelters, restrooms, athletic courts, non-motorized boating facilities, and playground structures provided the uses do not occupy more than 3,500 square feet of site area (individually or cumulatively, excluding facilities authorized by a master plan).

3. On-site parking for eight or less vehicles.

<u>Major Park Improvements –</u>

1. Athletic field for organized sport games.

2. Lighting for outdoor recreational facilities and activities.

3. Facilities that require a building permit, occupying more than 3,500 square feet of site area. (A play area for non-organized sport games is not subject to this subsection even if more than 3,500 square feet.)

Ordinance No. 2462 Page 1 of 15 4.On-site parking for more than eight vehicles.5.Facilities for motorized boats.

#### Silviculture - The care and cultivation of forest trees.

Section 2. A new Article 50.13B is hereby added as shown in **bold and double underlined**:

#### 50.13B Park and Natural Area Zone

Section 3. A new Section 50.13B.005 is hereby added as shown in **bold and double underlined**:

#### Section 50.13B.005 Purpose.

The purpose of the Park and Natural Area (PNA) Zone is to:

- 1. Protect, preserve, conserve and enhance natural areas, greenways and parks.
- 2. Permit a wide range of passive and active recreational uses, and accessory uses, on property
- for the future use and enjoyment of the City and its residents.
- 3. Implement Statewide Planning Goal 8, Recreational Needs.
- 4. Establish a Master Plan process for park planning and development.

Section 4. A new section 50.13B.010 is hereby added as shown in **bold and double underlined**:

#### Section 50.13B.010 Permitted Uses.

- 1. <u>Park lands.</u>
- 2. Natural areas.
- 3. <u>Any-use authorized in a Master Plan that is consistent with the purpose of the PNA Zone or modification that complies with LOC 50.13B.020.</u>
- 4. Horticulture, farming, silviculture.
- 5. <u>Concession facilities.</u>
- 6. Minor park improvements.
- 7. Minor public facilities, including collocated telecommunication facilities.

Section 5. A new section 50.13B.015 is hereby added as shown in **bold and double underlined**:

#### Section 50.13B.015 Conditional Uses.

- 1. Equestrian facilities.
- 2. <u>Raising of livestock.</u>
- 3. <u>Major park improvements.</u>
- 4. <u>Major public facilities.</u>
- 5. <u>New telecommunication facilities.</u>

Section 6. A new section 50.13B.020 is hereby added as shown in **bold and double underlined**:

#### Section 50.13B.020 Master Plans.

A Master Plan, including Master Plan modifications, may be used by the park/natural area

Ordinance No. 2462 Page 2 of 15 provider to plan for uses on PNA zoned land, to provide for a coordinated plan that considers community needs, infrastructure and land use. A Master Plan is a plan that is:

Established by a park/natural area provider and the hearing body authorized to adopt the Master Plan, at the time of adoption or thereafter, found that it met:

- a. The minimum Master Plan element requirements of LOC 50.13B.025,
- b. The procedural requirements of LOC 50.13B.030,
- c. The Master Plan criteria requirements of LOC 50.13B.035, and

<u>d. If a modification of a Master Plan, the Master Plan modification requirements of LOC 50.13B.045; or</u>

2. Established by a park/natural area provider and the City Manager found that it was a minor modification of a Master Plan and complied with the requirements of LOC 50.13B.045; or

- 3. The following previously adopted Lake Oswego Master Plans:
- <u>Canal Area Master Plan</u>
- Luscher Farm Master Plan
- George Rogers Park Master Plan
- Lake Oswego Trails and Pathways Master Plan

Section 7. A new section 50.13B.025 is hereby added as shown in **bold and double underlined**:

#### Section 50.13B.025 Master Plan Elements.

At a minimum, a Master Plan under LOC 50.13B.020(1) shall include the plan elements and public involvement processes as follows:

<u>1. Plan Elements:</u>

a. Plan vision or goals.

b. Design program, including statement of character, proposed uses, and size of facilities.

c. A site plan, including general circulation patterns and approximate access points, methods of public services, and general placement of structures and type of uses.

d. <u>A site inventory and environmental analysis.</u>

e. Identification of opportunities and constraints.

A site master plan, including provisions for protecting natural resources, where applicable.

g. Construction estimating and phasing plan.

2. Public Involvement Elements:

<u>a.</u> Development of the Master Plan through a committee approved by the City of Lake Oswego.

b. Public meetings to address the following items:

1. Project introduction

2. Discussion of site analysis, opportunities and constraints.

3. Discussion of design alternatives and selection of a preferred alternative.

c. A study session has been held where members of affected Boards and Commissions have been invited to review the proposal.

Section 8. A new section 50.13B.030 is hereby added as shown in **bold and double underlined**;

#### Section 50.13B.030 Master Plan Procedure.

Ordinance No. 2462 Page 3 of 15 <u>The review of a Master Plan under LOC 50.13B.020(1) shall be subject to the following procedure below:</u>

1. <u>The public hearing notice shall follow the same requirements in LOC 50.82.020.</u>

2. <u>The City's Planning Commission shall hold a public hearing to review the Master Plan</u> <u>application and the Commission shall forward a recommendation to the City Council whether or</u> <u>not a proposed master plan satisfies the criteria found under Section 50.13B.035.</u>

3. <u>The City Council shall hold a public hearing to consider the hearing body's</u> recommendations and make the final decision based on the criteria found in LOC 50.13B.035.

Section 9. A new section 50.13B.035 is hereby added as shown in **bold and double underlined**:

#### Section 50.13B.035 Master Plan Criteria.

<u>A master plan presented to the City Council pursuant to LOC 50.13B.030 shall be approved if it complies with the following criteria:</u>

1. The master plan satisfies applicable regulatory policies of the City Comprehensive Plan;

2. The characteristics of the site are suitable for the proposed use considering size, shape, location, topography, existence of improvements and natural features; and,

3. The improvements and uses proposed for the site are capable of being served by the existing or planned transportation systems, public facilities and services; and,

4. The proposed uses will not alter the character of the surrounding area in a manner which substantially limits, impairs or precludes the use of surrounding properties as allowed by the respective underlying zone; and,

5. A master plan shall include an analysis of the projected average daily vehicle trips to be generated by the proposed uses to be authorized under the master plan and their distribution pattern, and the impact of the traffic on the capacity of the street system which would serve the uses; and,

6. The allowed development will be compatible or can be made compatible with the surrounding neighborhood to the extent practicable.

Section 10. A new section 50.13B.040 is hereby added as shown in **bold and double underlined**:

50.13B.040 Master Plan Conditions of Approval

In reviewing the Master Plan, the City Council may impose conditions that are suitable and necessary to assure compliance with the criteria in LOC 50.13B.035. These conditions may include, but are not limited to:

<u>a. Limiting the manner in which the uses are conducted, by restricting the time an activity</u> <u>may take place and by minimizing such environmental effects as noise, vibration, air pollution,</u> <u>glare and odor;</u>

b. Establishing a special yard, setback, lot area or other lot dimensions.

c. Limiting the height, size or location of a building or other structure.

d. Designating the size, number, location and design of vehicle access points.

e. Increasing roadway widths, requiring street dedication, and/or requiring street.

f. Designating the size, location, screening, drainage, surfacing or other improvement of a parking area or truck loading area.

g. Limiting or otherwise designating the number, size, location, height and lighting of signs.

h. Limiting the location and intensity of outdoor lighting, including and shielding necessary.

i. Requiring berming, screening or landscaping and designating standards for its installation

Ordinance No. 2462 Page 4 of 15 <u>and maintenance.</u>

Designating the size, height, location and materials for fences.

k. Protecting and preserving existing trees, soils, vegetation, water resources, wildlife habitat or other significant natural resources.

<u>l. On and off-site public improvements including, but not limited to storm water and transportation.</u>

Section 11. A new section 50.13B.045 is hereby added as shown in **bold and double underlined**:

#### Section 50.13B.045 Master Plan Modification.

(1) Unless otherwise established through the Master Plan, modification of an approved Master Plan shall comply with LOC 50.13B.025 and 50.13B.035 as applicable to the modification.

(2). Minor modifications of the Master Plan may be approved by the City Manager. The criteria set forth in LOC 50.86.025 shall be used by the City Manager in determining whether the modification is minor.

(3). Modifications of the Master Plan that are not minor modifications shall be processed in the same manner as a Master Plan (LOC 50.13B.030).

Section 12. A new section 50.13B.050 is hereby added as shown in **bold and double underlined**:

Section 50.13B.050 Site Development Limitations.

1. Setbacks: The following setbacks shall apply:

<u>a. Except as provided in subsections (1)(b) and (1)(c), below, the setback of any respective yard (front, side, street side, or rear) shall be equal to the minimum required yard for the property abutting the respective yard's lot line,</u>

<u>b.</u> In cases where the lot line of the PNA-zoned property abuts properties with two or more different yard requirements, the required setback for the yard abutting the properties with the two or more different yard requirements shall be equal to the average of the minimum yards required for the two or more abutting properties.

c. Setback requirements for any yard may be modified by the Master Plan.

2. Height of structure: Except as otherwise permitted by LOC 50.22.015, the maximum height of any portion of a structure shall be the greater of:

a. 35 feet, or

1

<u>b.</u> A height as determined by the ratio of one foot in height for every 3.5 feet of distance from the portion of the structure to the lot line of the nearest residentially zoned property, to a maximum height of 75 feet.

<u>3. Lot coverage: The maximum lot coverage shall not exceed 35% or as established by the Master Plan.</u>

<u>Section 13</u>. Section 50.79.010 is hereby amended by deleting text shown in strikeout and adding new text shown in **bold and double underlined**:

#### Section 50.79.010 Ministerial Development Classification.

1. A ministerial development is a development which requires a permit from the City where the decision:

a. Is made pursuant to land use standards which do not require interpretation or the exercise of policy or legal judgment;

Ordinance No. 2462 Page 5 of 15 b. Approves or denies a building permit issued under clear and objective land use standards; or

c. Determines final engineering design, construction, operation, maintenance, repair or preservation of a transportation facility which is otherwise authorized by and consistent with the comprehensive plan and land use regulations.

2. Ministerial developments include:

a. Exterior modification of single family detached dwellings, duplexes or zero lot line dwellings or modification of an accessory structure in the DD zone.

b. Construction or exterior modification of a detached single family dwelling, duplex, zero lot line dwelling or a structure accessory to such structures which:

i. Is not processed through the Residential Infill Design Review process (LOC Article 50.72).

ii. Is not located within a delineated RP resource or buffer area or RC protection area pursuant to LOC Article 50.16.

iii. Does not impact an Historic Landmark designated pursuant to LOC Chapter 58.

iv. Does not change the nature of the use or occupancy classification to a use that does not qualify as a permitted use in the zone or as an approved conditional use; or

v. Does not require special design review by the zone, design district, prior development approval or Overall Development Plan and Schedule (ODPS) for the development in which the subject property is located.

vi. Is not located on weak foundation soils as identified in LOC 50.42.030 (1).

vii. Is not located in a "Known Potential Severe Landslide Area" as defined in LOC 50.43.010.

viii. Is not located in the Greenway Management Overlay District, as identified in LOC Article 50.15.

c. Exterior modification of a structure other than a detached single family dwelling, duplex, zero lot line dwelling or structure accessory to such structures which:

i. Does not increase building footprint or height; or

ii. Does not modify more than 25% of the facade or, if the property abuts property zoned for residential use, does not modify any portion of the facade visible from the residentially zoned property; and

iii. Complies with LOC 50.79.010 (2)(b)(i) through (viii).

d. Lot line adjustments which do not increase the allowable density on a site.

e. Resource enhancement projects in an RP or RC District.

f. Passive use recreational facilities within an RC or RP District if such a facility would otherwise qualify as a ministerial development.

## g. Passive use recreational facilities that require a building permit such as pedestrian bridges, observation decks and handicapped facilities.

g. <u>h.</u> Construction or alteration of public transportation or utility facilities consistent with the Comprehensive Plan and land use regulations and is not located in a delineated RP Resource or buffer or RC protection area pursuant to LOC Article 50.16.

-h. <u>i.</u> Building permits for structures approved pursuant to a prior approved major or minor development.

i. j. Collocated Telecommunications Facilities.

j. k. Delineation of a resource boundary pursuant to LOC 50.16.035 (5).

k. L Fill in quantities of 10 cubic yards or less when located within the Flood Management Area and outside of the floodway boundary.

4. <u>m.</u> When located within the floodplain of Oswego Lake, fill in quantities greater than 10 cubic yards, provided the fill is associated with development of a single family dwelling, duplex, zero lot line dwelling, water dependent use, or related accessory structure.

Ordinance No. 2462 Page 6 of 15 3. Ministerial decisions are made without notice or the opportunity for appeal.

<u>Section 14</u>. Section 50.79.020 is hereby amended by deleting text shown in strikeout and adding new text shown in **bold and double underlined**:

#### Section 50.79.020 Minor Development Classification.

1. A Minor Development is a development which requires a permit from the City that requires a more discretionary level of review than a ministerial decision. "Minor Development" is intended to include decisions defined as "limited land use decisions" pursuant to ORS 197.015 (12).

2. "Minor Development" includes:

a. In the DD zone:

i. Construction of new single family detached dwellings, duplexes, multi-family dwellings, zero lot line dwellings or exterior modification of a structure containing a non-conforming use that requires a building permit;

ii. Expansion or reconstruction of the structures listed in subsection (2)(a)(i) above, that result in a change of use (e.g. from single family to duplex) or in an expansion of floor area of an existing structure by more than 50%.

b. Construction or exterior modification of a detached single family structure, duplex, zero lot line dwelling or a structure accessory to such structures which:

i. Does not qualify as a ministerial decision pursuant to LOC 55.79.010 (2)(b)(i) through (viii); or

ii. Requires one or more variances.

c. Involves a determination by the City Manager that a use not expressly permitted in the zone may be allowed pursuant to the considerations contained in LOC 50.04.015. In such case, the required notice shall-include a description of the proposed use and the reasons for the City Manager's determination.

d. Involves an improvement to an existing <del>park or</del> school facility that will increase the capacity of the school facility, generate additional traffic, or generate significant additional noise or other negative impact on the surrounding neighborhood.

e. Secondary dwelling units.

f. Construction of a structure other than a detached single family dwelling, duplex, zero lot line dwelling or accessory structure, or an exterior modification of such a structure which does not qualify as a ministerial development pursuant to LOC 50.79.010 (2)(c).

g. Lot line adjustments which would increase allowable density on the site.

h. Partitions.

i. Subdivisions (with or without a Planned Development overlay).

j. Review of development phases subject to an ODPS.

k. A change of use from one permitted use to another that increases on-site parking or loading requirements or which changes access requirements pursuant to LOC Article 50.55 or that will result in the construction of private streets, driveways.

1. Determining an RC District protection area pursuant to LOC 50.16.055.

m. Construction of a structure described in LOC 50.60.005 (2).

n. Fill in the floodway or fill in quantities greater than 10 cubic yards when located elsewhere in the Flood Management Area, excluding fill for single family detached dwellings, duplexes, zero lot line dwellings, water dependent uses, or related accessory structures when the fill is located within the floodplain of Oswego Lake.

o. Outright permitted residential dwellings, other than in the DD zone, when processed through the Residential Infill Design Review process (LOC Article 50.72).

Ordinance No. 2462 Page 7 of 15 p. Variances, Class 1 or Class 2.

q. Construction of any public or private road, or major transportation or utility facility within a delineated RP District or buffer or RC protection area.

r. Permitted uses in the PNA zone that are not listed as exempt in LOC 50.79.005 or classified as a ministerial use.

3. Minor developments are initially decided by the City Manager subject to notice, the opportunity to request a hearing, and appeal as provided by LOC Article 50.81.

Section 15. Comprehensive Plan Text Amendment. The Lake Oswego Comprehensive Plan is hereby amended to add a new policy under Goal 8 – Parks and Recreation, shown in <u>bold and double</u> underlined:

# <u>20. The Park and Natural Area Zone shall provide a wide range of passive and active recreational uses while protecting, preserving, conserving and enhancing natural areas, greenways and parks.</u>

<u>Section 16</u>. <u>Comprehensive Plan Map Amendment</u>. The Lake Oswego Comprehensive Map is hereby amended to designate certain parcels as "Park and Natural Area" (PNA) as shown in Attachments "A-1" – "A-20" as follows:

| Attach. # | Facility                  | Tax Map & Lot Number                | Designation                            |
|-----------|---------------------------|-------------------------------------|----------------------------------------|
| A-1       | Southwood Park            | 21E06BC 1800                        | PNA                                    |
|           | Meadows Creek at Westwood |                                     |                                        |
| A-1       | Tracts A, B, C            | 21E06BD 6800                        | PNA                                    |
|           | Kruse Creek Open Space    |                                     |                                        |
| A-1       | Tracts B, C               | 21E06BD 158                         | PNA                                    |
|           | Kruse Creek Open Space    |                                     |                                        |
| A-1       | Tracts A, D               | 21E06BD 159                         | PNA                                    |
|           | Bay Creek Estates #4 Open |                                     |                                        |
| A-1       | Space Tract A             | 21E06BA 718                         | PNA                                    |
|           | Bay Creek Estates #4 Open |                                     |                                        |
| A-1       | Space Tract B             | 21E06BA 719                         | PNA                                    |
|           | Bay Creek Estates #3 Open |                                     |                                        |
| A-1       | Space Tract A             | 21E06BA 12100                       | PNA                                    |
|           |                           |                                     |                                        |
| A-2       | Mountain View Open Space  | 11E31DC 3500, 11E31DC 4400          | PNA                                    |
| A-3       | Westbrooke Open Space A   | 21E06AD 545                         | PNA                                    |
| A-3       | Westlake Park             | 21E06DA 10300                       | PNA                                    |
|           |                           | 21E07AC 2501, 21E07AC 2800, 21E07AC | ······································ |
|           |                           | 3400, 21E07DB 100, 21E07DB 200,     |                                        |
| A-4       | Waluga Park West          | 21E07DB 300, 21E07DB 2209           | PNA                                    |
|           |                           | 21E07AD 2900, 21E07AD 3000, 21E07AD |                                        |
| A-4       | Waluga Park East          | 3100, 21E07DA 800                   | PNA                                    |
| A-4       | Kruse Way Open Space      | 21E08BB 4900                        | PNA                                    |
| A-5       | Boones Ferry Open Space   | 21E18AB 700                         | PNA                                    |

Ordinance No. 2462 Page 8 of 15

| A-5         | Tualatin Open Space         | 21E18AB 3001                        | PNA     |
|-------------|-----------------------------|-------------------------------------|---------|
| A-5         | Lamont Spring Natural Area  | 21E18AA 3600, 21E18AA 3601          | PNA     |
| A-5         | City Skate Park             | 21E18BD 1700                        | PNA     |
|             |                             | 21E19AA 9800, 21E20BB 1500, 21E20BB |         |
|             |                             | 1600, 21E20BB 1700, 21E20BB 1800,   |         |
|             |                             | 21E20BB 1900, 21E20BB 2000, 21E17CC |         |
| A-6         | Bryant Woods Park           | 648, 21E17CC 700                    | PNA     |
|             |                             | 21E19AD 100, 21E19AD 112, 21E19AD   |         |
|             |                             | 113, 21E20BC 400, 21E20BC 500,      |         |
|             |                             | 21E20BC 600, 21E20BC 700,21E20BC    |         |
| A-6         | Canal Acres Natural Area    | 800, 21E20BC 900                    | PNA     |
|             |                             | 21E20BC 145, 21E20BC 185, 21E20BD   |         |
| <u>A-6</u>  | River Run Park              | 552                                 | PNA     |
| A-6         | Old Gate Rd. Open Space     | 21E20BB 2103, 21E20BB 2200          | PNA     |
|             | Waterstone Open Space Tract |                                     |         |
| <u>A-6</u>  | A                           | 21E20BB 216                         | PNA     |
|             | Waterstone #2 Open Space    |                                     |         |
| A-6         | Tract A                     | 21E20BB 109                         | PNA     |
|             | Brians Landing City Park    |                                     |         |
| A-6         | Tract A                     | 21E17CC 1618                        | PNA     |
|             | Heather Estate Park & Open  |                                     |         |
| A-6         | Space Tract A               | 21E17CC 113                         | PNA     |
| <u>A-7</u>  | Pilkington Park             | 21E19BA 2600                        | PNA     |
| <u>A-8</u>  | Westridge Park              | 21E17DB 2421, 21E17DB 2600          | PNA     |
| A-8         | Sara Hill Lane Open Space   | 21E17CB 2018                        | PNA     |
| A-8         | Lake Grove Swim Park        | 21E08CD 1700, 21E08CD 1800          | PNA     |
|             |                             | 21E08BD 117, 21E08BD 202, 21E08BD   |         |
|             |                             | 301, 21E08BD 302, 21E08BD 303,      |         |
|             |                             | 21E08BD 304, 21E08BD 305, 21E08BD   |         |
| A-9         | Pennington Park             | 306, 21E08BD 308                    | PNA     |
|             | Boones Brook Open Space     | 01E00D 4 011                        |         |
| <u>A-9</u>  | Tract A                     | 21E08BA 311                         | PNA     |
| <u>A-9</u>  | Springbrook Creek #1        | 21E05DC 5400                        | PNA     |
| A-9         | Springbrook Creek #2        | 21E05DC 5300                        | PNA     |
|             | PP 1994-1 Open Space Tract  | 2172500 404                         |         |
| <u>A-10</u> | A                           | 21E05DC 404                         | PNA     |
|             | Sherbrook Open Space Tracts | 2150500 826                         | 103.1 4 |
| A-10        | A & B                       | 21E05DB 826                         | PNA     |
|             | Boones Ferry/Kerr Parkway   | 21505D 4 200 21505DD 100            |         |
| A-10        | Open Space                  | 21E05DA 200, 21E05DB 100            | PNA     |
|             |                             | 21E04CC 3800, 21E05DA 300, 21E05DA  |         |
|             |                             | 600, 21E05DD 200, 21E05DD 300,      |         |
|             | Springbrook Park/Indoor     | 21E05DD 700, 21E05DD 800, 21E05DD   | DD 7 4  |
| A-10        | Tennis Center               | 900, 21E08AA 1000                   | PNA     |

Ordinance No. 2462 Page 9 of 15

٠

-

-----

| 4 1 1        |                                          | 21E08 AA 6100, 21E08AA 6200, 21E08AC<br>100, 21E08AD 100, 21E08AD 200, 21E09<br>100, 21E09 601, 21E09 602, 21E09AB<br>1600, 21E09BA 500, 21E09BA 600,<br>21E09BA 800, 21E09BA 900, 21E09BB |                                        |
|--------------|------------------------------------------|--------------------------------------------------------------------------------------------------------------------------------------------------------------------------------------------|----------------------------------------|
| <u>A-11</u>  | Iron Mountain Park                       | 3000, 21E09BB 3100, 21E09BC 100                                                                                                                                                            | PNA                                    |
| A-11         | Campbell Native Garden                   | 21E08AD 1100                                                                                                                                                                               | PNA                                    |
| A 11         | Iron Mountain Blvd. south of             | 21E00AD 1500                                                                                                                                                                               |                                        |
| A-11         | Fairway Road                             | 21E09AB 1500                                                                                                                                                                               | PNA                                    |
| A-11         | Diamond Head at Lilly Bay                | 21E09 AC 500, 21E09AC 600<br>21E04CA 3800, 21E04CA 3900, 21E04CA                                                                                                                           | PNA                                    |
| A 11         | West Country Club Rd. Open               | 21E04CA 3800, 21E04CA 3900, 21E04CA 4000                                                                                                                                                   | PNA                                    |
| A-11         | Space                                    | 4000                                                                                                                                                                                       |                                        |
| A 11         | East Country Club Rd. Open               | 21E0/DB 2100 21E0/DB2200                                                                                                                                                                   | PNA                                    |
| A-11         | Space<br>Woodmont Natural Park           | 21E04DB 3100, 21E04DB3200<br>21E04AC 1900, 21E04AC 2200                                                                                                                                    | PNA<br>PNA                             |
| A-11         | Pine Cone Park                           | 21E04AC 1900, 21E04AC 2200                                                                                                                                                                 | PNA<br>PNA                             |
| A-12         |                                          | 21E04AA 107<br>21E03BA 5900                                                                                                                                                                | PNA<br>PNA                             |
| A-12         | Hide-A-Way Park<br>Boca Ratan Open Space | 21E03BA 5900<br>21E03BC 5800                                                                                                                                                               | PNA<br>PNA                             |
| A-12         | Boca Katan Open Space                    | 21E03BC 3800<br>21E04DA 107, 21E04DA 197, 21E04DA                                                                                                                                          |                                        |
| 4 10         | Kelly Creek Park                         | 1401, 21E04DA 107, 21E04DA 197, 21E04DA                                                                                                                                                    | PNA                                    |
| A-12         |                                          | 21E03CD 1900                                                                                                                                                                               | PNA                                    |
| A-12         | Bayberry Wetlands                        | 1S1E34 600, 1S1E34 700, 1S1E34 800,                                                                                                                                                        |                                        |
|              |                                          | 21E04AA 100, 21E03 100, 21E03 190,<br>21E03 500, 21E03AC 401, 21E03AC 1700,<br>21E03DA 700, 21E03DA 800, 21E03DA                                                                           |                                        |
| A-12,        |                                          | 1200, 21E03DA 1500, 21E03BC 3000,                                                                                                                                                          |                                        |
| A-13,        | Tryon Creek State Natural                | 21E03BC 3500, 21E03BC 3501, 21E03BC                                                                                                                                                        |                                        |
| A-14         | Area                                     | 3502, 21E03CB 500                                                                                                                                                                          | PNA                                    |
|              |                                          | 21E02CB 600, 21E02CB 700, 21E02CB                                                                                                                                                          |                                        |
| A-14         | Tryon Cove Park                          | 800, 21E02CB 1100, 21E02CB 1200,                                                                                                                                                           | PNA                                    |
|              |                                          | 21E03DC 1000, 21E03DC 1100, 21E03DC                                                                                                                                                        | ······································ |
| A-14         | Rossman Park                             | 1200, 21E03DC 1300                                                                                                                                                                         | PNA                                    |
|              |                                          | 21E10AA 400, 21E10AA 500, 21E10AA                                                                                                                                                          |                                        |
|              |                                          | 3400, 21E10AA 3500, 21E10AA 5500,                                                                                                                                                          | 1                                      |
| A-14         | Millennium Park                          | 21E10AA 5600                                                                                                                                                                               | PNA                                    |
|              |                                          | 21E02CB 1300, 21E02CC 100, 21E02CC                                                                                                                                                         |                                        |
| A-14         | Foothills Park                           | 700, 21E02CC 800, 21E02CC 990                                                                                                                                                              | PNA                                    |
| A-14         | Roehr Park                               | 21E02 200, 21E11BB 401, 21E11BC 1100                                                                                                                                                       | PNA                                    |
| A-15         | Lake Oswego Swim Park                    | 21E10AC 10600                                                                                                                                                                              | PNA                                    |
|              |                                          | 21E10AD 3500, 21E11BC 1000, 21E11BC                                                                                                                                                        |                                        |
|              |                                          | 100, 21E10DA 100, 21E10DA 400,                                                                                                                                                             |                                        |
| A-15         | George Rogers Park                       | 21E10DA 1800, 21E10DB 5200                                                                                                                                                                 | PNA                                    |
| A 15         | Ellen Bergis Nature Preserve             | 21E10DA 1100                                                                                                                                                                               | PNA                                    |
| A-1 1        |                                          | 21E10DB 10200                                                                                                                                                                              | PNA                                    |
| A-15         | Laurell-Hallinan Onen Space              |                                                                                                                                                                                            | <u> </u>                               |
| A-15<br>A-15 | Laurell-Hallinan Open Space              |                                                                                                                                                                                            |                                        |
| A-15         | East Side of River Road                  |                                                                                                                                                                                            | PNA                                    |
|              |                                          | 21E11CB 300<br>21E11CB 800                                                                                                                                                                 | PNA<br>PNA                             |

Ordinance No. 2462 Page 10 of 15

| A 16 | Dullash St. Onen Susas     | 21E10DA 8100, 21E10DA 8102, 21E10DA   | PNA         |
|------|----------------------------|---------------------------------------|-------------|
| A-15 | Bullock St. Open Space     | 8103, 21E10DA 8104                    |             |
| A-15 | Hallinan Natural Area      | 21E10DD 100, 21E10DD 1203             | PNA         |
| A-15 | Glenmorrie Park            | 21E14BD 7500                          | PNA         |
| A-16 | Lake Garden Park           | 21E03CC 1000                          |             |
|      |                            | 21E10DC 4700, 21E10DC 4701, 21E10DC   |             |
|      |                            | 4800, 21E10DC 10900, 21E10DC 11000,   |             |
|      |                            | 21E10DC 11100, 21E10DC 12000,         |             |
| A-17 | Freepons Park              | 21E10DC 12100, 21E10DC 12300          | PNA         |
| A-17 | Cornell Natural Area       | 21E15BA 3100                          | PNA         |
| A-17 | McVey Open Space           | 21E10CA 8101, 21E10CA 8200            | PNA         |
| A-17 | Maple St. Open Space       | 21E10CB 1700                          | PNA         |
| A-17 | Oak St. Open Space         | 21E10CB 4600                          | PNA         |
| A-17 | Laurel St. Open Space      | 21E10CC 300, 21E10CC 700              | PNA         |
|      |                            | 21E09DB 500, 21E09DB 501, 21E09DB     |             |
|      |                            | 600, 21E09DB 1100, 21E09DB 1200,      |             |
|      |                            | 21E09DB 1300, 21E09DD 1500, 21E09DD   |             |
| A-18 | South Shore Natural Area   | 1600, 21E09DD 1700                    | PNA         |
|      | Lost Dog Creek #1 Open     |                                       |             |
| A-18 | Space                      | 21E09DD 2900                          | PNA         |
|      | Lost Dog Creek #2 Open     |                                       |             |
| A-18 | Space                      | 21E09DD 2902                          | <u>P</u> NA |
| A-18 | Greentree Open Space       | 21E16AB 1500                          | PNA         |
| A-18 | Greentree Park             | 21E16AB 624                           | PNA         |
| A-19 | Cooks Butte Park           | 21E16C 502, 21E16CA 3100              | PNA         |
|      | Lake Oswego Municipal Golf | 21E16 101, 21E16A 600, 21E16AC 100,   |             |
| A-20 | Course                     | 21E16AC 190                           | PNA         |
| A-20 | Rassekh Property           | 21E16D 1100                           | PNA         |
|      |                            | 21E16D 400, 21E16D 500, 21E16AD 2800, |             |
| A-20 | North Luscher Farm         | 21E16AD.2900                          | PNA         |

¢

Section 17. Zoning Map Amendment. The Lake Oswego Zoning Map is hereby amended to designate certain parcels as "Park and Natural Area" (PNA) as shown in Attachments "A-1" – "A-20" as follows:

| Attach. # | Facility               | Tax Map & Lot Number | Zoning |
|-----------|------------------------|----------------------|--------|
| A-1       | Southwood Park         | 21E06BC 1800         | PNA    |
|           | Meadows Creek at       |                      |        |
| F         | Westwood Tracts A, B,  |                      |        |
| A-1       | С                      | 21E06BD 6800         | PNA    |
|           | Kruse Creek Open Space |                      |        |
| A-1       | Tracts B, C            | 21E06BD 158          | PNA    |
|           | Kruse Creek Open Space |                      |        |
| A-1       | Tracts A, D            | 21E06BD 159          | PNA    |
|           | Bay Creek Estates #4   |                      |        |
| A-1       | Open Space Tract A     | 21E06BA 718          | PNA    |
|           | Bay Creek Estates #4   |                      |        |
| A-1       | Open Space Tract B     | 21E06BA 719          | PNA    |
|           | Bay Creek Estates #3   |                      |        |
| A-1       | Open Space Tract A     | 21E06BA 12100        | PNA    |

Ordinance No. 2462 Page 11 of 15

.

.

.....

| A-2        | Mountain View Open<br>Space | 11E31DC 3500, 11E31DC 4400                | PNA        |
|------------|-----------------------------|-------------------------------------------|------------|
| A-2        |                             | TIESTDC 3500, TIESTDC 4400                |            |
| A 2        | Westbrooke Open Space       | 21E06AD 545                               | PNA        |
| <u>A-3</u> | A<br>Westlake Park          | 21E06DA 10300                             | PNA<br>PNA |
| A-3        | westlake Park               |                                           | PNA        |
|            |                             | 21E07AC 2501, 21E07AC 2800, 21E07AC 3400, |            |
|            |                             | 21E07DB 100, 21E07DB 200, 21E07DB 300,    |            |
| A-4        | Waluga Park West            | 21E07DB 2209                              | PNA        |
|            |                             | 21E07AD 2900, 21E07AD 3000, 21E07AD 3100, |            |
| <u> </u>   | Waluga Park East            | 21E07DA 800                               | PNA<br>DNA |
| A-4        | Kruse Way Open Space        | 21E08BB 4900                              | PNA        |
|            | Boones Ferry Open           | 2151945 700                               | DNIA       |
| <u>A-5</u> | Space                       | 21E18AB 700                               | PNA DNIA   |
| A-5        | Tualatin Open Space         | 21E18AB 3001                              | PNA        |
|            | Lamont Spring Natural       | 215184 4 2600 215184 4 2601               | DNIA       |
| <u>A-5</u> | Area                        | 21E18AA 3600, 21E18AA 3601                | PNA DNIA   |
| A-5        | City Skate Park             | 21E18BD 1700                              | PNA        |
|            |                             | 21E19AA 9800, 21E20BB 1500, 21E20BB 1600, |            |
|            |                             | 21E20BB 1700, 21E20BB 1800, 21E20BB 1900, |            |
| <u>A-6</u> | Bryant Woods Park           | 21E20BB 2000, 21E17CC 648, 21E17CC 700    | PNA        |
|            |                             | 21E19AD 100, 21E19AD 112, 21E19AD 113,    |            |
|            | Canal Acres Natural         | 21E20BC 400, 21E20BC 500, 21E20BC 600,    |            |
| <u>A-6</u> | Area                        | 21E20BC 700, 21E20BC 800, 21E20BC 900     | PNA        |
| A-6        | River Run Park              | 21E20BC 145, 21E20BC 185, 21E20BD 552     | PNA        |
|            | Old Gate Rd. Open           |                                           |            |
| <u>A-6</u> | Space                       | 21E20BB 2103, 21E20BB 2200                | PNA        |
|            | Waterstone Open Space       |                                           |            |
| A-6        | Tract A                     | 21E20BB 216                               | PNA        |
|            | Waterstone #2 Open          |                                           |            |
| A-6        | Space Tract A               | 21E20BB 109                               | PNA        |
|            | Brians Landing City         |                                           | -          |
| A-6        | Park Tract A                | 21E17CC 1618                              | PNA        |
|            | Heather Estate Park &       |                                           |            |
| A-6        | Open Space Tract A          | 21E17CC 113                               | PNA        |
| <u>A-7</u> | Pilkington Park             | 21E19BA 2600                              | PNA        |
| A-8        | Westridge Park              | 21E17DB 2421, 21E17DB 2600                | PNA        |
|            | Sara Hill Lane Open         |                                           |            |
| A-8        | Space                       | 21E17CB 2018                              | PNA        |
| A-8        | Lake Grove Swim Park        | 21E08CD 1700, 21E08CD 1800                | PNA        |
|            | 1                           | 21E08BD 117, 21E08BD 202, 21E08BD 301,    |            |
|            |                             | 21E08BD 302, 21E08BD 303, 21E08BD 304,    |            |
| A-9        | Pennington Park             | 21E08BD 305, 21E08BD 306, 21E08BD 308     | PNA        |
|            | Boones Brook Open           |                                           |            |
| A-9        | Space Tract A               | 21E08BA 311                               | PNA        |
| A-9        | Springbrook Creek #1        | 21E05DC 5400                              | PNA        |
| A-9        | Springbrook Creek #2        | 21E05DC 5300                              | PNA        |
|            | PP 1994-1 Open Space        |                                           |            |
|            |                             |                                           |            |

•

.

Ordinance No. 2462 Page 12 of 15

| A-10    | Sherbrook Open Space<br>Tracts A & B | 21E05DB 826                                                                             | PNA |
|---------|--------------------------------------|-----------------------------------------------------------------------------------------|-----|
|         | Boones Ferry/Kerr                    |                                                                                         |     |
| A-10    | Parkway Open Space                   | 21E05DA 200, 21E05DB 100                                                                | PNA |
| 11 10   |                                      | 21E04CC 3800, 21E05DA 300, 21E05DA 600,                                                 |     |
|         | Springbrook Park/Indoor              | 21E05DD 200, 21E05DD 300, 21E05DD 700,                                                  |     |
| A-10    | Tennis Center                        | 21E05DD 800, 21E05DD 900, 21E08AA 1000                                                  | PNA |
|         |                                      | 21E08 AA 6100, 21E08AA 6200, 21E08AC 100,                                               |     |
|         |                                      | 21E08 AA 0100, 21E08AA 0200, 21E08AC 100,<br>21E08AD 100, 21E08AD 200, 21E09 100, 21E09 |     |
|         |                                      | 601, 21E09 602, 21E09AB 1600, 21E09BA 500,                                              |     |
|         |                                      | 21E09BA 600, 21E09BA 800, 21E09BA 900,                                                  |     |
| A-11    | Iron Mountain Park                   | 21E09BB 3000, 21E09BB 3100, 21E09BC 100                                                 | PNA |
| A-11    | Campbell Native Garden               | 21E08AD 1100                                                                            | PNA |
| <u></u> | Iron Mountain Blvd.                  |                                                                                         |     |
| A-11    | south of Fairway Road                | 21E09AB 1500                                                                            | PNA |
|         | Diamond Head at Lilly                |                                                                                         |     |
| A-11    | Bay                                  | 21E09 AC 500, 21E09AC 600                                                               | PNA |
|         | West Country Club Rd.                |                                                                                         |     |
| A-11    | Open Space                           | 21E04CA 3800, 21E04CA 3900, 21E04CA 4000                                                | PNA |
|         | East Country Club Rd.                |                                                                                         |     |
| A-11    | Open Space                           | 21E04DB 3100, 21E04DB3200                                                               | PNA |
| A-11    | Woodmont Natural Park                | 21E04AC 1900, 21E04AC 2200                                                              | PNA |
| A-12    | Pine Cone Park                       | 21E04AA 107                                                                             | PNA |
| A-12    | Hide-A-Way Park                      | 21E03BA 5900                                                                            | PNA |
| A-12    | Boca Ratan Open Space                | 21E03BC 5800                                                                            | PNA |
|         |                                      | 21E04DA 107, 21E04DA 197, 21E04DA 1401,                                                 |     |
| A-12    | Kelly Creek Park                     | 21E04DA 1700                                                                            | PNA |
| A-12    | Bayberry Wetlands                    | 21E03CD 1900                                                                            | PNA |
|         |                                      | 1S1E34 600, 1S1E34 700, 1S1E34 800,                                                     |     |
|         |                                      | 21E04AA 100, 21E03 100, 21E03 190, 21E03                                                |     |
|         |                                      | 500, 21E03AC 401, 21E03AC 1700, 21E03DA                                                 |     |
| A-12,   |                                      | 700, 21E03DA 800, 21E03DA 1200, 21E03DA                                                 |     |
| A-13,   | Tryon Creek State                    | 1500, 21E03BC 3000, 21E03BC 3500, 21E03BC                                               |     |
| A-14    | Natural Area                         | 3501, 21E03BC 3502, 21E03CB 500                                                         | PNA |
|         |                                      | 21E02CB 600, 21E02CB 700, 21E02CB 800,                                                  |     |
| A-14    | Tryon Cove Park                      | 21E02CB 1100, 21E02CB 1200                                                              | PNA |
|         |                                      | 21E03DC 1000, 21E03DC 1100, 21E03DC 1200,                                               |     |
| A-14    | Rossman Park                         | 21E03DC 1300                                                                            | PNA |
|         |                                      | 21E10AA 400, 21E10AA 500, 21E10AA 3400,                                                 |     |
| A-14    | Millennium Park                      | 21E10AA 3500, 21E10AA 5500, 21E10AA 5600                                                | PNA |
|         |                                      | 21E02CB 1300, 21E02CC 100, 21E02CC 700,                                                 |     |
| A-14    | Foothills Park                       | 21E02CC 800, 21E02CC 990                                                                | PNA |
| A-14    | Roehr Park                           | 21E02 200, 21E11BB 401, 21E11BC 1100                                                    | PNA |
|         | Lake Oswego Swim                     |                                                                                         |     |
| A-15    | Park                                 | 21E10AC 10600                                                                           | PNA |
|         |                                      | 21E10AD 3500, 21E11BC 1000, 21E11BC 100,                                                |     |
|         |                                      | 21E10DA 100, 21E10DA 400, 21E10DA 1800,                                                 |     |
| A-15    | George Rogers Park                   | 21E10DB 5200                                                                            | PNA |

Ordinance No. 2462 Page 13 of 15

.

•.

.

|      | Ellen Bergis Nature     |                                           |     |
|------|-------------------------|-------------------------------------------|-----|
| A-15 | Preserve                | 21E10DA 1100                              | PNA |
|      | Laurel-Hallinan Open    |                                           |     |
| A-15 | Space                   | 21E10DB 10200                             | PNA |
|      | East Side of River Road |                                           |     |
| A-15 | Pathway Open Space      | 21E11CB 300                               | PNA |
| A-15 | Glenmorrie Gateway      | 21E11CB 800                               | PNA |
| A-15 | Glenmorrie Greenway     | 21E11CC 500, 21E11CC 700                  | PNA |
|      |                         | 21E10DA 8100, 21E10DA 8102, 21E10DA 8103, |     |
| A-15 | Bullock St. Open Space  | 21E10DA 8104                              | PNA |
| A-15 | Hallinan Natural Area   | 21E10DD 100, 21E10DD 1203                 | PNA |
| A-15 | Glenmorrie Park         | 21E14BD 7500                              | PNA |
| A-16 | Lake Garden Park        | 21E03CC 1000                              |     |
|      |                         | 21E10DC 4700, 21E10DC 4701, 21E10DC 4800, |     |
|      |                         | 21E10DC 10900, 21E10DC 11000, 21E10DC     |     |
|      |                         | 11100, 21E10DC 12000, 21E10DC 12100,      | (   |
| A-17 | Freepons Park           | 21E10DC 12300                             | PNA |
| A-17 | Cornell Natural Area    | 21E15BA 3100                              | PNA |
| A-17 | McVey Open Space        | 21E10CA 8101, 21E10CA 8200                | PNA |
| A-17 | Maple St. Open Space    | 21E10CB 1700                              | PNA |
| A-17 | Oak St. Open Space      | 21E10CB 4600                              | PNA |
| A-17 | Laurel St. Open Space   | 21E10CC 300, 21E10CC 700                  | PNA |
|      |                         | 21E09DB 500, 21E09DB 501, 21E09DB 600,    |     |
|      | South Shore Natural     | 21E09DB 1100, 21E09DB 1200, 21E09DB 1300, |     |
| A-18 | Area                    | 21E09DD 1500, 21E09DD 1600, 21E09DD 1700  | PNA |
| 1110 | Lost Dog Creek #1 Open_ |                                           |     |
| A-18 | Space                   | 21E09DD 2900                              | PNA |
|      | Lost Dog Creek #2 Open  |                                           |     |
| A-18 | Space                   | 21E09DD 2902                              | PNA |
| A-18 | Greentree Open Space    | 21E16AB 1500                              | PNA |
| A-18 | Greentree Park          | 21E16AB 624                               | PNA |
| A-19 | Cooks Butte Park        | 21E16C 502, 21E16CA 3100                  | PNA |
|      | Lake Oswego Municipal   | 21E16 101, 21E16A 600, 21E16AC 100,       |     |
| A-20 | Golf Course             | 21E16AC 190                               | PNA |
| A-20 | Rassekh Property        | 21E16D 1100                               | PNA |
|      |                         | 21E16D 400, 21E16D 500, 21E16AD 2800,     |     |
| A-20 | North Luscher Farm      | 21E16AD 2900                              | PNA |

• .

•

Section 18. The City Council hereby adopts the Findings and Conclusions (LU 06-0038-1630) attached as Exhibit "B".

<u>Section 19</u>. <u>Severability</u>. The provisions of this ordinance are severable. If any portion of this ordinance is for any reason held to be invalid, such decision shall not affect the validity of the remaining portions of this ordinance.

111

Ordinance No. 2462 Page 14 of 15 Read by title and enacted at the regular meeting of the City Council of the City of Lake Oswego held on <u>19</u> day of <u>December</u>, 2006.

Mayor Hammerstad, Hoffman, Graham, Groznik, McPeak, Turchi, Peterson AYES: NOES: none

ABSENT: none

ABSTAIN: <sup>none</sup>

ATTEST:

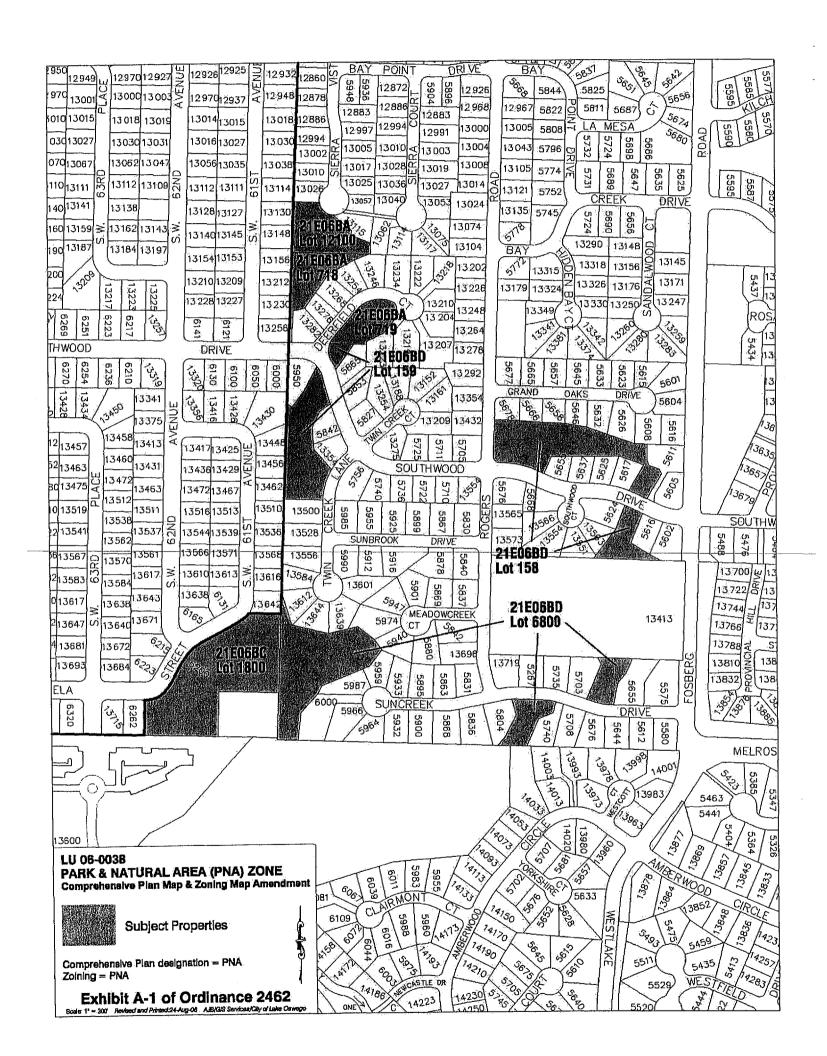
Judie Hammerstad, Mayor

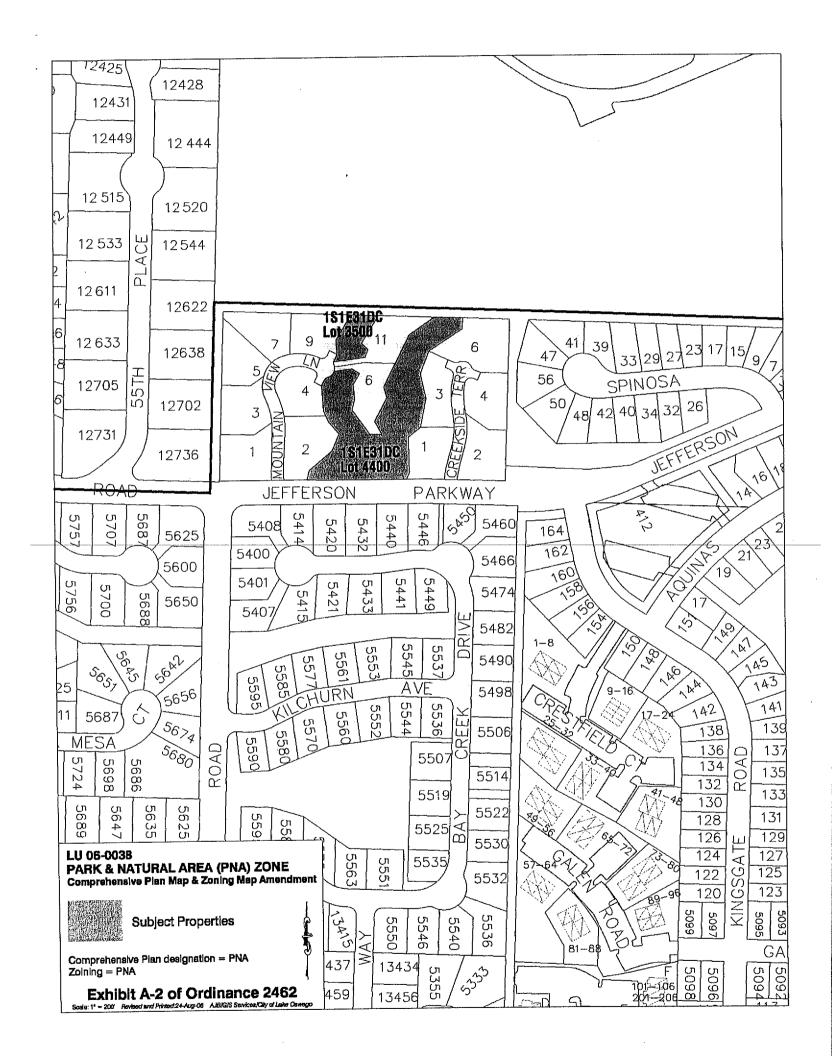
Dated: 12-20-06

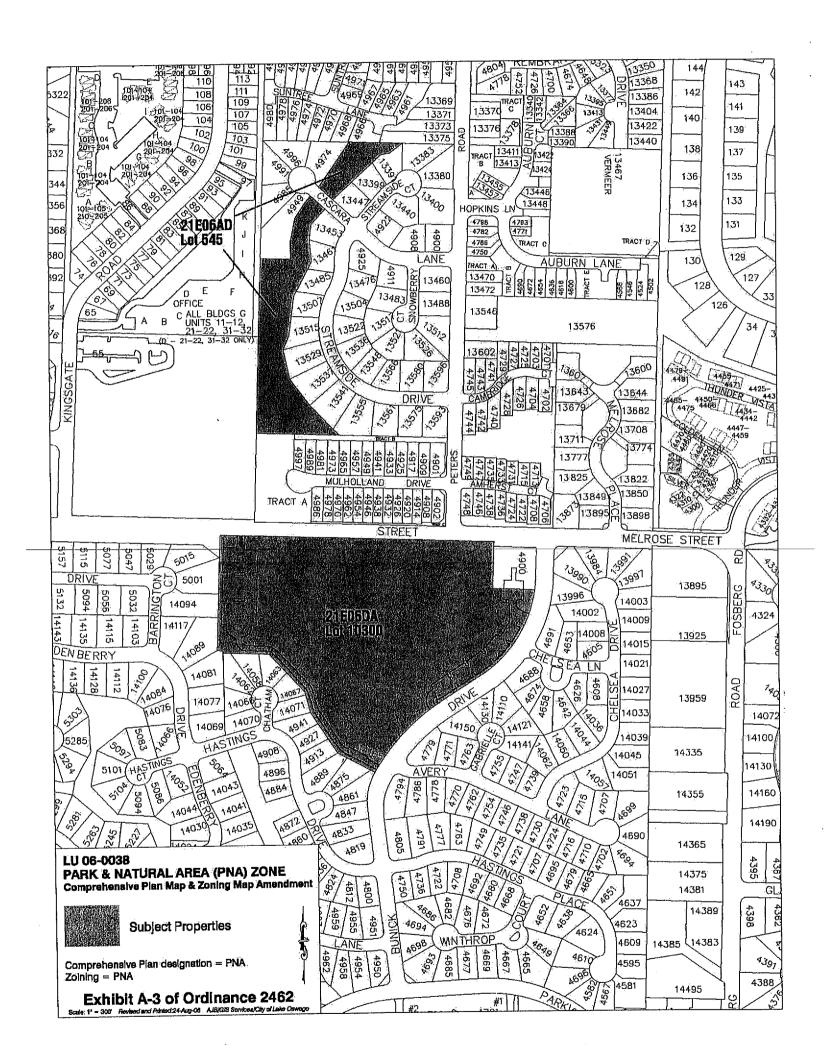
Robyn Christie, City Recorder

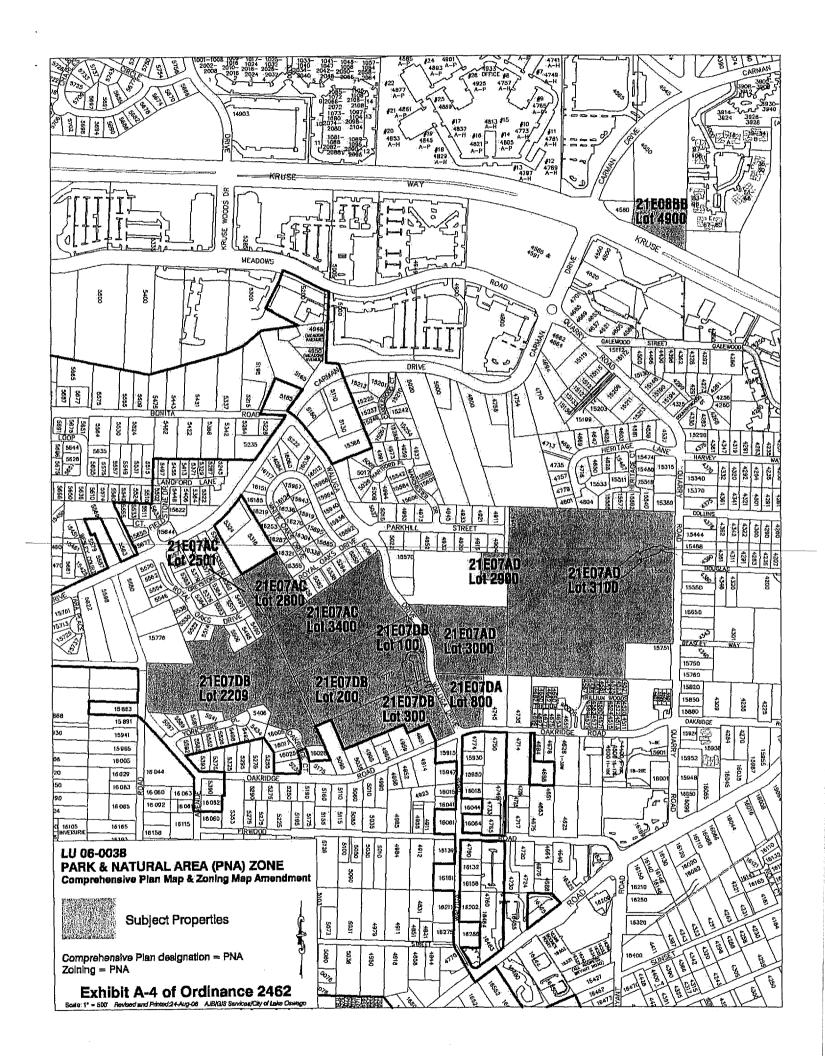
APPROVED AS TO FORM: David D. Powell, City Attorney

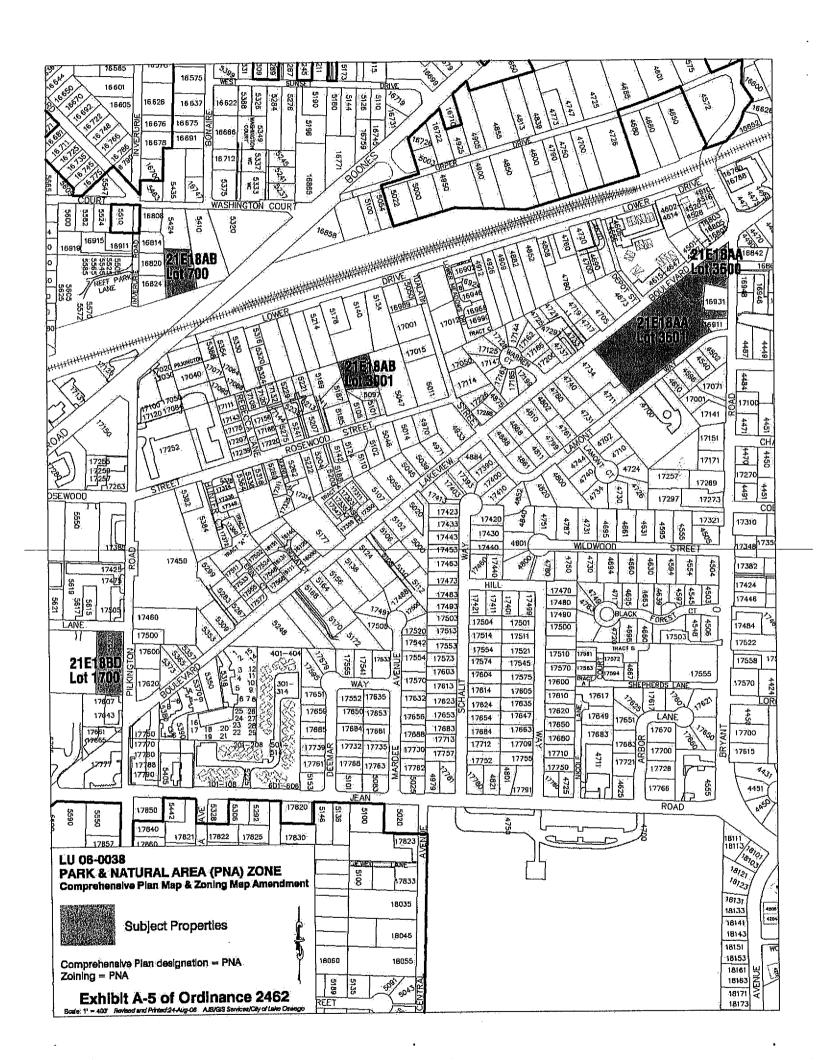
Ordinance No. 2462 Page 15 of 15

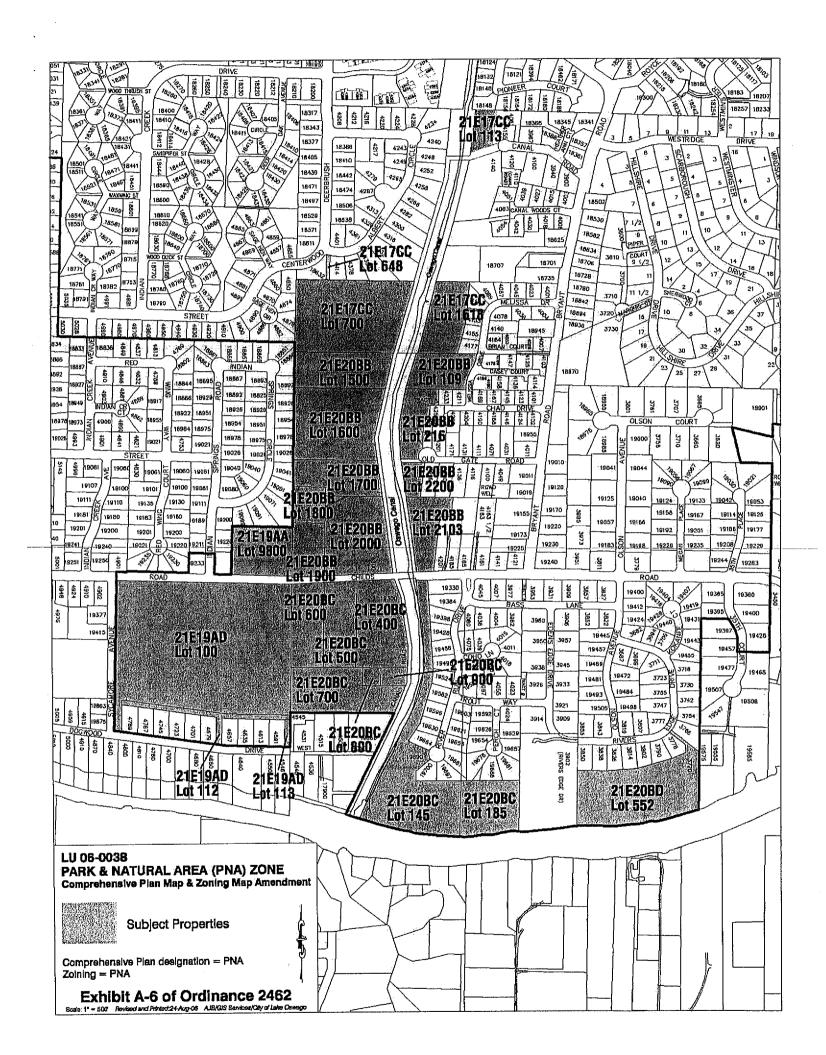








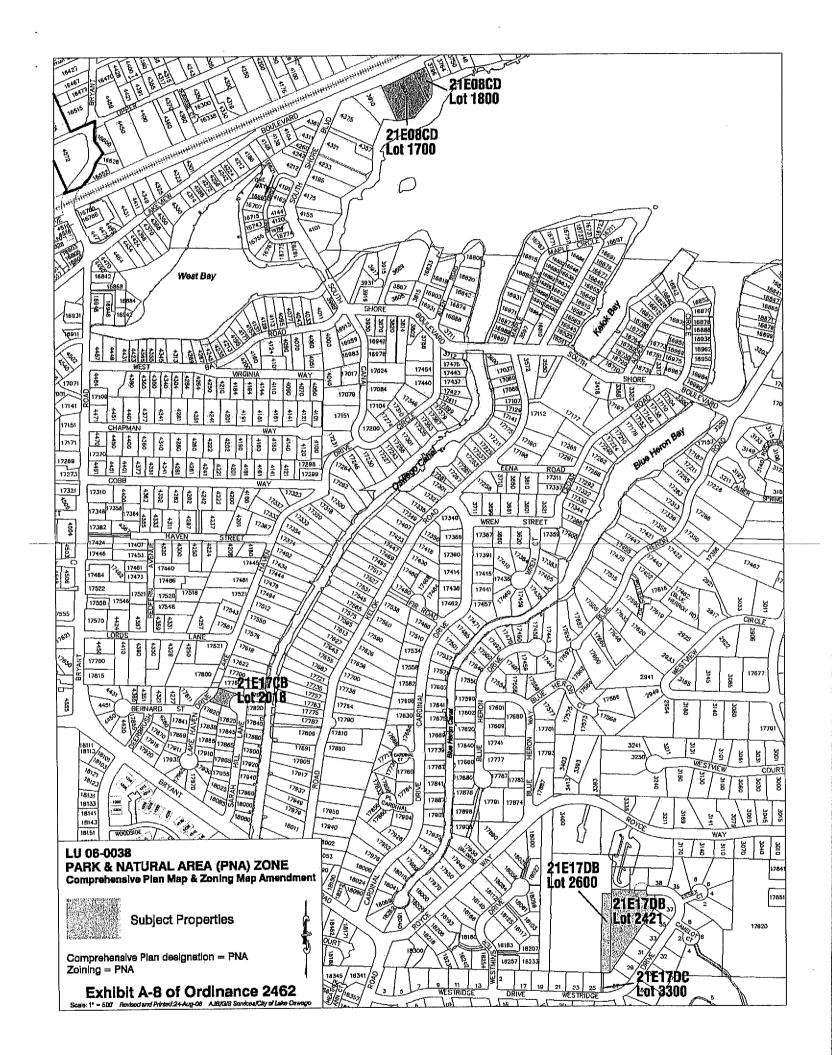


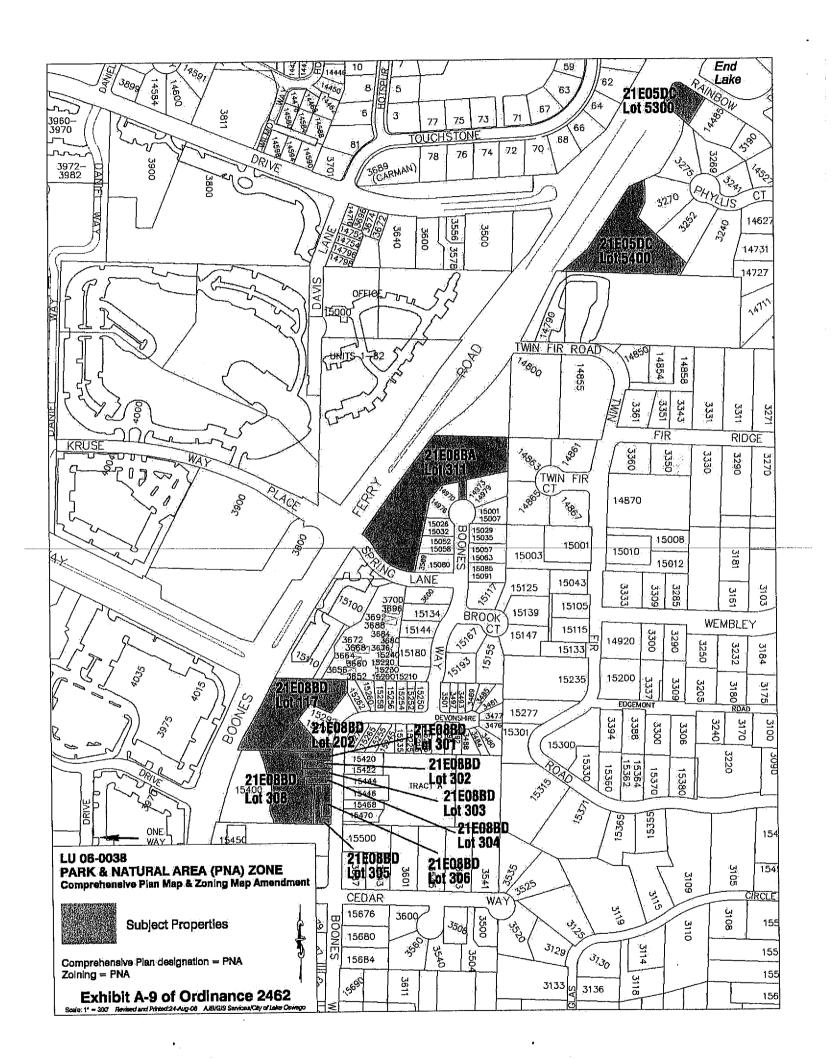


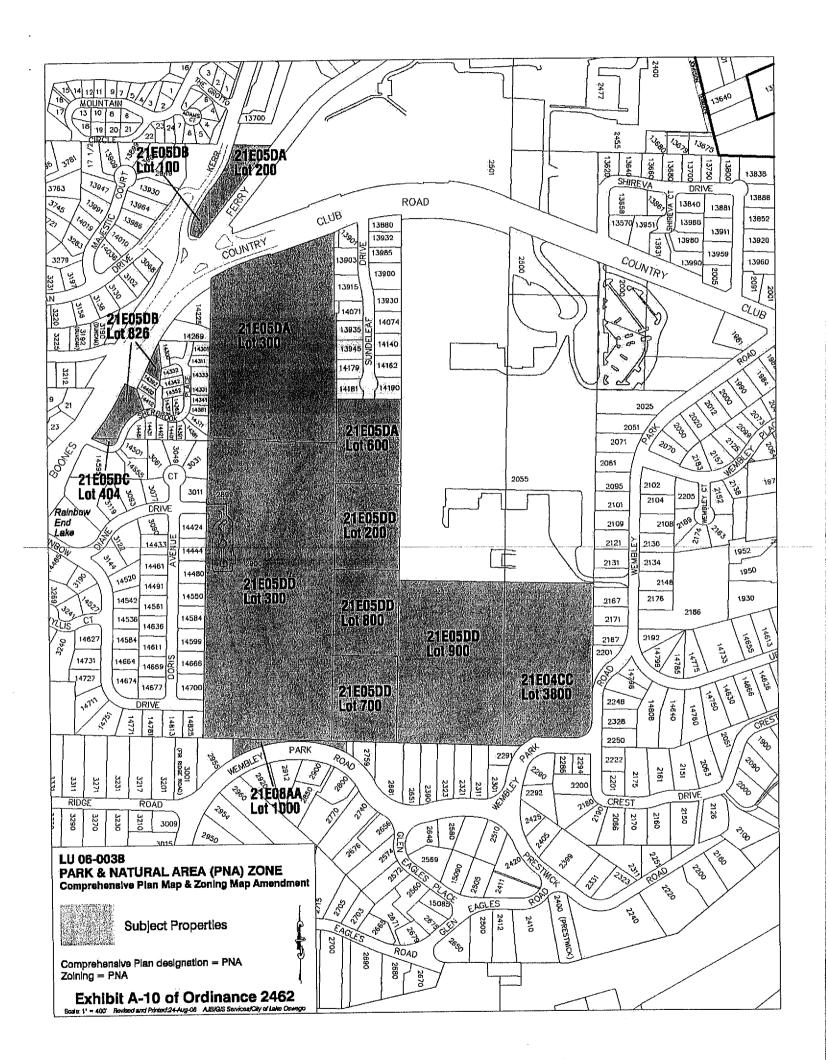
|                                                                                                                                                                                                                                                                                                                                                                                                                                                                                                                                                                                                                                                                                                                                                                                                                                                                                                                                                                                    | $\begin{array}{c ccccccccccccccccccccccccccccccccccc$                                                                                                                                                                                                                                                                                                                                                                                                                                                                                                                                                                                                                                                                                                                                                                                                                                                                                                                                                                                                 |
|------------------------------------------------------------------------------------------------------------------------------------------------------------------------------------------------------------------------------------------------------------------------------------------------------------------------------------------------------------------------------------------------------------------------------------------------------------------------------------------------------------------------------------------------------------------------------------------------------------------------------------------------------------------------------------------------------------------------------------------------------------------------------------------------------------------------------------------------------------------------------------------------------------------------------------------------------------------------------------|-------------------------------------------------------------------------------------------------------------------------------------------------------------------------------------------------------------------------------------------------------------------------------------------------------------------------------------------------------------------------------------------------------------------------------------------------------------------------------------------------------------------------------------------------------------------------------------------------------------------------------------------------------------------------------------------------------------------------------------------------------------------------------------------------------------------------------------------------------------------------------------------------------------------------------------------------------------------------------------------------------------------------------------------------------|
| 18495     5     18609     18540     0     0     0       18590     9     18631     18630     18644       18590     9     18645     18644       18645     18645     18644       18733     18728       18788     5       18788     5                                                                                                                                                                                                                                                                                                                                                                                                                                                                                                                                                                                                                                                                                                                                                  | 1800     18586       18636     18586       18636     18635       18636     18635       18636     18635       18637     18698       18698     18667       18744     18717       18744     18744       18744     18744       18744     18744       18744     18744       18744     18745       18788       18788       18789       18744       18744       18744       18744       18744       18744       18744       18744       18744       18745       18788       18789       18789                                                                                                                                                                                                                                                                                                                                                                                                                                                                                                                                                                |
| $ \begin{array}{c ccccccccccccccccccccccccccccccccccc$                                                                                                                                                                                                                                                                                                                                                                                                                                                                                                                                                                                                                                                                                                                                                                                                                                                                                                                             | 8     18811     0     18851       18831     18830     18851       18831     18830       18831     18881       18970     18970       18970     18990       18975     19030       19040     53       19040     53       19040     53       19040     53       19040     53       19040     53       19040     53       19040     53       19040     53       19040     53       19040     53       19040     53       19040     53       19040     53       19040     53       19040     53       19040     53       19040     53       19040     53       19040     53       19040     53       19040     53       19040     53       19040     53       19040     53       19040     53       19040     53       19040     53       19040     53       19040     53                                                                                                                                                                                                                                                                                   |
| State     State     State     State       19113     19116     State     State     State       19131     19134     State     State     State       19131     19134     State     State     State       19163     19158     State     State     State       19211     19214     19242     State     State       19237     19242     State     19239       19260     State     State     State       State     Stat | $\begin{array}{c c c c c c c c c c c c c c c c c c c $                                                                                                                                                                                                                                                                                                                                                                                                                                                                                                                                                                                                                                                                                                                                                                                                                                                                                                                                                                                                |
| 5710<br>5780<br>5910                                                                                                                                                                                                                                                                                                                                                                                                                                                                                                                                                                                                                                                                                                                                                                                                                                                                                                                                                               | 5500     5500     5500     5500     5500     5500     5500     5500     5500     5500     5500     5500     5500     5500     5500     5500     5500     5500     5500     5500     5500     5500     5500     5500     5500     5500     5500     5500     5500     5500     5500     5500     5500     5500     5500     5500     5500     5500     5500     5500     5500     5500     5500     5500     5500     5500     5500     5500     5500     5500     5500     5500     5500     5500     5500     5500     5500     5500     5500     5500     5500     5500     5500     5500     5500     5500     5500     5500     5500     5500     5500     5500     5500     5500     5500     5500     5500     5500     5500     5500     5500     5500     5500     5500     5500     5500     5500     5500     5500     5500     5500     5500     5500     5500     5500     5500     5500     5500     5500     5500     5500     5500     5500     5500     5500     5500     5500     5500     5500     55000     5500     5500     5500 |

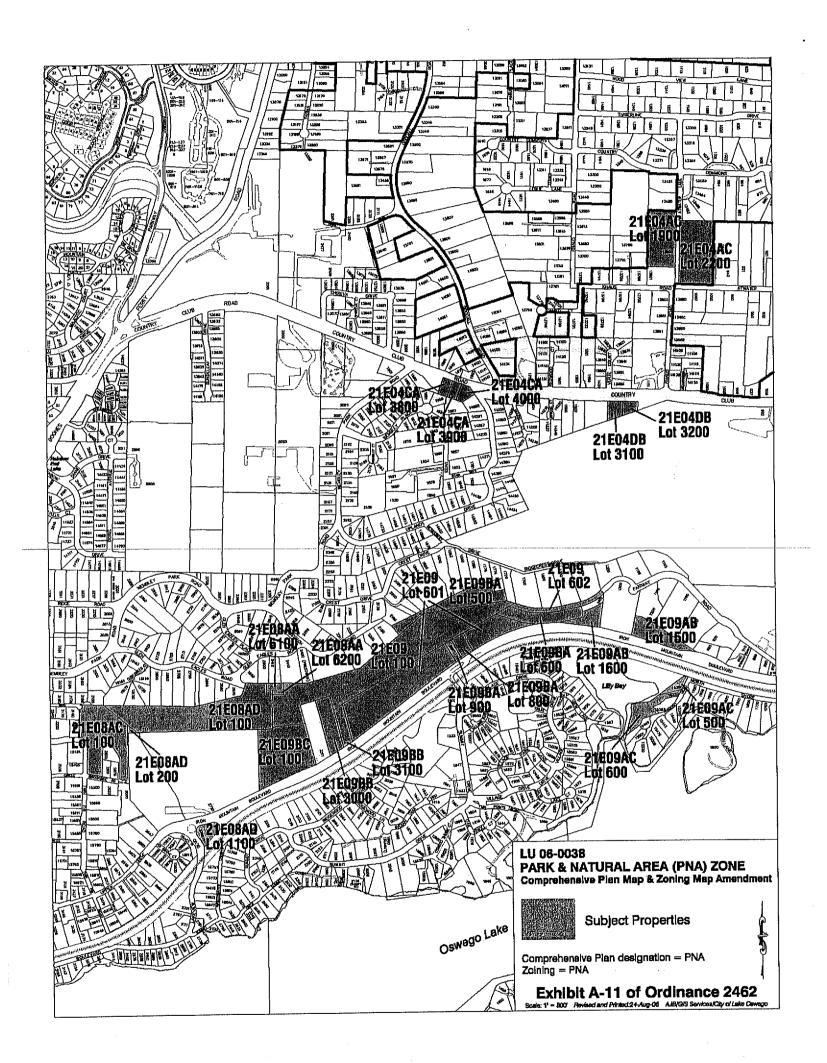
•

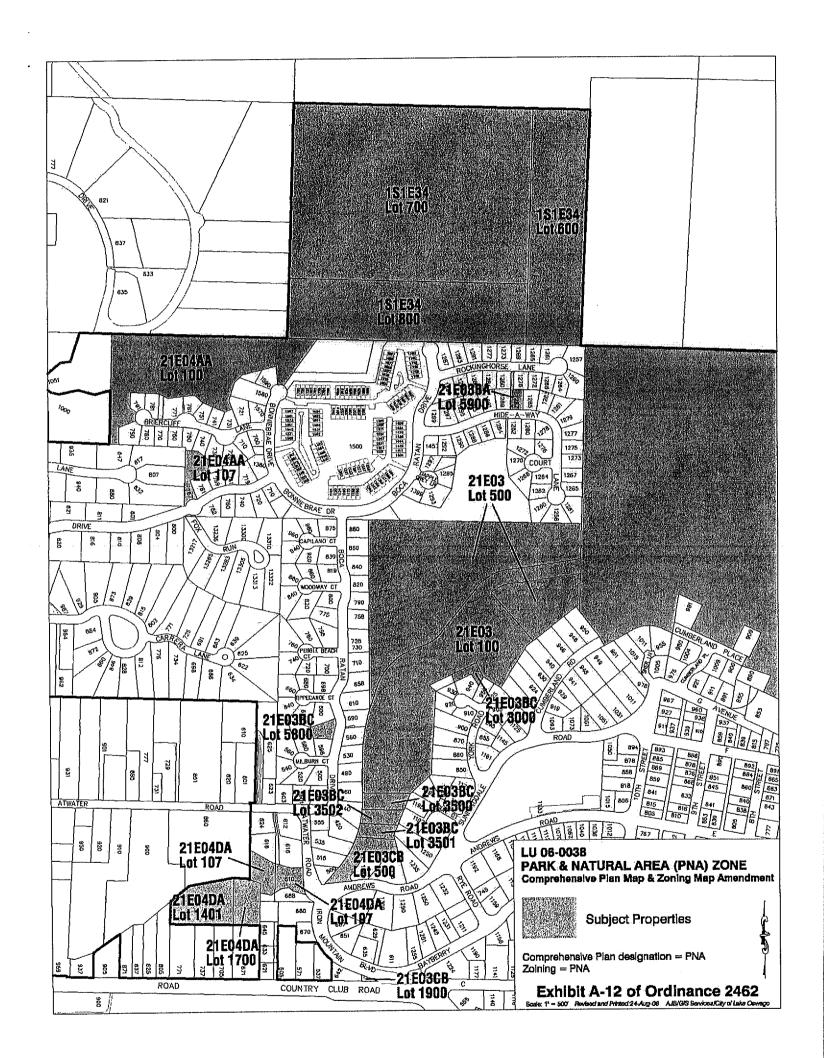
•

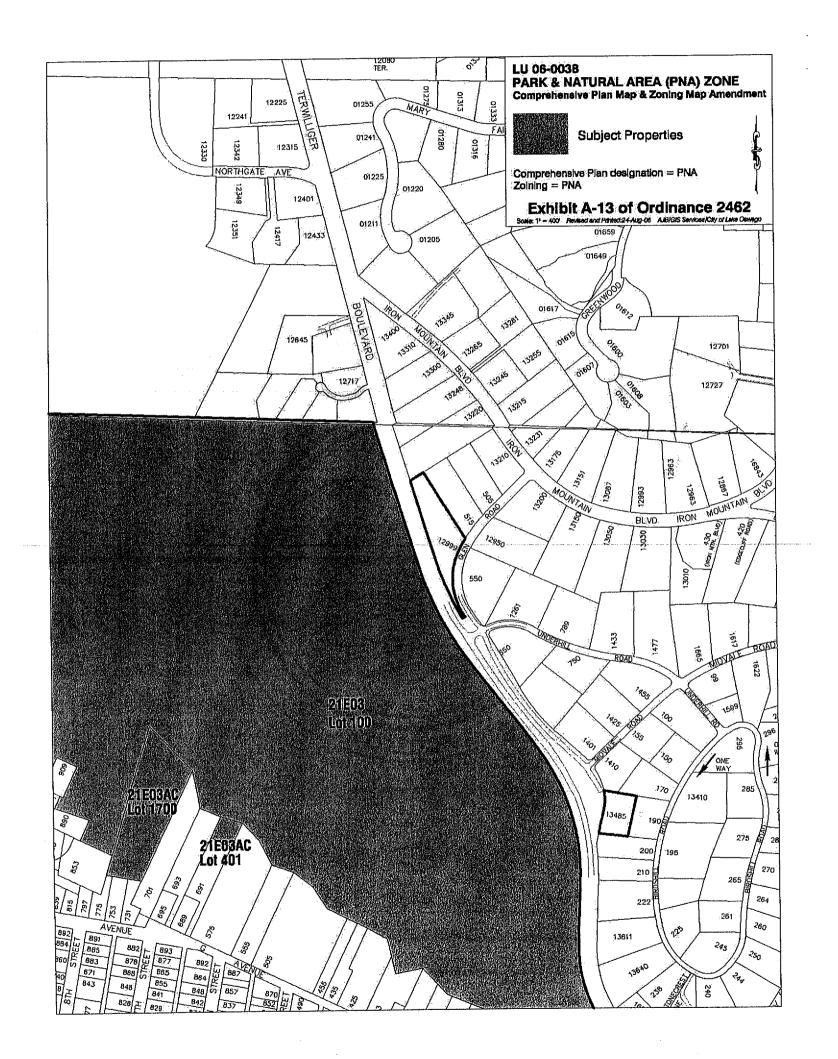




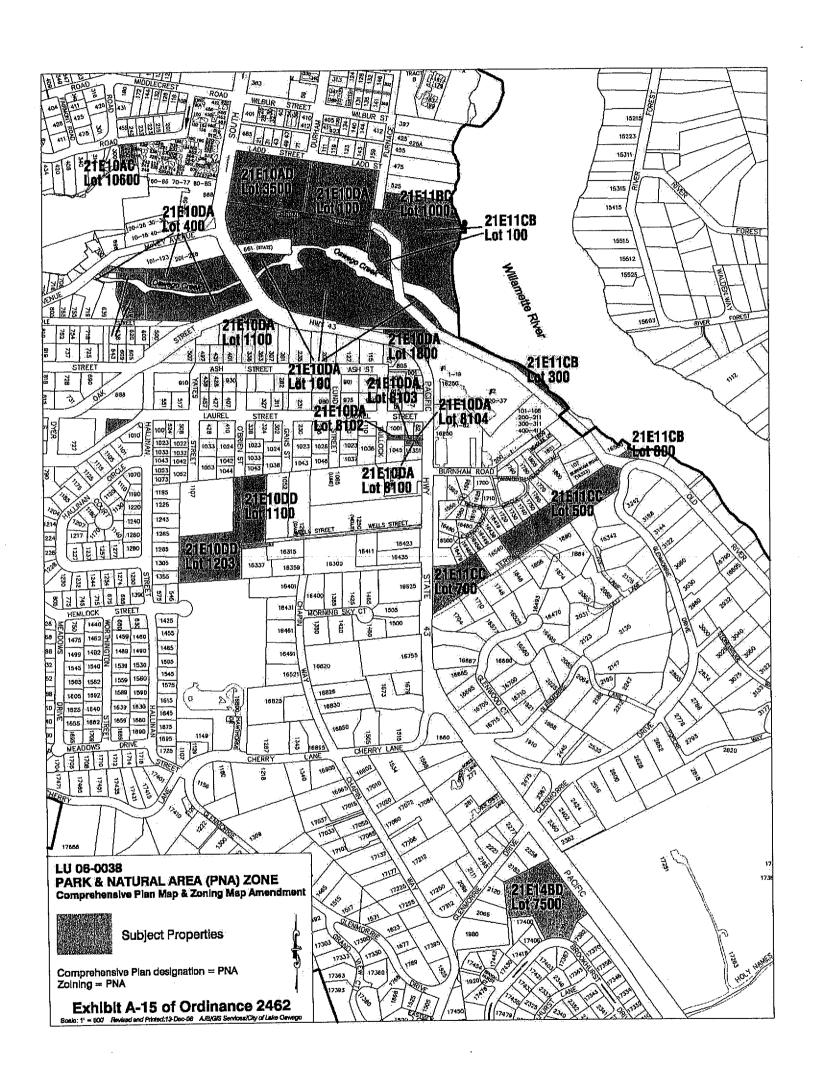


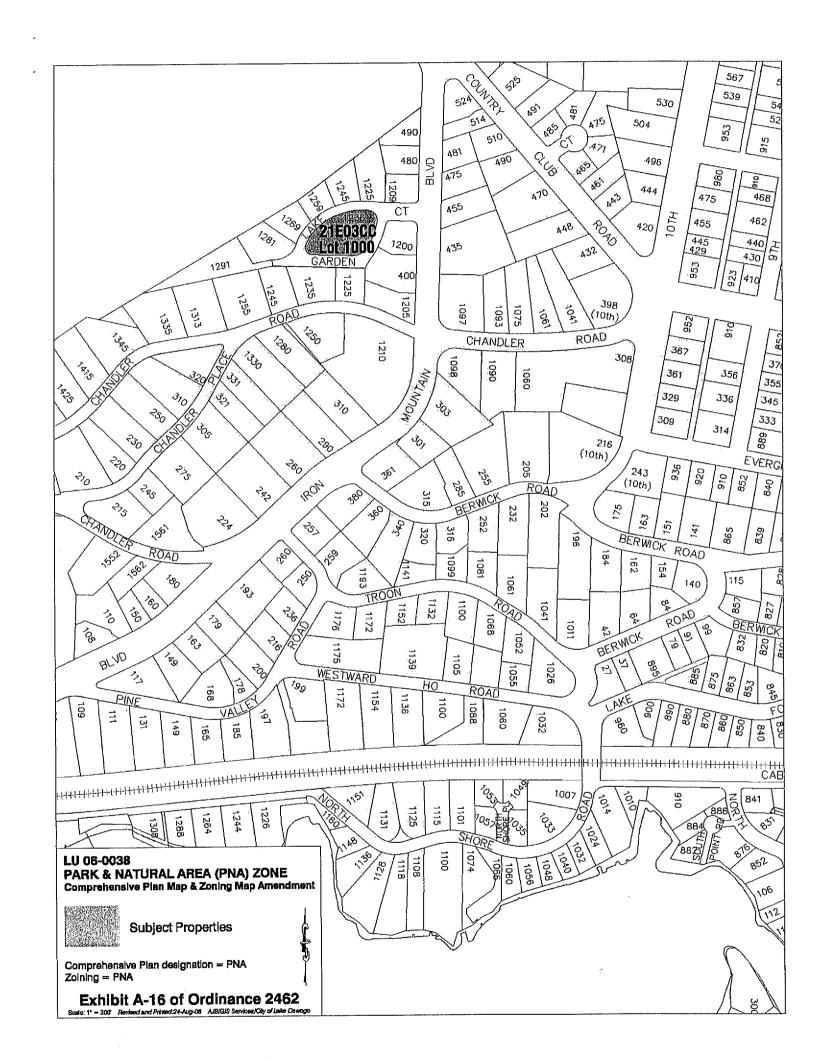


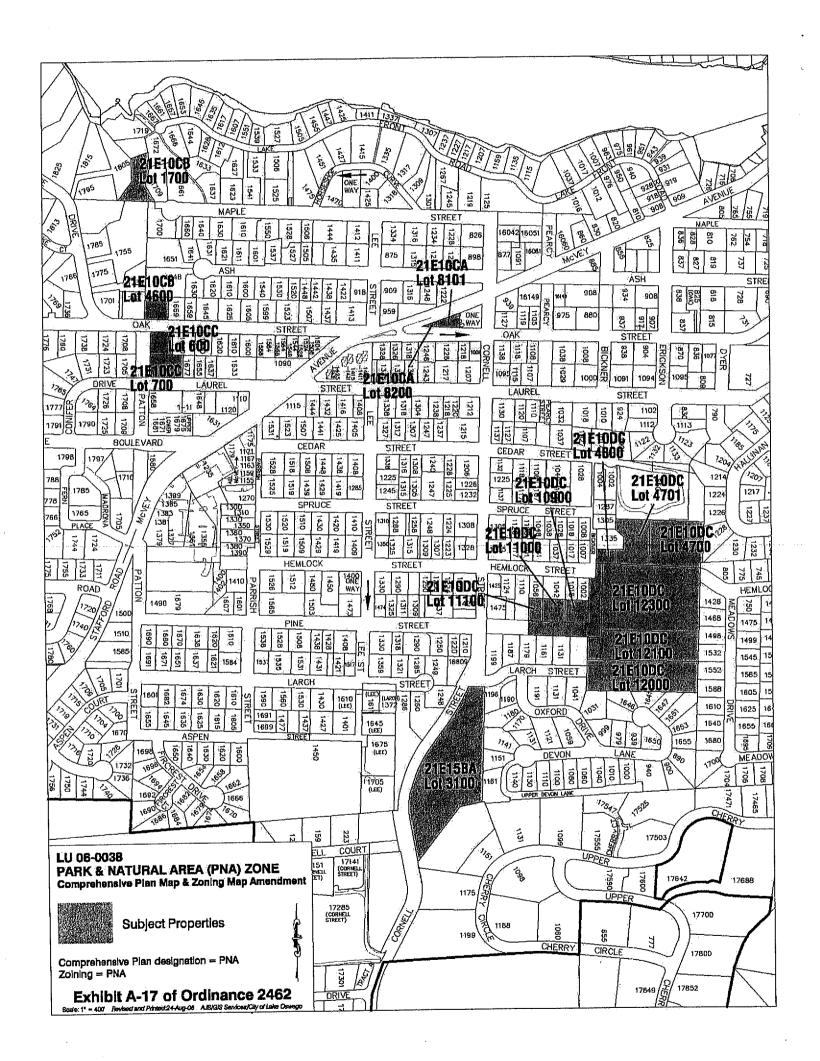


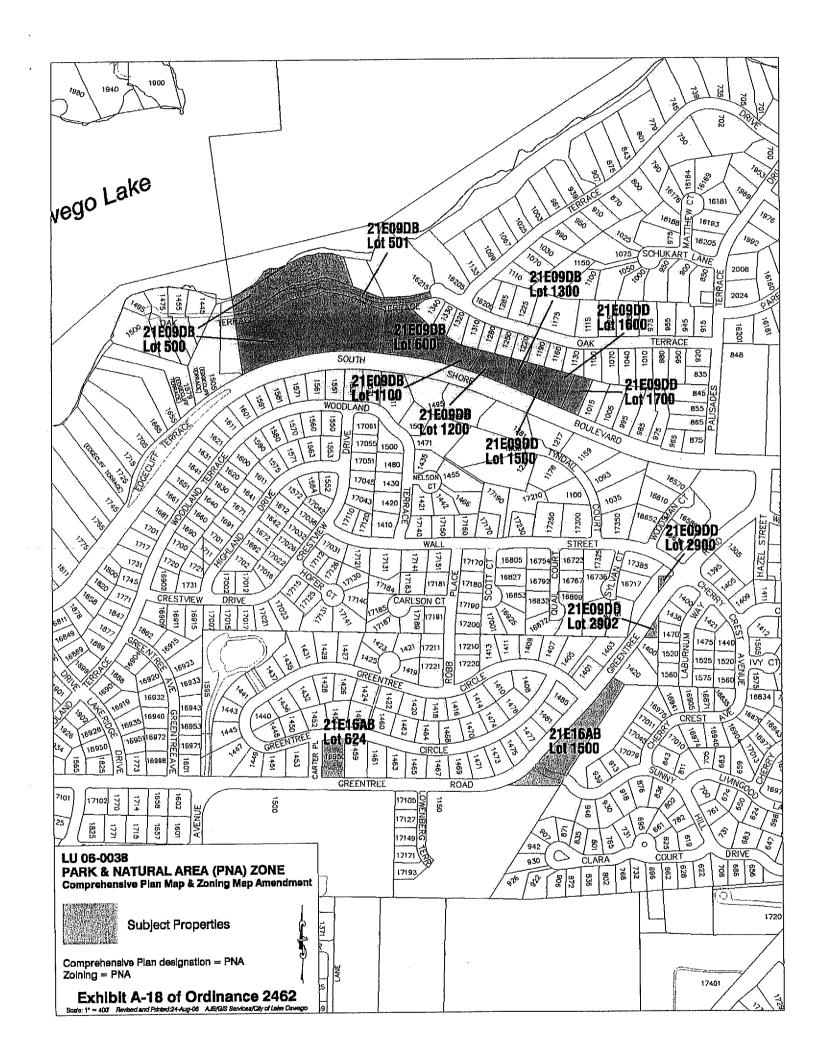


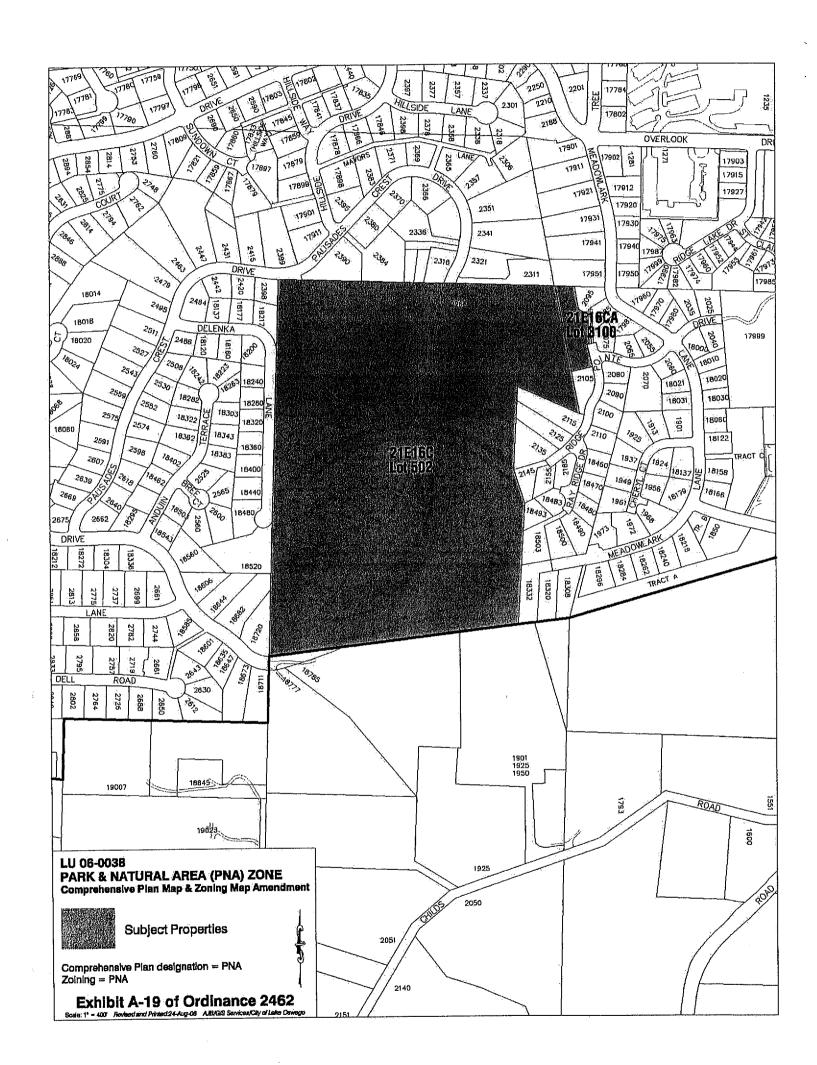


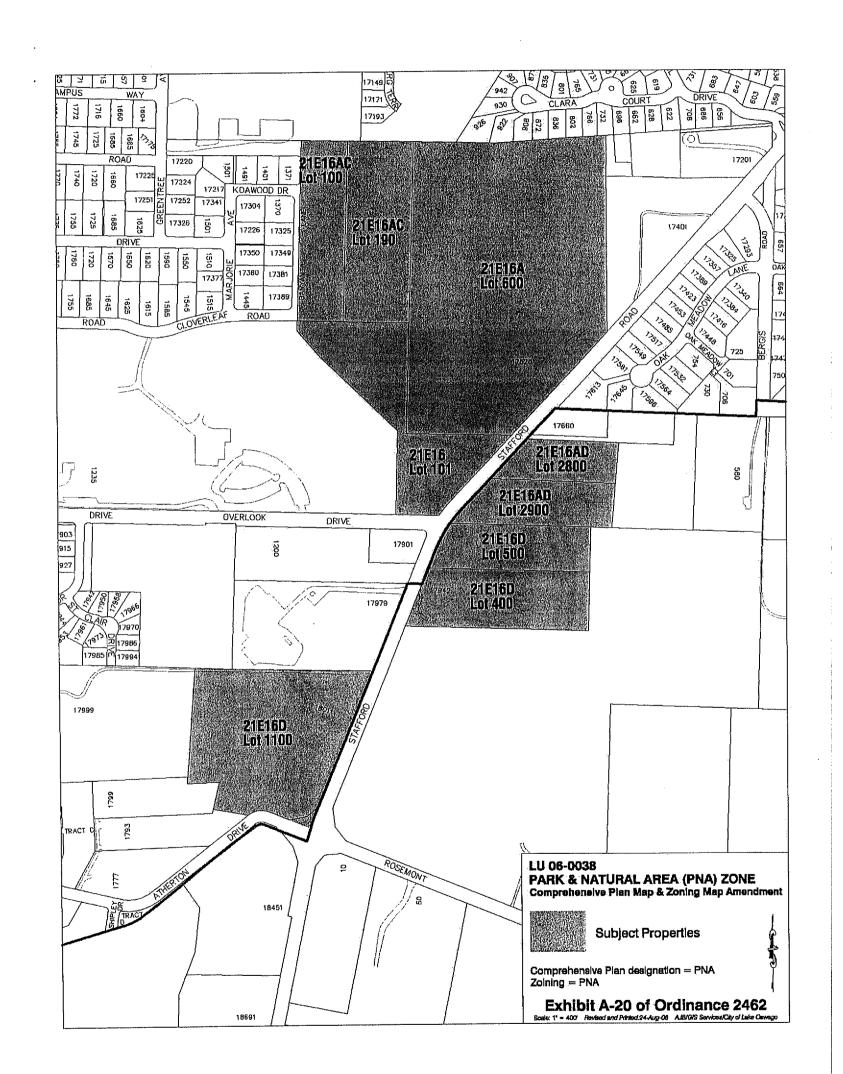












|       | · · · ·                                                                                                                                         |
|-------|-------------------------------------------------------------------------------------------------------------------------------------------------|
| • • • |                                                                                                                                                 |
| 1     | BEFORE THE CITY COUNCIL                                                                                                                         |
| 2     | OF THE CITY OF LAKE OSWEGO                                                                                                                      |
| 3     |                                                                                                                                                 |
| . 4   | A REQUEST TO AMEND THE TEXT OF )                                                                                                                |
| 5     | THE LAKE OSWEGO CODE. CHAPTER 50,LU 06-0038-1630COMMUNITY DEVELOPMENT CODE,(City of Lake Oswego)                                                |
| 6     | COMPREHENSIVE PLAN AND MAP, )<br>AND ZONING MAP TO ESTABLISH A ) FINDINGS AND CONCLUSIONS                                                       |
| 7     | PARK AND NATURAL AREA ZONE                                                                                                                      |
| 8     | (ORDINANCE NO. 2462) )                                                                                                                          |
|       | NATURE OF PROCEEDING                                                                                                                            |
| 9     | This legislative amendment proceeding is before the City Council pursuant to a                                                                  |
| 10    | recommendation by the Lake Oswego Planning Commission to do the following:                                                                      |
| 11    | 1. Comprehensive Plan Map Amendment. Creation of the Park and Natural Area                                                                      |
| 12    | (PNA) Comprehensive Plan Map designation to be applied to properties currently designated P                                                     |
| 13    |                                                                                                                                                 |
| . 14  | (Public), PK (Park), SP (Semi-Public) and OS (Open Space) and to certain properties with the                                                    |
| 15    | current residential designation of R-5, R-7.5, R-10, R-15 (Low Density Residential), R-0 and R-2                                                |
| 16    | (High Density Residential), OC/R-3 (Office Commercial/High Density Residential), IP                                                             |
| 17    | (Industrial Park) and I (Industrial).                                                                                                           |
| 18    | 2. Comprehensive Plan Text Amendment. Add a new policy to Goal 8 (Park &                                                                        |
| 19    |                                                                                                                                                 |
| 20    | Recreation) as follows:                                                                                                                         |
| 21    | "The Park and Natural Area Zone shall provide a wide range of passive and active recreational uses while protecting, preserving, conserving and |
| 22    | enhancing natural areas, greenways and parks."                                                                                                  |
| 23    | 3. Zoning Map Amendment. Creation of the PNA Zone to be applied to 81 parcels                                                                   |
| 24    | currently designed on the Zoning Map as R-5, R-7.5, R-10, R-15, R-2, OC/R-3, IP, I and R-                                                       |
| 25    | 0/EC.                                                                                                                                           |
| 26    |                                                                                                                                                 |
| Pag   | [LU-06-0038-1622] Bavid D. Powell                                                                                                               |
| •     | City Attorney - City of Lake Oswego<br>380 "A" Avenue - P.O. Box 389, Lake Oswego, Oregon 97034<br>(503) 635-0225 FAX (503) 699-7453            |

、

4. <u>Chapter 50 (Community Development Code) Text\_Amendment</u>. Amend Lake
 Oswego Code Chapter 50, Community Development Code, to add LOC Article 50.13B, Park
 and Natural Area Zone, and to make related amendments to certain current Community
 Development Code sections.
 <u>HEARINGS</u>

The Planning Commission held a public hearing and considered this proposal at its meeting of September 11, 2006. The City Council held a study session on this matter on June 13, 2006, and held public hearing and considered the Planning Commission's recommendation at its meeting of December 12, 2006.

#### 11 CRITERIA AND STANDARDS

.

| 12         | A.                     | City of Lake Oswego Comprehensive Plan          |                     |                                      |  |
|------------|------------------------|-------------------------------------------------|---------------------|--------------------------------------|--|
| 13         |                        | Goal 1: Citizen Invo                            | lvement             | Policies 1, 2 & 5                    |  |
| _          |                        | Goal 2: Land Use Pl                             | lanning             |                                      |  |
| 14         |                        | (Section 1 –                                    | Land Use Policies a | and Regulations)                     |  |
| 15         |                        |                                                 |                     | Policies 4 & 16                      |  |
| 10         |                        | Goal 8: Parks and R                             | ecreation           | Policies 1 & 12                      |  |
| 16         |                        |                                                 |                     |                                      |  |
|            | В.                     | Statewide Planning G                            | oals                |                                      |  |
| 17         |                        | Goal 1 – Citizen Involv                         | vement              |                                      |  |
| 18         | Goal 2 – Land Use Plan |                                                 |                     |                                      |  |
| 10         |                        | Goal 8 – Recreation                             | 6                   | ,                                    |  |
| 19         |                        |                                                 |                     |                                      |  |
| <b>n n</b> | С.                     | City of Lake Oswego Community Development Code: |                     |                                      |  |
| 20         |                        | LOC 50.01.010                                   | Purpose             |                                      |  |
| 21         |                        | LOC 50.05.005                                   | Zoning Districts    |                                      |  |
|            |                        | LOC 50.05.010                                   | Zoning Map          |                                      |  |
| 22         |                        | LOC 50.79.030                                   | Major Developm      | ent                                  |  |
| <b>n</b> n |                        | LOC 50.77.007                                   | Burden of Proof     |                                      |  |
| 23         |                        | LOC 50.77.030                                   | Application Proc    | edures                               |  |
| 24         |                        | LOC 50.82.005020                                | Review of Major     | Development Applications and Appeals |  |
|            |                        | LOC 50.83                                       | Hearings before     | a Hearing Body                       |  |
| 25         |                        | LOC 50.75.005                                   | Legislative Decis   |                                      |  |
| ~ ~        |                        | LOC 50.75.010                                   | Criteria for Legis  | slative Decision                     |  |
| 26         |                        |                                                 |                     |                                      |  |
| Page       | 2 -                    | FINDINGS AND CONC                               | LUSIONS (LU 06-0    | 0038-1630)                           |  |

[LU-06-0038-1622]

David D. Powell City Attorney - City of Lake Oswego 380 "A" Avenue - P.O. Box 388, Lake Oswego, Oregon 97034 (503) 635-0225 FAX (503) 699-7453

| 1 | LOC 50.75.015 | Required Notice to DLCD                     |
|---|---------------|---------------------------------------------|
|   | LOC 50.79.020 | Planning Commission Recommendation Required |
| 2 | LOC 50.79.025 | City Council Review and Decision            |

#### FINDINGS AND REASONS

3

4

10

18

As support for its decision, the City Council incorporates the staff Council Report dated November 15, 2006 for LU 06-0038 (with all exhibits), the Staff Reports of August 29 and September 28, 2006 (with all exhibits), together with the findings and conclusions of the Planning Commission, the minutes of the Planning Commission meetings of September 11, 2006, and the record of the proceedings before the City Council.

The proposed new Code language establishing the Park and Natural Area (PNA) Zone lists certain permitted uses, which would be classified as minor developments under LOC 50.79.020, as well as conditional uses, which would be classified as major developments under LOC 50.79.030. The Community Development Code provides that major development applications are automatically referred to a hearing body for a public hearing. By contrast, minor development applications may be approved or denied by staff following an opportunity for written public comment. The staff order may be appealed to a hearing body.

Under the recommended Code amendments, "Minor Park Improvements" would be permitted uses, and "Major Park Improvements" would be conditional uses. The proposed definitions to be added to LOC 50.02.005 classify facilities requiring a building permit for uses that do not occupy more than 5,000 square feet as Minor Park Improvements. Larger facilities would be Major Park Improvements.

Typically, proposals for park-related developments generate a fair amount of public
 interest, often accompanied by concern about impacts on surrounding neighborhoods. There

Page 3 - FINDINGS AND CONCLUSIONS (LU 06-0038-1630) [LU-06-0038-1622]

David D. Powsil City Attornsy - City of Lake Oswego 380 "A" Avenue - P.O. Box 369, Lake Oswego, Oregon 97034 (503) 635-0225 FAX (503) 699-7453 could be a variety of proposed facilities of somewhat less than 5,000 square feet that would
 generate such attention and that would warrant an automatic requirement for a public hearing.
 The City Council finds that, in order to enhance the opportunities for community input on
 proposals that could generate public concern, the size threshold for classification as a Major Park
 Development should be reduced from 5,000 square feet to 3,500 square feet.

It was recommended at the public hearing before the City Council that the proposed definitions of Major and Minor Park Improvements should also be amended to specify that the area of permeable surface trails would not be included in the size thresholds addressed above. The City Council incorporated this recommendation in its tentative decision. Upon review, however, it is apparent that this amendment is unnecessary because the proposed definitions specifically classify trails as Minor Park Improvements without reference to their size.

The property shown on the Zoning Map as 16540 Pacific Highway (now known as 1805 Glenmorrie Terrace), and which was formerly a part of the Glenmorrie Greenway open space area, has been sold by the city to a private party subject to restrictions requiring the restoration and maintenance of the historic Trueblood House. Consequently, the City Council finds that this property should not be included among those receiving the Park and Natural Area zone designation.

Because options for the city-owned property at 13990 Stampher Road are currently being
considered by staff pending a recommendation to the City Council, it would be premature to
apply a Park and Natural Area zone designation at this time. The Council finds that this property
should also be removed from the list of those receiving the new designation.

With the modifications addressed above, the City Council concurs with the PlanningCommission that the proposal complies with all applicable criteria.

Page 4 - FINDINGS AND CONCLUSIONS (LU 06-0038-1630) [LU-06-0038-1622]

6

David D. Powell City Attorney - City of Lake Oswago 360 "A" Avenue - P.O. Box 369, Lake Oswago, Oregon 97034 (503) 635-0225 FAX (503) 699-7453

#### 1 <u>CONCLUSION</u>

6

The City Council concludes that the Planning Commission's recommendations in LU 06 0038-1630 for Comprehensive Plan text and map amendments, Zone Map Amendments and
 Community Development Code amendments, comply with all applicable criteria and should be
 implemented, modified as follows:

Changing the proposed definitions of "Major Park Improvements" and "Minor
 Park Improvements" in LOC 50.02.005 to reduce the size threshold for determining the
 appropriate classification of facilities from 5,000 square feet to 3,500 square feet; and

2. Removing the property shown as 16540 Pacific Highway (now known as 1805
 Glenmorrie Terrace) and the property at 13990 Stampher Road from the list of properties
 receiving the Park and Natural Area designation on the Comprehensive Plan Map and Zoning

13 Map. 14 15 16 17 18 19 20 21 22 23 24 25 26 Page 5 - FINDINGS AND CONCLUSIONS (LU 06-0038-1630) [LU-06-0038-1622] David D. Powell City Attorney - City of Lake Oswego 380 ), Oregon 97034 (503) 835-0225 FAX (503) 699-7453



### CITY OF LAKE OSWEGO NOTICE OF COUNCIL DECISION

File Number:LU 06-0038 (Ordinance 2462)

Applicant: City of Lake Oswego

Location of Property: City-wide

**Date of Decision:** December 19, 2006

#### **Description of Decision:**

The City Council adopted legislative amendment to the Comprehensive Plan Map -Creation of the Park and Natural Area (PNA) description to be applied to properties designated P (Public), PK (Park), SP (Semi-Public) and OS (Open Space) and to certain properties-with-the-residential designation of R-5, R-7.5, R-10, R-15 (Low Density Residential), R-0 and R-2 (High Density Residential), OC/R-3 (Office Commercial/High Density Residential), IP (Industrial Park) and I (Industrial), on the Comprehensive Plan Map.

Comprehensive Plan Text Amendment – Add a policy under Goal 8 to recognize the PNA zone.

Zoning Map Amendment – Creation of the PNA zone to be applied to 81 parcels on the zoning map currently zoned R-5, R-7.5, R-10, R-15, R-2, OC/R-3, IP, I, and R-0/EC.

Zoning Text Amendment – Adoption of the PNA zone text in the Community Development Code (CDC) and other minor text amendments in other CDC sections to be consistent with the PNA zone.

This decision will become final unless appealed as described below under "Right to Appeal"

How to Obtain More Information: The decision is available for review. A copy may be obtained at the following address:

Lake Oswego City Recorder's Office (503) 675-3984 Lake Oswego City Hall 380 A Avenue, Third Floor P. O. Box 369 Lake Oswego, OR 97034 **Right to Appeal:** This decision may be appealed by filing a written Notice of Intent to Appeal with the State of Oregon Land Use Board of Appeals (LUBA) within 21 days of the date of the decision of <u>December 19, 2006</u>. For more information, contact LUBA at:

Land Use Board of Appeals 550 Capitol Street NE, Suite 235 Salem, OR 97301-2552 (503) 373-1265