



Department of Land Conservation and Development 635 Capitol Street, Suite 150 Salem, OR 97301-2540 (503) 373-0050 Fax (503) 378-5518 www.lcd.state.or.us

NOTICE OF ADOPTED AMENDMENT

05/04/2009

TO: Subscribers to Notice of Adopted Plan or Land Use Regulation Amendments
FROM: Larry French, Plan Amendment Program Specialist
SUBJECT: City of Happy Valley Plan Amendment DLCD File Number 001-09

The Department of Land Conservation and Development (DLCD) received the attached notice of adoption. Due to the size of amended material submitted, a complete copy has not been attached. A Copy of the adopted plan amendment is available for review at the DLCD office in Salem and the local government office.

Appeal Procedures*

DLCD ACKNOWLEDGMENT or DEADLINE TO APPEAL: Friday, May 15, 2009

This amendment was submitted to DLCD for review prior to adoption. Pursuant to ORS 197.830(2)(b) only persons who participated in the local government proceedings leading to adoption of the amendment are eligible to appeal this decision to the Land Use Board of Appeals (LUBA).

If you wish to appeal, you must file a notice of intent to appeal with the Land Use Board of Appeals (LUBA) no later than 21 days from the date the decision was mailed to you by the local government. If you have questions, check with the local government to determine the appeal deadline. Copies of the notice of intent to appeal must be served upon the local government and others who received written notice of the final decision from the local government. The notice of intent to appeal must be served and filed in the form and manner prescribed by LUBA, (OAR Chapter 661, Division 10). Please call LUBA at 503-373-1265, if you have questions about appeal procedures.

- *<u>NOTE:</u> THE APPEAL DEADLINE IS BASED UPON THE DATE THE DECISION WAS MAILED BY LOCAL GOVERNMENT. A DECISION MAY HAVE BEEN MAILED TO YOU ON A DIFFERENT DATE THAT IT WAS MAILED TO DLCD. AS A RESULT, YOUR APPEAL DEADLINE MAY BE EARLIER THAN THE ABOVE DATE SPECIFIED.
- Cc: Justin Popilek, City of Happy Valley Gloria Gardiner, DLCD Urban Planning Specialist Jennifer Donnelly, DLCD Regional Representative

<paa> YA



E 2 DLCD	Received on
	04/27/2009
Notice of Adopti	on 📃
THIS FORM <u>MUST BE MAILED</u> TO DLCD WITHIN 5 WORKING DAYS AFTER THE FINAL DECISI PER ORS 197.610, OAR CHAPTER 660 - DIVISION 18	ON A TO DI CEQUE ONIM
Jurisdiction: CITY OF HAPPY VALLEY	Local file number: CPA-03-09/ANN-01-09
Date of Adoption: APRIL 21, 2009	Date Mailed: March 2, 2009
Was a Notice of Proposed Amendment (Form 1) mai	led to DLCD? Select oneDate:
Comprehensive Plan Text Amendment	Comprehensive Plan Map Amendment
Land Use Regulation Amendment	I Zoning Map Amendment
New Land Use Regulation	X Other: ANNEXATION
Summarize the adopted amendment. Do not use te	chnical terms. Do not write "See Attached".
THE CITY OF HAPPY VALLEY CITY COUNCIL APPROVED A PROPOSAL TO ANNE. WHICH ARE CURRENTLY LOCATED IN UNINCORPORATED CLACKAMAS COUNT COMPREHENSIVE PLAN (EHVCP) AREA AND WILL BE LEGISLATIVELY REZONED APPLICABLE CITY DESIGNATION/ZONE AT TIME OF THE EHVCP ADOPTION. THI INCORPORATING AN ORDINANCE TO AMEND THE CITY'S COMPREHENSIVE PLA CITY'S MUNICIPAL CODE HAS PROVISIONS FOR THIS ACTION AND INCLUDES A DESIGNATIONS.	Y. TWO OF THESE PROPERTIES ARE WITHIN THE CITY'S EAST HAPPY VALLEY FROM THE EXISTING CLACKAMAS COUNTY DESIGNATION/ZONE TO THE E REMAINING EIGHT PROPERTIES WERE LEGISLATIVELY REZONED BY IN MAP/ZONING MAP WITHIN THE PROPOSAL. SECTION 16.40.080 OF THE
Does the Adoption differ from proposal? Please sele	
Originally, all properties proposed for	
of this proposal. However two remain co will rezone the two properties located	
adoption.	
Plan Map Changed from: R-10, R-15, RRFF-5, VR-57, OA, EFU Zone Map Changed from: R-10, R-15, RRFF-5, VR-57, OA, EFU Location: SEVERAL LOCATIONS	to: R-5,R-10,R-15,MUC,IPU to: R-5,R-10,R-15,MUC,IPU Acres Involved: ^{28.94}
Specify Density: Previous:	New:
Applicable statewide planning goals:	
1 2 3 4 5 6 7 8 9 10 11 x x	$\begin{array}{cccccccccccccccccccccccccccccccccccc$
Was an Exception Adopted? 🔲 YES 🖾 NO	
Did DLCD receive a Notice of Proposed Amendment	•••
45-days prior to first evidentiary hearing?	X Yes No
If no, do the statewide planning goals apply?	
If no, did Emergency Circumstances require immedia	ate adoption?
DLCD file No. 001-09 (17401) [15489]	

Please list all affected State or Federal Agencies, Local Governments or Special Districts: CLACKAMAS COUNTY, METRO

Local Contact: JUSTIN POPILEK	Phone: (503)783-3810 Extension:
Address: 16000 SE MISTY DRIVE	Fax Number: 503 -658 5174
City: HAPPY VALLEY OR Zip: 97086	E-mail Address: justinp@ci.happy-valley.or.us

ADOPTION SUBMITTAL REQUIREMENTS

This form <u>must be mailed</u> to DLCD <u>within 5 working days after the final decision</u> per ORS 197.610, OAR Chapter 660 - Division 18.

1. Send this Form and TWO Complete Copies (documents and maps) of the Adopted Amendment to:

ATTENTION: PLAN AMENDMENT SPECIALIST DEPARTMENT OF LAND CONSERVATION AND DEVELOPMENT 635 CAPITOL STREET NE, SUITE 150 SALEM, OREGON 97301-2540

- 2. Electronic Submittals: At least one hard copy must be sent by mail or in person, but you may also submit an electronic copy, by either email or FTP. You may connect to this address to FTP proposals and adoptions: webserver.lcd.state.or.us. To obtain our Username and password for FTP, call Mara Ulloa at 503-373-0050 extension 238, or by emailing mara.ulloa@state.or.us.
- 3. <u>Please Note</u>: Adopted materials must be sent to DLCD not later than **FIVE (5) working days** following the date of the final decision on the amendment.
- 4. Submittal of this Notice of Adoption must include the text of the amendment plus adopted findings and supplementary information.
- 5. The deadline to appeal will not be extended if you submit this notice of adoption within five working days of the final decision. Appeals to LUBA may be filed within **TWENTY-ONE** (21) days of the date, the Notice of Adoption is sent to DLCD.
- . 6. In addition to sending the Notice of Adoption to DLCD, you must notify persons who participated in the local hearing and requested notice of the final decision.
- 7. Need More Copies? You can now access these forms online at http://www.lcd.state.or.us/. Please print on <u>8-1/2x11 green paper only</u>. You may also call the DLCD Office at (503) 373-0050; or Fax your request to: (503) 378-5518; or Email your request to mara.ulloa@state.or.us ATTENTION: PLAN AMENDMENT SPECIALIST.

http://www.lcd.state.or.us/LCD/forms.shtml

Updated November 27, 2006

ORDINANCE NO. 387 CITY OF HAPPY VALLEY

AN ORDINANCE ANNEXING TERRITORY INTO THE CITY OF HAPPY VALLEY, OREGON AND THE NORTH CLACKAMAS PARKS AND RECREATION DISTRICT, WITHDRAWING SAID TERRITORY FROM THE CLACKAMAS COUNTY ENHANCED LAW ENFORCEMENT DISTRICT, AND AMENDING OFFICIAL MAP EXHIBIT 11 OF THE CITY OF HAPPY VALLEY LAND DEVELOPMENT ORDINANCE NO. 97.

WHEREAS, pursuant to ORS 222.125 the City of Happy Valley received petitions signed by 100 percent of the owners of 100 percent of the properties with 100 percent of the assessed value of territory requesting annexation (ANN-01-09/CPA-03-09); and

WHEREAS, the proposed annexation territory consists of 10 tax lots totaling 28.94 acres of land adjacent to existing City boundaries; and

WHEREAS, the specific tax lots to be annexed include:

12E34D01600, 12E34DD01800, 13E31C01400, 22E02DA00100, 22E03AA00300, 22E03AA00400, 22E03AA00500, 23E07B00800, 13E31C01100, 13E31D01800; and

WHEREAS, the City provided notice that the City Council would consider the annexation petitions, consistent with the applicable notice requirements of (1) applicable provisions of Metro Code Chapter 3.09, (2) Section 2(d) of the Urban Growth Management Agreement dated June 19, 2001, and (3) applicable state law requirements; and

WHEREAS, the City has adopted an expedited decision process for annexations consistent with Metro Code Chapter 3.09.045; and

WHEREAS, pursuant to Section 16.40.080 of the Happy Valley Municipal Code, eight of the 10 Tax Lots proposed for annexation will be legislatively rezoned from Clackamas County to "equivalent" Happy Valley zoning designations; and

WHEREAS, the City Council considered the proposed annexation and Comprehensive Plan map/Zoning map amendment at its regularly scheduled City Council meeting on April 21, 2009; and

WHEREAS, the Council finds that the proposed annexation is consistent with the City's Urban Growth Management Agreement and the approval of the voters and the consents of affected property owners; and

Annexation and Comprehensive Plan Map/Zoning Map Amendment ANN-01-09/CPA-03-09

Ordinance #387

Now, therefore, based on the foregoing,

THE CITY OF HAPPY VALLEY ORDAINS AS FOLLOWS:

- <u>Section 1.</u> The City Council declares the territory described in Exhibit B, and depicted in Exhibit A is annexed to Happy Valley effective 30 days after approval of this ordinance.
- <u>Section 2.</u> The City of Happy Valley declares through the legislative process that the following city zoning designations shall apply to eight of the Tax Lots proposed for annexation, as pursuant to Section 16.40.080 of the Happy Valley Municipal Code:

12E34D01600- Medium Density Residential (R-10) 12E34DD01800- Medium-Low Density Residential (R-15) 13E31C01100- Residential 5,000 square feet (R-5) 13E31C01400- Residential 5,000 square feet (R-5) 22E02DA00100- Institutional and Public Use (IPU) 22E03AA00300- Mixed Use Commercial (MUC) 22E03AA00400- Mixed Use Commercial (MUC) 22E03AA00500- Mixed Use Commercial (MUC)

- <u>Section 3.</u> The City Council adopts the Annexiation Application and Comprehensive Plan Map/Zoning Map Amendment (ANN-01-08/CPA-03-09) and the associated Staff Report to the City Council dated April 21, 2009
- Section 4. The territory described in Exhibit B, and depicted in Exhibit A is hereby annexed to the North Clackamas Parks and Recreation District and is withdrawn from the Clackamas County Enhanced Law Enforcement District effective 30 days from the approval of this ordinance.

Section 5. As a condition for the annexation of each property in the territory described in Exhibit B, the property owners, on behalf of themselves, their heirs, successors and assigns, waive their right(s) of remonstrance against the creation of any Local Improvement District created consistent with ORS Chapter 223 and/or Happy Valley Municipal Code Chapter 3.12 for a period of ten (10) years from the effective date of the annexation.

Section 6.

The City Recorder is directed to:

1. File a copy of this Ordinance and the statements of consent to annexation consistent with ORS 222.180 with the Secretary of State and Department of Revenue;

Annexation and Comprehensive Plan Map/Zoning Map Amendment ANN-01-09/CPA-03-09

2 Ordinance #387

- 2. Mail a copy of this ordinance to Metro including the required fee consistent with Metro Code Chapter 3.09.030(e); and
- 3. Mail a copy of this Ordinance to Clackamas County and any other necessary parties consistent with Metro Code Chapter 3.09.030(e).

READ for the first time at the regular meeting of the City Council of the City of Happy Valley, Oregon, on April 21, 2009 and read for the second time on April 21, 2009, and adopted by a unanimous vote of the members of the City Council of the City of Happy Valley, Oregon.

CITY OF HAPPY VALLEY

Mayor Rob Wheeler

ATTEST: Marylee Walden, City Recorder

Annexation and Comprehensive Plan Map/Zoning Map Amendment ANN-01-09/CPA-03-09

3 Ordinance #387

HAPPY VALLEY, OREGON Resolution No. 5-13

A RESOLUTION OF THE CITY OF HAPPY VALLEY, OREGON ESTABLISHING AN EXPEDITED DECISION PROCESS FOR ANNEXATIONS PURSUANT TO METRO CODE CHAPTER 3.09.045.

WHEREAS, Metro Code Chapter 3.09.045 authorizes cities to establish an expedited decision process for annexations that are supported by the written consent of at least 100 percent of the property owners and 50 percent of the electors of the proposed annexation territory; and

WHEREAS, it is the current policy of the City of Happy Valley to only annex residential properties of consenting land owners; and

WHEREAS, the City wishes to have the option to annex territories pursuant to Metro Code Chapter 3.09.045; and

WHEREAS, there are no impediments to taking advantage of the expedited decision process in the City of Happy Valley Municipal Code.

NOW THEREFORE, BE IT RESOLVED BY THE CITY COUNCIL FOR THE CITY OF HAPPY VALLEY:

Section 1. The City shall, when it deems appropriate, conduct annexations pursuant to the expedited decision process outlined in Metro Code Chapter 3.09.045.

Section 2. The City reserves the right not to utilize the expedited decision process of Metro Code Chapter 3.09.045.

- 11 · 11
- || ||
- // //
- // //
- // //

CITY OF HAPPY VALLEY RESOLUTION NO. 05-13

Exhibit #

P43

Section 4. This Resolution shall take effect immediately upon its adoption by the City Council and approval by the Mayor.

PASSED by City Council on this 7th day of June, 2005.

Approved by the Mayor on this 7th day of June, 2005.

Eugene Grant Mayor

Attest Marylee Walden

City Recorder

.

CITY OF HAPPY VALLEY RESOLUTION NO. 05-13

2 Exhibit # D

P44

CITY OF HAPPY VALLEY ANNEXATION NO. ANN-01-09 AREA "A"

Legal Description

A tract of land situated in Section 34, T1S, R2E, W.M., Clackamas County, Oregon and more particularly described as follows:

Beginning at the southeast corner of Lot 14, Block 2, in the plat of Amaron Heights, Plat No. 2264;

- 1. Thence North 76° 57' 02" West, along the south line of said Plat, 802.88 feet more or less to the northeast corner of lot 6, in the plat of J. Charles Downs, Plat No. 2543;
- Thence South 35° 30' West, along the east line of said plat, 457.70 feet to the northwest corner of a tract of land (12E34D01601) as recorded in Deed Instrument No. 2000-04979 (Parcel 1) and the existing city limits of the City of Happy Valley;
- 3. Thence South 61° 28' East, along said city limits and the north line of said tract and it's easterly extension, 260 feet to the northeast corner of a tract of land (12E34D01602), as recorded in Deed Instrument No. 2000-024790;
- 4. Thence South 26° 38' West, along said city limits, 150 feet more or less (scaled distance as noted on assessors map 12E34D), to the north line of S.E. Sunnyside Road;
- 5. Thence Easterly, along said city limits and said north line, 520 feet more or less (scaled distance as noted on assessors map 12E34D), to the point of intersection with the west line of a tract of land (22E3AB00201) as recorded in Deed Instrument No. 79-32747;
- 6. Thence (leaving said city limits), North 18° 30' East, along the west line of said tract, 130 feet more or less to the northwest corner of said tract;
- 7. Thence South 70° East, along the north line of said tract and it's easterly extension, 253,44 feet:
- 8. Thence North 19° 30' East, 363 feet to the west line of S.E. 117th Avenue (a 40 foot R/W) and the existing city limits of the City of Happy Valley;
- 9. Thence North, along said west line and the existing city limits of the City of Happy Valley, 333.4 feet to the northeast corner of a tract of land (12E34D01600 and 1600E1) as recorded in Deed Instrument No. 78-27969;
- 10. Thence North 76° 57' 02" West, along the north line of said tract, 5 feet more or less to the point of beginning.

Note: All deed instrument numbers are Clackamas County records. All tax map and tax lot numbers are for reference only and are not to be considered part of the legal description.

CITY OF HAPPY VALLEY ANNEXATION NO. ANN-01-09 AREA "B"

Legal Description

A tract of land situated in Section 34, T1S, R2E, W.M., Clackamas County, Oregon and more particularly described as follows:

Beginning at the common section corner of Sections 34 and 35, T1S, R2E, W.M. and Sections 2 and 3, T2S, R2E, W.M.;

- Thence North 89° 21'12" West, along the common line of said Sections 3 and 34, 20 feet to the west line of S.E. 122nd Avenue (a 50 foot R/W to the north and a 60 foot R/W to the south) and the existing city limits of the City of Happy Valley;
- 2. Thence North, along said city limits and west line, 318.26 feet to the true point of beginning;

3. Thence (leaving said city limits) North 89° 46' West, 396.20 feet, to the northwest corner of a tract of land (12E34DD01800), as recorded in deed instrument no.89-13253;

- 4. Thence South 0° 20' 43" East, along the west line of said tract, 145.20 feet to a point on the north line of the Plat of Stephens Meadows, Plat No. 2958, said point being South 89°21'12" East and 59.92 feet in distance from the northwest corner of Lot 2 in said Plat;
- 5. Thence South 89°21'12" East, along the south line of said tract & the north line of said plat and its easterly extension, 263.20 feet;
- 6. Thence North 0° 20' 44" West, 105 feet;
- Thence East 89° 46' East, 133 feet to the west line of S.E. 122nd Avenue and the existing city limits of the City of Happy Valley;
- 8. Thence North 0° 20' West, along said city limits and west line, 40.20 feet to the true point of beginning.

Note: All deed instrument numbers are Clackamas County records. All tax map and tax lot numbers are for reference only and are not to be considered part of the legal description.

CITY OF HAPPY VALLEY ANNEXATION NO. ANN-01-09 AREA "C"

Legal Description

A tract of land situated in Section 31, T1S, R3E, W.M. Clackamas County, Oregon and more particularly described as follows:

All of Lot 46 & 47, Block 2, Pleasant Valley Golf Estates, Plat No. 1355.

Note: All deed instrument numbers are Clackamas County records. All tax map and tax lot numbers are for reference only and are not to be considered part of the legal description.

CITY OF HAPPY VALLEY ANNEXATION NO. ANN-01-09 AREA "D"

Legal Description

A tract of land situated in Section 7, T2S, R3E, W.M. Clackamas County, Oregon and more particularly described as follows:

Part of the Northwest one-quarter of Section 7, Township 2 South, Range 3 East, of the Willamette Meridian, in Clackamas County, Oregon, conveyed to Donald W. Seamster, et ux, as Recorders's Fee No. 2007-107661, Clackamas County Records, described as follows;

Beginning at the Northwest corner of the Southwest one-quarter of the Northwest one-quarter of said Section 7, thence North along the west line of said Section 7, 198.0 feet to the southwest corner of said Seamster Tract, said point being the true point of beginning of the herein described tract;

1. Thence continuing North, along said west line of Section 7, 126.0 feet;

2. Thence East, 345.7 feet;

3. Thence South, parallel with said west section line, 126.0 feet to a point on the south line of said Seamster Tract;

4. Thence West, 345.7 feet to the point of beginning.

Note: All deed instrument numbers are Clackamas County records. All tax map and tax lot numbers are for reference only and are not to be considered part of the legal description.

CITY OF HAPPY VALLEY ANNEXATION NO. ANN-01-09 AREA "E"

Legal Description

A tract of land situated in Section 2, T2S, R2E, W.M. Clackamas County, Oregon and more particularly described as follows:

Beginning at the most northerly corner of Tract "C" in the Plat of Piper Meadows, Plat No. 3463, said corner also being on the existing city limits of the City of Happy Valley;

- 1. Thence South 0° 09' 41" West, along said city limits & the east line of said tract, 95.84 feet more or less to the north line of S.E. Sunnyside Rd. # 186(a 100 foot more or less r/w) & the true point of beginning;
- 2. Thence (leaving said city limits), North 89° 29' 31" West, along the north line of said S.E. Sunnyside Rd., 141.94 feet more or less to the west line of Tract "A", of said plat & the east line of lot 22 in said plat;
- 3. Thence South, along said east line, 10 feet more or less to the southeast corner of said lot 22;
- 4. Thence Westerly, along the north line of S. E. Sunnyside Road, 582.76 feet more or less to the southwest corner of the plat of Summerfield, Plat No. 3295 and a 10 foot (more or less),jog to the north;
- 5. Thence North 0° 07' 30" East, along said jog & the west line of the plat of Summerfield 10 feet more or less, to the north line of S. E. Sunnyside Road;
- 6. Thence West, along said north line & a curve to the right, 197 feet more or less to the point of intersection with the east line of S.E 140th Avenue (a 60 foot R/W) and the west line of a 125 foot P.G.E. right-of-way easement;
- 7. Thence South, along the southerly extension of said easement, 130 feet more or less to the northeast corner of the Plat of Irene Marie Estates, Plat No. 3078;
- 8. Thence South 01°18'51" West, along the east line of said plat and the west line of said easement, 610.90 feet to the southeast corner of said plat and the northwest corner of Tract "A" in the Plat of Forest Creek Estates, Plat No. 3114;
- 9. Thence South 89° 58' 45" East, along the north line of said Forest Creek Estates and its easterly extension, 695.83 feet, to the east line of S. E. 142nd Avenue (a 60 foot R/W);
- 10. Thence North 0° 03' 44" East, along said east line, 250.09 feet more or less to the point of intersection with the north line of S. E. Princeton Village Way (a 22.50 foot R/W) and the south line of Tract "A" in Partition Plat No. 2001-53;

Note: All deed instrument numbers are Clackamas County records. All tax map and tax lot numbers are for reference only and are not to be considered part of the legal description.

- 11. Thence North 89° 24' 44" East, along said south line of said Tract "A", and said north line 10 feet more or less to the point of intersection with the southerly extension of the west line of said partition plat;
- 12. Thence North 0° 08' 28" West, along the east line of S.E. 142nd Avenue and the west line of said Partition Plat, 372.04 feet to the beginning of a 15 foot radius curve to the right;
- 13. Thence Northeasterly, along said radius curve, 23.74 feet to the point of tangency with the south line of S.E. Sunnyside Road;
- 14. Thence South 89° 27' 29" East, along said south line and the north line of Parcel 1 of Partition Plat No. 2001-53, 197.65 feet to the northeast corner of said parcel and the point of intersection with the southerly extension of the east line of Tract "C" in the Plat of Piper Meadows, Plat No. 3463;
- 15. Thence North 0° 09' 41" East, along said extension & city limits, 122 feet more or less to the true point of beginning.

Note: All deed instrument numbers are Clackamas County records. All tax map and tax lot numbers are for reference only and are not to be considered part of the legal description.

CITY OF HAPPY VALLEY ANNEXATION NO. ANN-01-09 AREA "F"

Legal Description

A tract of land situated in Section 3, T2S, R2E, W.M. Clackamas County, Oregon and more particularly described as follows:

Beginning at the southeast corner Lot 18, Block 2, in the Plat of Sylvan Meadows, Plat No. 2637;

- 1. Thence North 71° 29'30" West, along the south line of said lot, 102.94 feet to the southwest corner of said lot and the northwest corner of a tract of land (22E3AA00300) as recorded in Deed Instrument No. 2008-041016 (Parcel 1);
- 2. Thence South 18° 01' 38" West, along the west line of said tract and its southerly extension, 271 feet more or less to the south line of S.E. Sunnyside Road and the north line of Lot 16, in the Plat of Tanya Park, Plat No. 2394;
- 3. Thence South 34° 09' East, along the north line of said plat and said road south line, 215 feet more or less to the northeast corner of Lot 1 in said Plat and a 12.77 foot jog to the south in said south line;
- 4. Thence South 13° 24'51" West, along said jog and the east line of said lot, 12.77 feet to the south line of S.E. Sunnyside Road;
- 5. Thence Southeasterly, along said road south line, 225 feet more or less to the point of intersection with the southerly extension of the west line of Lot 1 of the Plat of Kellers Korner;
- 6. Thence North 24° 41' East, along said extension and west line, 301.65 feet more or less, to the northwest corner of said lot;
- Thence North 0° 20' East, 330.0 feet to a point on the existing city limits of the City of Happy Valley; and the south line of a tract of land (22E03AA00201) as recorded in Deed Instrument No. 89-55342 & the northwest corner of a tract of land (22E03AA00500), as recorded in deed instrument no. 2008-014135;
- 8. Thence North 85° 30' West, 40 feet more or less to the southwest corner of said tract and the terminus and point of intersection with the south line of Shady Meadow Court (a 20 foot R/W);
- 9. Thence North 85° 30' West, along said south line & the north line of said tract noted in deed instrument no. 2008-014135 & it's westerly extension, 180 feet more or less to the point of intersection with the east line of an unnamed 40 foot right-of-way and the

Note: All deed instrument numbers are Clackamas County records. All tax map and tax lot numbers are for reference only and are not to be considered part of the legal description.

northwest corner of a tract of land (22E03AA00400), as recorded in Deed Instrument No. 2001-103691;

- 10. Thence South 18° 30' West, along the west line of said last noted tract and the east line of an unnamed 40 foot right-of-way, 152 feet more or less to the point of intersection with the easterly extension of the south line of said Lot 18;
- 11. Thence North 71° 29'30" West, along said extension, 40 feet to the point of beginning.

Note: All deed instrument numbers are Clackamas County records. All tax map and tax lot numbers are for reference only and are not to be considered part of the legal description.

.

CITY OF HAPPY VALLEY ANNEXATION NO. ANN-01-09 AREA "G"

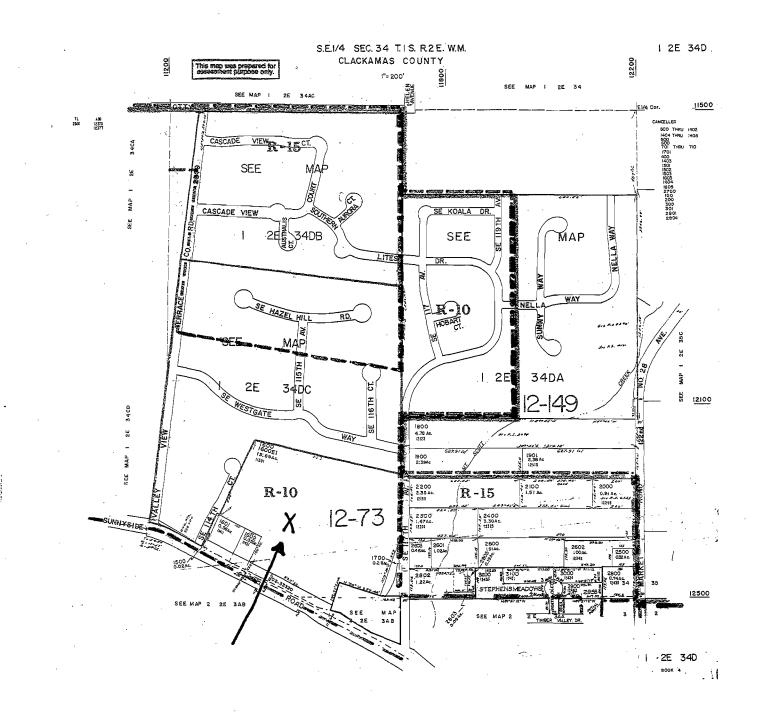
Legal Description

A tract of land situated in Section 31, T1S, R3E, W.M. Clackamas County, Oregon and more particularly described as follows:

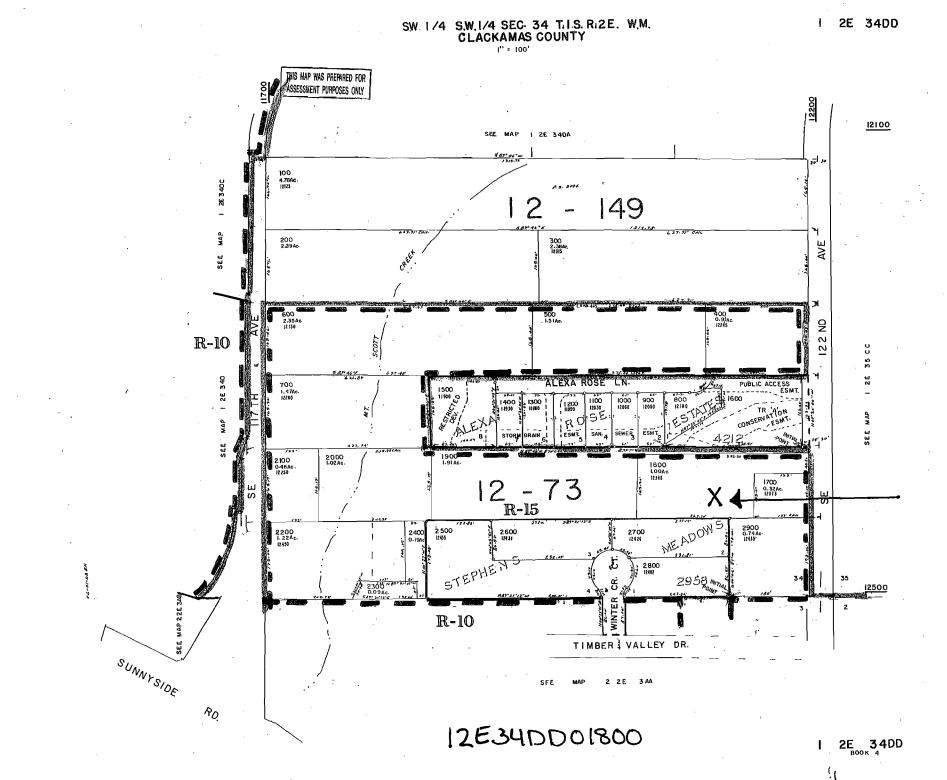
Beginning at the Southwest corner of the southeast quarter of said section, said corner also being on the centerline of S.E. 172nd Ave. (a 60 foot R/W);

- 1. Thence North, along said centerline and the west line of said southeast quarter, 330.0 feet to the point of intersection with the westerly extension of the south line of a tract of land (13E31D01800) as recorded in deed reference no. 099-076155;
- 2. Thence East, along said extension, 30 feet to the southwest corner of said tract and the east line of said S.E. 172nd Ave. and the true point of beginning;
- 3. Thence continuing East, along the south line of said tract, 234 feet to the southeast corner of said tract and the existing city limits of the City of Happy Valley;
- 4. Thence North, along said city limits and the east line of said tract, 280 feet to the northeast corner of said tract;
- 5. Thence West, along said city limits and the most northerly north line of said tract 105.0 feet to a 5 foot jog to the south;
- 6. Thence South, along said city limits and said jog 5 feet;
- 7. Thence West, along said city limits and the most southerly north line of said tract, 129 feet to the northwest corner of said tract and the east line of S.E. 172 Ave. (a 60 foot R/W);
- 8. Thence South, along said city limits, and east line and the west line of said tract, 275 feet to the true point of beginning.

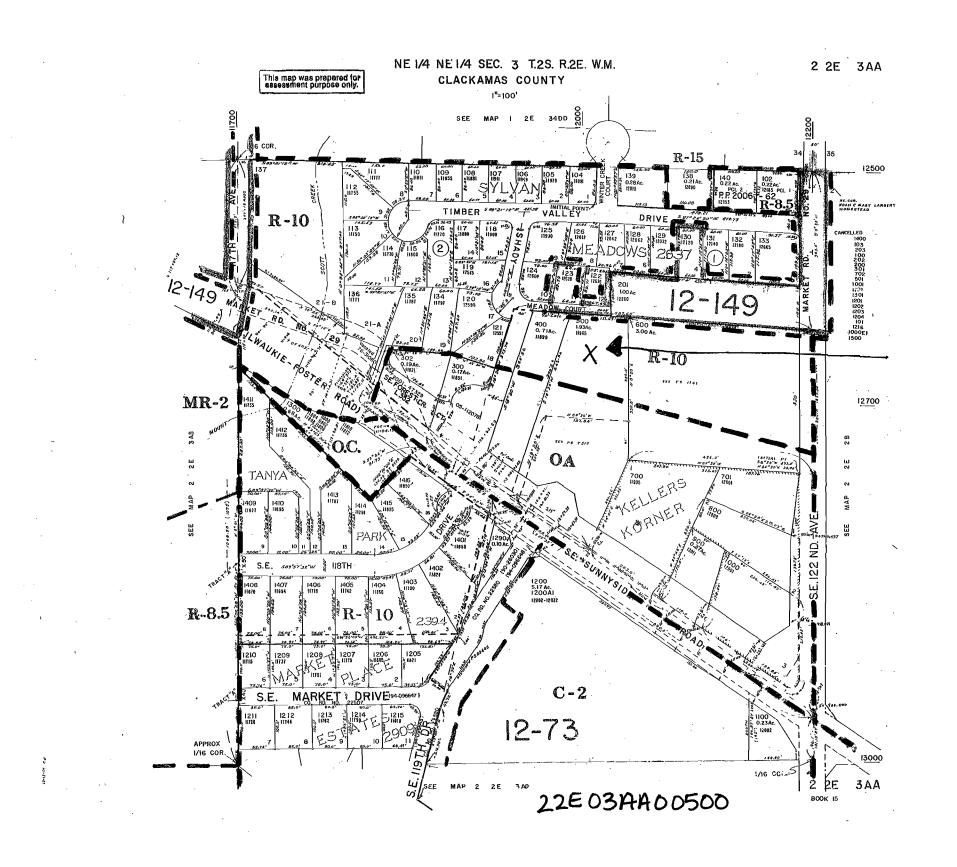
Note: All deed instrument numbers are Clackamas County records. All tax map and tax lot numbers are for reference only and are not to be considered part of the legal description.

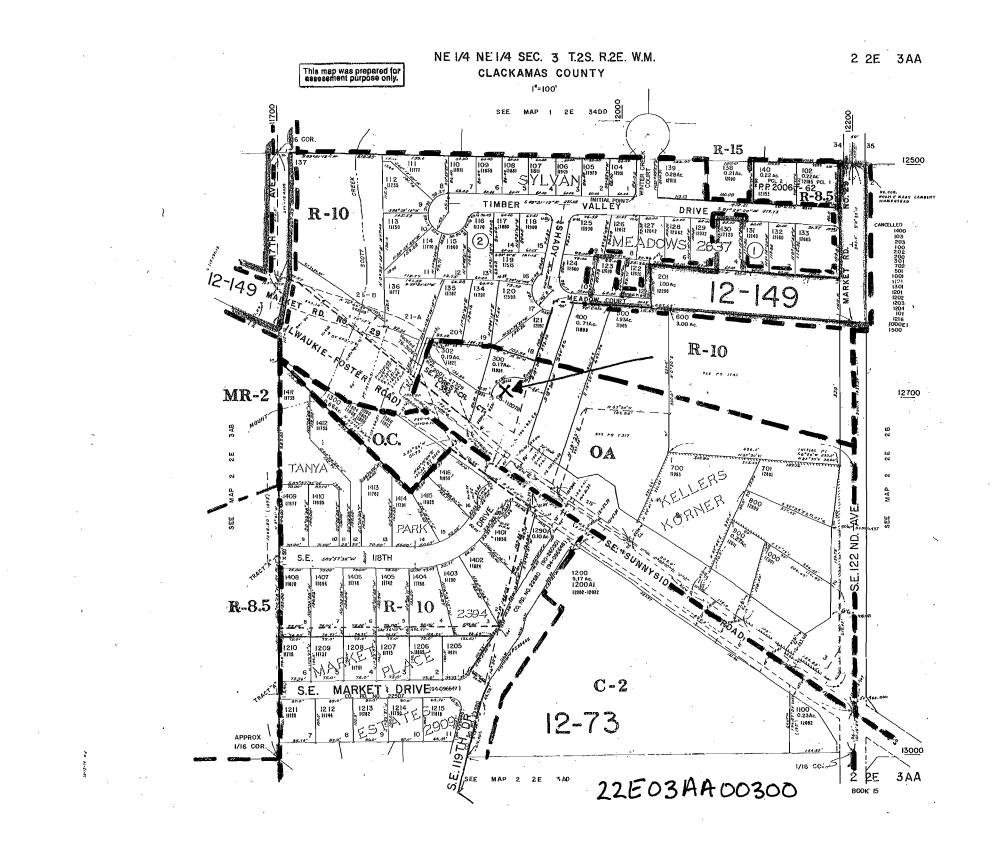


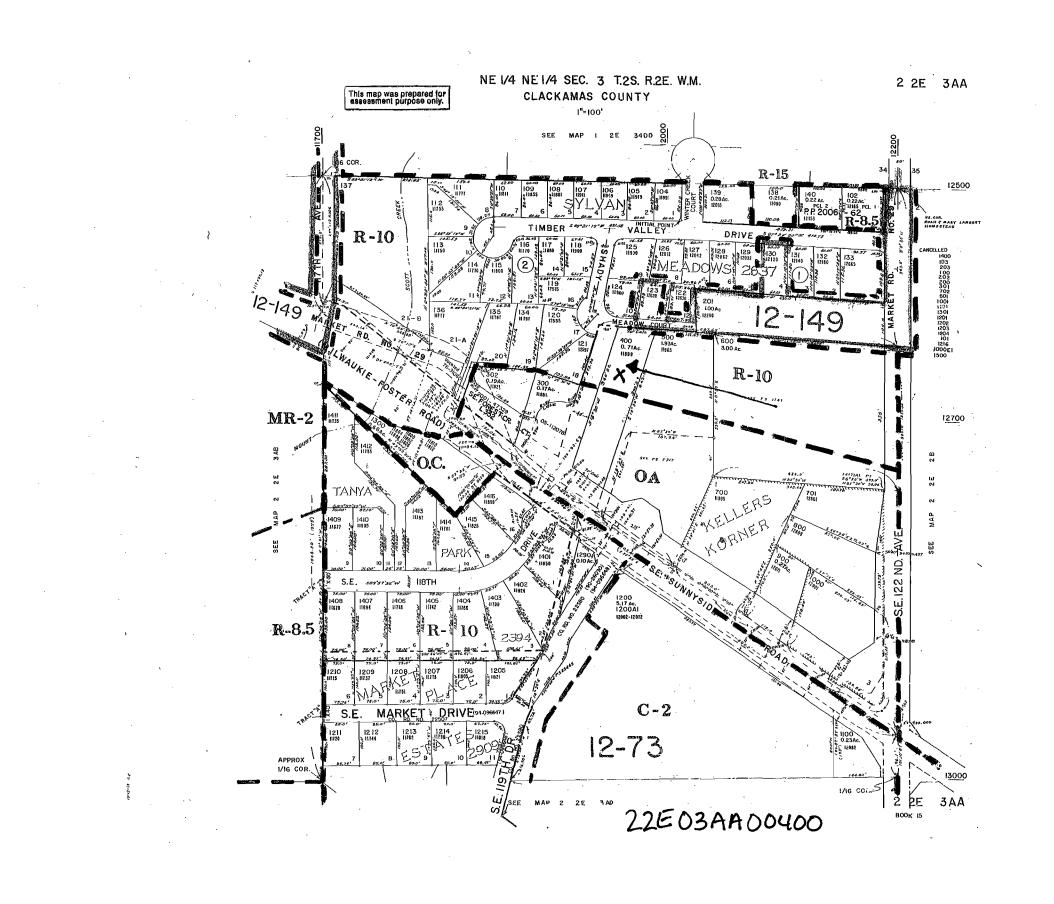
12E34D01600

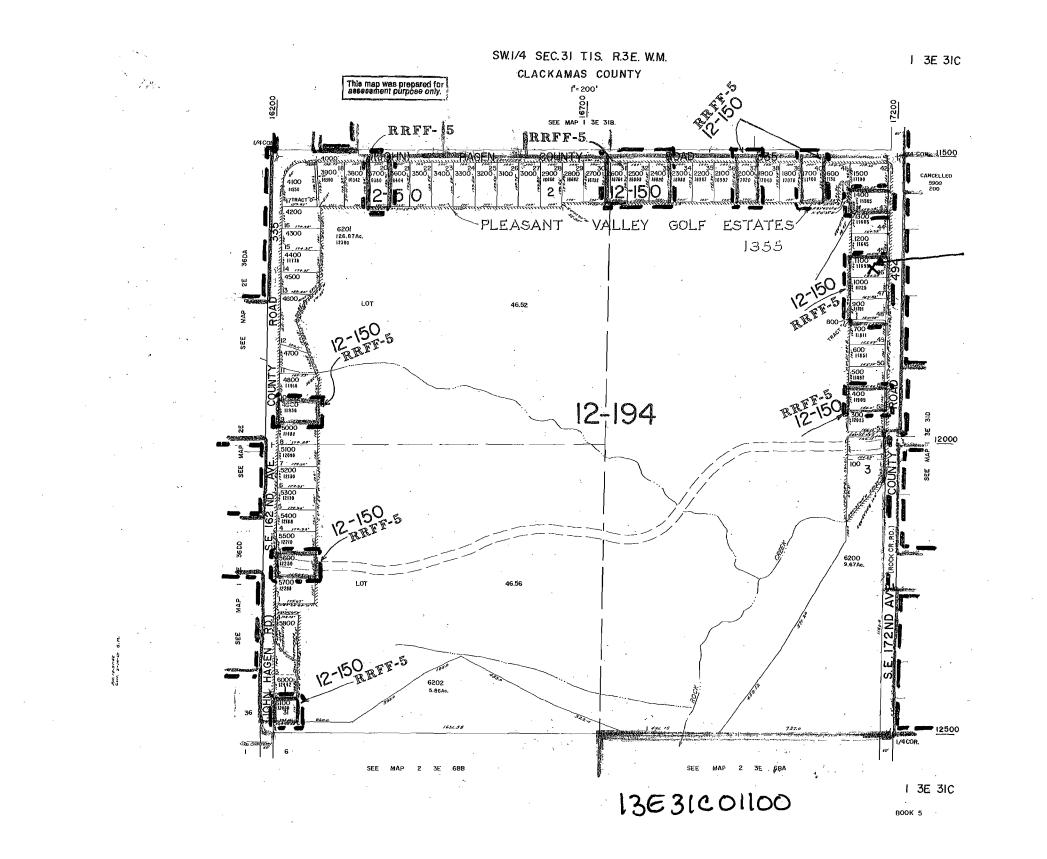


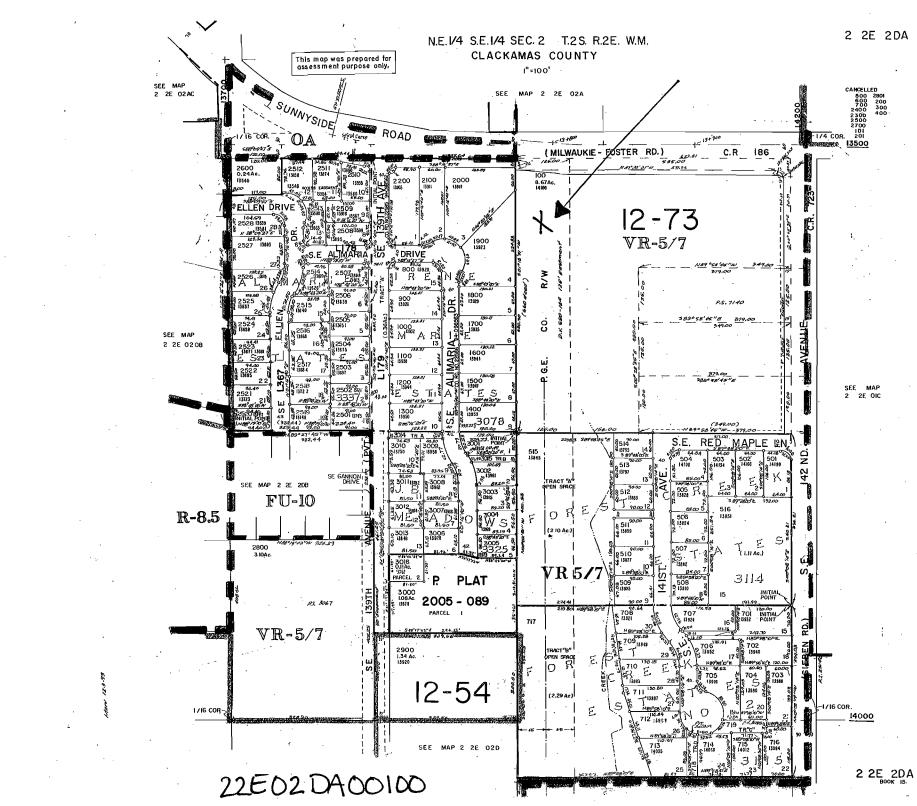
Ι 2Ε_{ΒΟΟΚ} 34DD





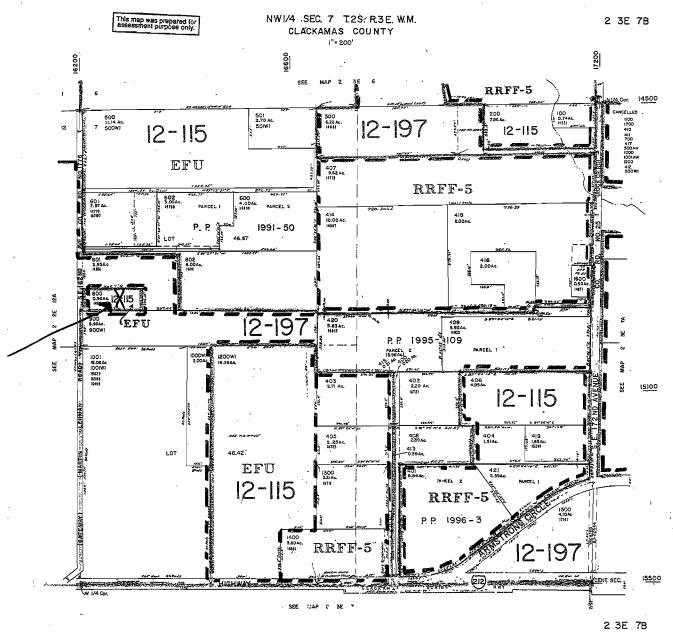






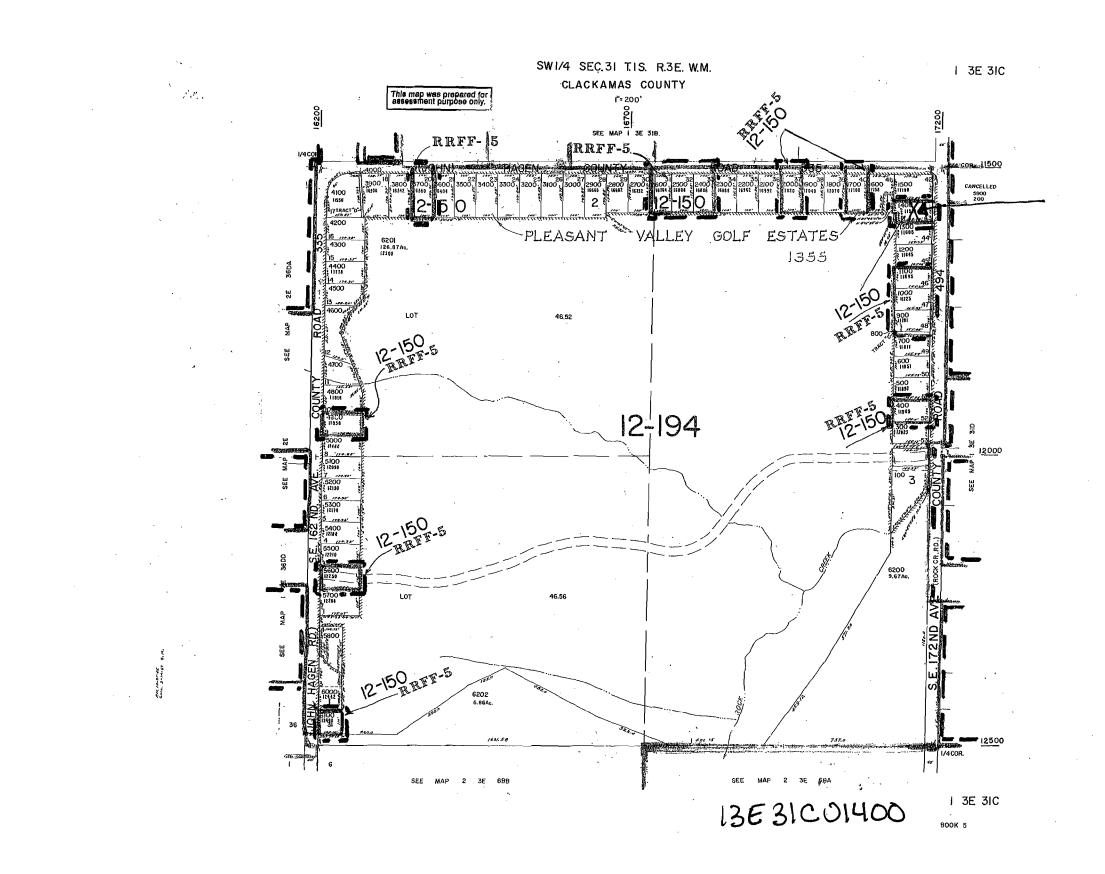
2 2E 2DA

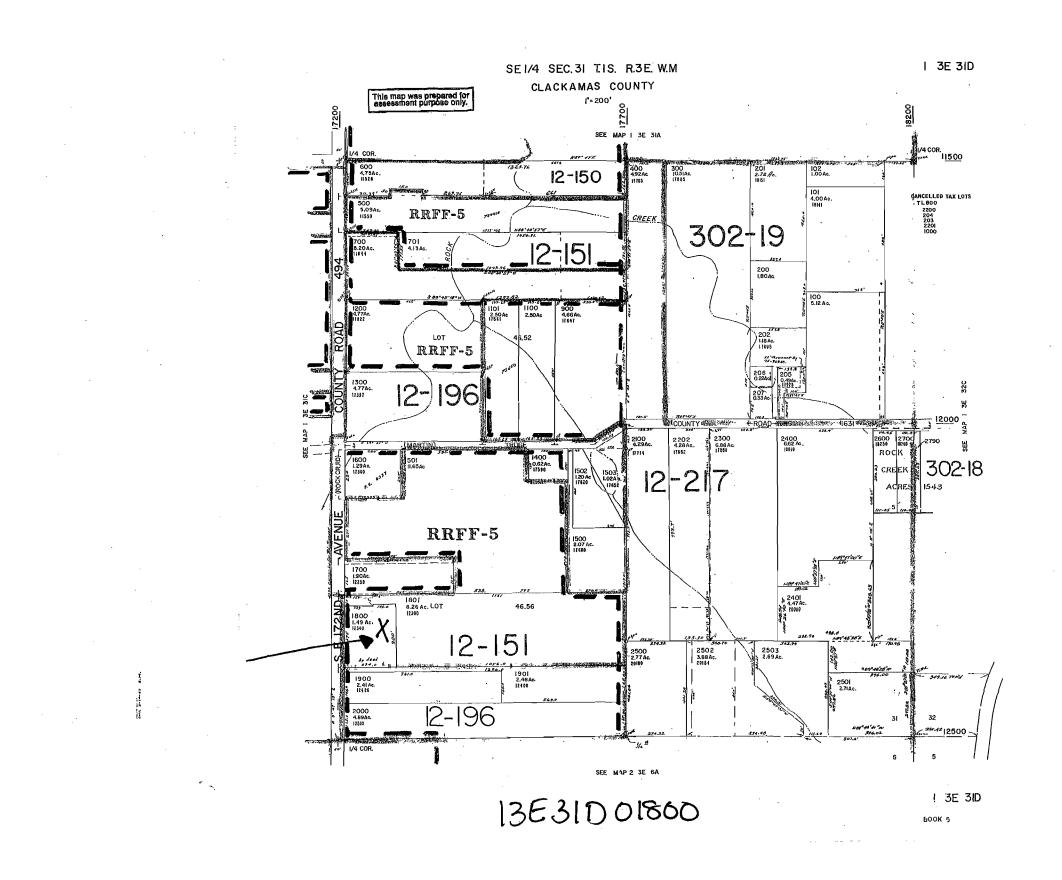
2 2E 2DA

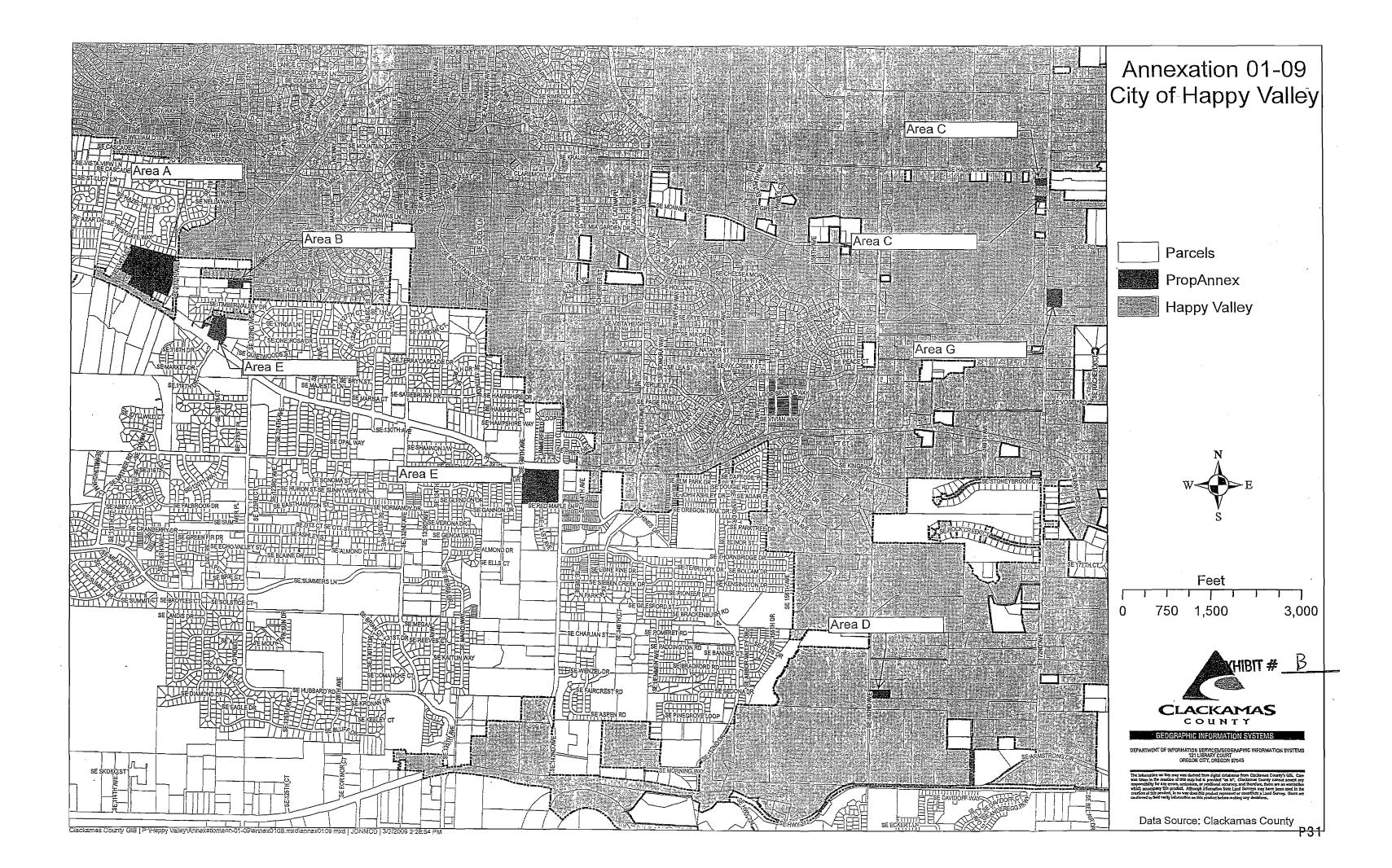


23E07B00800

500K 20







				· · · · · · · · · · · · · · · · · · ·					1			i
r.	<u>A</u>	В	C	D	E	F	G	H	I J	<u> </u>	LM	N
1	ANN-01-09	ANN-01-09										
		TAX MAP/LOT	EXHIBIT #	EHVCP	SITE ADDRESS	CITY	MAILING ADDRESS	STATE			ASSESED VALUE # D	J # PEOPLE
3 V	ALLEY VIEW EVAN. CHURCH	12E34D01600	A		11501 SE SUNNYSIDE	CLACKAMAS	SAME	OR	97086 R10	13.43		0 0
	USAN/KENT ELLIOT	12E34DD01800	В		12345 SE 122ND	CLACKAMAS	SAME	OR	97086 R15	1	157,030.00	1 3
5 D	OUGLAS EMBREE	13E31C01400	С		11585 SE 172ND	CLACKAMAS	SAME	OR	97086 RRFF5			1 5
		22E02DA00100	E		14100 SE SUNNYSIDE	CLACKAMAS	SAME	OR	97015 VR57	8.45		0 0
7 S	HELDON DEVELOPMENT	22E03AA00300	F		11851 SE SUNNYSIDE	CLACKAMAS	23765 SE HWY 212, DAMASCUS	OR	97089 R10/O			0 0
8 S	HELDON DEVELOPMENT	22E03AA00400	F		11899 SE SUNNYSIDE	CLACKAMAS	23765 SE HWY 212, DAMASCUS	OR	97089 R10/O			0 0
9 S	HELDON DEVELOPMENT	22E03AA00500	F		11965 SE SUNNYSIDE	CLACKAMAS	23765 SE HWY 212, DAMASCUS	OR	97089 R10/O			0 0
10 N	IORTH CLACKAMAS SCHOOL	23E07B00800	D	х			4444 SE LAKE RD, MILWAUKIE	OR	97222 EFU	0.96		0 0
11 C	ALVIN WALKER	13E31C01100	C		11695 SE 172ND	CLACKAMAS		OR	97086 RRFF5			1 2
12 A	RLO DEV. COMPANY	13E31D01800	G	x	12340 SE 172ND	CLACKAMAS	0424 SW PENDLETON ST, PDX	OR	97239 RRFF5	1.49	189,779.00	0 0
13												
14						•						
15												
16	· · · · · · · · · · · · · · · · · · ·											
17	· · · · · · · · · · · · · · · · · · ·								ļ. <u></u>		· · ·	
18				4.5								<u>,</u>
19												<u> </u>
20												
21					· · · · · ·							
22												
23										28.94	1,116,860.00	

.

•

-

.

P32

CITY OF HAPPY VALLEY 12915 SE King Road Happy Valley, OR 97086 Phone: 503-760-3325

Bul

PETITION TO ANNEX

To the City Council of the City of Happy Valley, Oregon

I (we), the undersigned owner(s) of the property described below and/or elector(s) residing at the location below described, hereby petition and give consent to, annexation of said property to the City of Happy Valley.

Street Address of Property (Legal Description (Subdivision	01600 / 01600 EI	property:
SIGNATURE(S) OF LEGAL OWNER	$\frac{C.L.}{\text{Owner Initial}} \xrightarrow{C.L.}{\text{Voter Initial}}$	TER(S)
Signature Month Signature Other Authorized Signature	Owner InitialVoter Initial7575Owner InitialVoter Initial	Date 10/21/08 Date
Street Address	Home Phone	Work Phone
Mailing Address	assessor's ma	ption and a copy of the ap of the property itted with this petition.
City, State and Zip Code	·	I
We, the owner(s) of the property described at process can take more than a year. Therefor by ORS 222.173, and further agree that this of 	e, we agree to waive the one-year time lin	
The Population Research Center at Portland S	State University compiles population estim	nates which they report to the State of
Dregon on an annual basis. The State of Ore funds. Please help us with this effort by indica number of people residing in these housing ur	gon then uses these estimates to determi ating below the number of housing units o	ne the City's Fair Share of state
Number of housing unit: MH	Number of people residing in these u	inits: <u>NIX</u>
S:\ECONOMIC AND COMMUNITY DEV.	ELOPMENT\Planning\Plan Forms\Copy	of Petition to annex.doc EXHIBIT #



CITY OF HAPPY VALLEY 16000 SE Misty Drive Happy Valley, OR 97086 Phone: 503-783-3800 Fax: 503-658-5174 Bill

PETITION TO ANNEX

To the City Council of the City of Happy Valley, Oregon

I (we), the undersigned owner(s) of the property described below and/or elector(s) residing at the location below described, hereby petition and give consent to, annexation of said property to the City of Happy Valley.

The consent for annexation is	for the following described p	roperty:			
11695 SE 172	P AVE,				
Street Address of Property (if add					
Legal Description (Subdivision N	ame, Lot number(s))				
13E31C 0	1100				
Tax Map and Tax Lot Number	· · · · · · · · ·				
· · · · · · · · · · · · · · · · · · ·					
SIGNATURE(S) OF LEGAL OWNER(S)	AND/OR REGISTERED VOTE	R(S)			
Calvin Walk	$\underline{C, \omega}_{\underline{L}} = \underline{C, \omega}_{\underline{L}}$ Owner Initial	$\frac{2}{9}$			
Suc the	Sus, SW,	n lala a			
Signature	Owner Initial Voter Initial	 Date			
Other Authorized Signature	Owner Initial Voter Initial	Date			
	203-828-8218	503-702-3889			
II695 JE 172 ¹² AVE Street Address	Home Phone	Work Phone			
SAME	A legal descriptio	n and a copy of the			
Mailing Address		of the property must be			
HAPPY VALLEY, OR. 970 City, State and Zip Code	586 submitted with th	is petition.			
City, State and Zip Code	·	· · · ·			
We, the owner(s) of the property described above a process can take more than a year. Therefore, we by ORS 222.173, and further agree that this contract Indefinitely, or until	agree to waive the one-year time limita				
Signature Date	Signature	Date			
The Population Research Center at Portland State University compiles population estimates which they report to the State of Oregon on an annual basis. The State of Oregon then uses these estimates to determine the City's Fair Share of state funds. Please help us with this effort by indicating below the number of housing units on the above indicated tax lots and the number of people residing in these housing units. THANK YOU!					
Number of housing unit on above lot: I Types of housing units: I Number of people occupying these units: Z	amilyMulti-familyMobile hom 	e or trailer			
han a franciscu a state		·			

Bill



CITY OF HAPPY VALLEY 16000 SE Misty Drive Happy Valley, OR 97086 Phone: 503-783-3800 Fax: 503-658-5174 PETITION TO ANNEX

To the City Council of the City of Happy Valley, Oregon

i (we), the undersigned owner(s) of the property described below and/or elector(s) residing at the location below described, hereby petition and give consent to, annexation of said property to the City of Happy Valley.

12340 SE 172 NP AVENUE - HAPPY VALLEY, OR 97086 Street Address of Property (if address has been assigned) SEE ATTACHED Legal Description (Subdivision Name, Lot number(s))	12340 SE 177	ND ANDWLE - HA	PPY VALLEY OR	9 7086
	Street Address of Prop	perty (if address has bee	n assigned)	
1 3E 310 01900	egal Description (Sub	division Name, Lot num	iber(s))	
	1 3E 31D C	21200		

SIGNATURE(S) OF LEGAL OWNER(S) AND/OR REG		ER(S)
WIND & Arlo Dev,	Ľ.	6	2-13-09
sibilative XV	Owner Initial	Voter Initial	Date
Cianatum	Owner Initial	Voter Initial	Date
HOAN Brove Holks			
Other Abthorized Signature	Owner Initial	Voter Initial	- 2=13-61 Date
NO SULA CONTRACT	503-30-	1-1538	
13340 SE 172型 Street Address	Home	Phone	Work Phone
14674 SE Sunnyside Mailing Address Happy Kalling City, State and Zip Code	ass		on and a copy of the of the property must be his petition.
We, the owner(s) of the property described abov process can take more than a year. Therefore, w by OFS 222, 173, and further agree that this con- the further, or until Arto DW, Sena we have been been accounted at the senation of the senat	we agree to waive the	e one-year time limit	
The Population Research Center at Portland Sta Oregon on an annual basis. The State of Oregon funds. Please help us with this effort by indicatin number of people residing in these housing units	n then uses these es g below the number	timates to determine	the City's Fair Share of state
Number of housing unit on above lot: Types of housing units: Number of people occupying these units:	e familyMulti-fa	amily Mobile hor	ne or trailer

C:\DOCUME~1\Josh\LOCALS~1\Temp\Petition to annex.doc

ALZ A ALL AL ALL	CITY OF HAPPY VALLEY	
	12915 SE King Road	
	Happy Valley, OR 97086 Phone: 503-760-3325	
	PETITION TO ANNEX	•.
To the City Council of the City of Happy Valley, Oregon	JAN 2 6 202	9
	STY CITY	
	of the property described below and/or elector(s) scribed, hereby petition and give consent to, annexation ppy Valley.	
The consent for annexation	on is for the following described property:	
14100 SE SUNNYS	de Rol Clackamas OR 97015	
Street Address of Property	(if address has been assigned) Change DE Quarter FB	
Legal Description (Subdivis		
22 202 DA00 100	DA Tax LOT OUTOO	
Tax Map and Tax Lot Num	Der	
AA		
SIGNATURES) OF LEGAL OWNE	ER(S) AND/OR REGISTERED VOTER(S)	
MINI	AW1/5/69	
Signature	Owner Initial Voter Initial Date	
B_AA	Owner Initial Voter Initial Date	
Signature	Owner Initial Voter Initial Dáte	
Other Authorized Signature	Owner Initial Voter Initial Date	
	Home Phone Work Phone	
Street Address		
Mailing Address	A legal description and a copy of the assessor's map of the property must be	
	submitted with this petition.	
City, State and Zip Code		
We, the swher(s) of the property described a	bove and/or elector(s) residing on said property understand the annexation	
process/car fake more than a year. Therefore by ØRS 2001133, and Further agree that this	re, we agree to waive the one-year time limitation on this consent established contract shall be effective	
	5-1/5/09	
//////////////////////////////////////		
The Population Research Center at Portland	State University compiles population estimates which they report to the State of egon then uses these estimates to determine the City's Fair Share of state sating below the number of housing units on the above indicated tax lots and the	

.



CITY OF HAPPY VALLEY 12915 SE King Road Happy Valley, OR 97086 Phone: 503-760-3325

PETITION TO ANNEX

To the City Council of the City of Happy Valley, Oregon

I (we), the undersigned owner(s) of the property described below and/or electo (s) residing at the location below described, hereby petition and give consent to, a nexation of said property to the City of Happy Valley.

The consent for annexation is for the following described property:	
11965 SE SUNNYSIDE Rd	
Street Address of Property (if address has been assigned) ZZE 03AA 00500	
Legal Description (Subdivision Name, Lot number(s))	
500	
Tax Map and Tax Lot Number	

SIGNATURE(S) OF LEGAL OWNER(S) AND/OR REGISTERED VOTER(S)

<u>Carry m Shelden</u> Signature	- <i>OMJ</i> Owner Initial	Ung Voter Initial	<u>1-26-09</u> Date			
Signature	Owner Initial	Voter Initial	Date			
Other Authorized Signature	Owner Initial	Voter Initial	Date			
	503 65	83777	503 80587411			
Street Address	Home	Phone	Work Phone			
$\frac{23765}{\text{Mailing Address}} \xrightarrow{\text{Mailing Address}} \text{A legal description and a copy of the assessor's map of the property must be submitted with this petition.}$						
We, the owner(s) of the property described above and/or elector(s) residing on said property understand the annexation process can take more than a year. Therefore, we agree to waive the one-year time limitation on this consent established by ORS 222,173, and further agree that this contract shall be effective Indefinitely, or until						
Signature Date	Signature		Date			
The Population Research Center at Portland State University compiles population estimates which they repot to the State of Oregon on an annual basis. The State of Oregon then uses these estimates to determine the City's Fair Share of state funds. Please help us with this effort by indicating below the number of housing units on the above indicated tax lots and the number of people residing in these housing units. THANK YOU! Number of housing unit on above lot: / Image: State of Display the section of the state of the state of Display these units: Image: State of Display these units of the state of the sta						

Certification, Information\Petition to annex.doc

Bul



CITY OF HAPPY VALLEY 12915 SE King Road Happy Valley, OR 97086 Phone: 503-760-3325 **PETITION TO ANNEX** .

pill

To the City Council of the City of Happy Valley, Oregon

I (we), the undersigned owner(s) of the property described below and/or electo (s) residing at the location below described, hereby petition and give consent to, a nexation of said property to the City of Happy Valley.

The consent for annexation is for the following described property:	
11851 SE SUNNYSILE PO	
Street Address of Property (if address has been assigned) ZZE03 AA 00300	
Legal Description (Subdivision Name, Lot number(s))	
300	
Tax Map and Tax Lot Number	

SIGNATURE(S) OF LEGAL OWNER(S) AND/OR REGISTERED VOTER(S)

aug Sellen	ONS	Chs	1-26-09			
Signature	Owner Initial	Voter Initial	Date			
Signature	Owner Initial	Voter Initial	Date			
Other Authorized Signature	Owner Initial	Voter Initial	Date			
23765 SE HWY ZIZ	523 82	58741	5236583777			
Street Address	Home	Phone	Work Phone			
Dam 45 cos Or 97089 Mailing Address A legal description and a copy of the assessor's map of the property must be submitted with this petition. City, State and Zip Code City Code						
We, the owner(s) of the property described above and/or elector(s) residing on said property understand the annexation process can take more than a year. Therefore, we agree to waive the one-year time limitation on this consent established by ORS 222,173, and further agree that this contract shall be effective Lindefinitely, or until						
The Population Research Center at Portland State University compiles population estimates which they repot to the State of Oregon on an annual basis. The State of Oregon then uses these estimates to determine the City's Fair Share of state funds. Please help us with this effort by indicating below the number of housing units on the above indicated tax lots and the number of people residing in these housing units. THANK YOU! Number of housing unit on above lot:						

Certification, Information/Petition to annex.doc



CITY OF HAPPY VALLEY

12915 SE King Road Happy Valley, OR 97086 Phone: 503-760-3325

PETITION TO ANNEX

To the City Council of the City of Happy Valley, Oregon

I (we), the undersigned owner(s) of the property described below and/or electo (s) residing at the location below described, hereby petition and give consent to, a nexation of said property to the City of Happy Valley.

The consent for annexation is for the following described property:	
11899 SE Sonnyside Rd	
Street Address of Property (if address has been assigned) 22EO3AA 00400	
Legal Description (Subdivision Name, Lot number(s))	
400	
Tax Map and Tax Lot Number	

SIGNATURE(S)	OF LEGAL	OWNER(S)	AND/OR REGISTERED	VOTER(S)

Signature	Owner Initial	M Voter Initial	<u> </u>	-09				
Signature	Owner Initial	Voter Initial	Date					
Other Authorized Signature	Owner Initial	Voter Initial	Date	<u> </u>				
23765 SE Hwy 212 Street Address	Home Phone		Work Phone					
DAMASCUS or 97089 A legal description and a copy of the assessor's map of the property must be submitted with this petition. City, State and Zip Code City Code								
We, the owner(s) of the property described above and/or elector(s) residing on said property understand the annexation process can take more than a year. Therefore, we agree to waive the one-year time limitation on this consent established by ORS 222.173, and further agree that this contract shall be effective Undefinitely, or until								
		· · · · · · · · · · · · · · · · · · ·						
The Population Research Center at Portland State University compiles population estimates which they repot to the State of Oregon on an annual basis. The State of Oregon then uses these estimates to determine the City's Fair Share of state funds. Please help us with this effort by indicating below the number of housing units on the above indicated tax lots and the number of people residing in these housing units. THANK YOU! Number of housing unit on above lot: Oscillation Discrete State Discrete State Discrete State Discrete State Discrete State Discrete State Discrete State Discrete State Discrete State Discrete State Discret								

Certification, Information\Petition to annex.doc

Bul



CITY OF HAPPY VALLEY 12915 SE King Road Happy Valley, OR 97086 Phone: 503-760-3325 PETITION TO ANNEX

Bill

To the City Council of the City of Happy Valley, Oregon

I (we), the undersigned owner(s) of the property described below and/or elector(s) residing at the location below described, hereby petition and give consent to, annexation of said property to the City of Happy Valley.

The consent for annexatio	on is for the following described	property:	
12345 S.E. 1	122 not		
Street Address of Property (<u>TISRZE</u> SE Legal Description (Subdivisi	(if address has been assigned) CTIDN 34D	RECEIVE	ed Bl
2602	AUG 2 8	2008	
Tax Map and Tax Lot Numb	ber	CITY OF MAPY	Y Water
SIGNATURE(S) OF LEGAL OWNE	R(S) AND/OR REGISTERED VO	TER(S)	
	16 16	•	
Signature	. Owner Initial Voter Initial	Date	•
Signature	Owner Initial	<u> </u>	· .
Other Authorized Signature	Owner Initial Voter Initial	<u>S-18-09</u> Date	<u> </u>
2345 SE 122 nd	503-260-570 /	• • •	<u> . </u>
Street Address Valley, Ore	Home Phone	Work Phone	;
Mailing Address		tion and a copy of the of the property mu this petition.	
SAME City, State and Zip Code		· · · · · · · · · · · · · · · · · · ·	
We, the owner(s) of the property described all process can take more than a year. Therefor by ORS 222.173, and further agree that this of Indefinitely, or until	re, we agree to waive the one-year time lir	bperty understand the annexa nitation on this consent estat B- iS-9 G Date	ation Dished
The Population Research Center at Portland 3 Oregon on an annual basis. The State of Ore funds. Please help us with this effort by indic number of people residing in these housing un Number of housing unit on above lot: $/$ Types of housing units: $/$ S Number of people occupying these units:	gon then uses these estimates to determinating below the number of housing units on nits. THANK YOU!	ne the City's Fair Share of st n the above indicated tax lots	ate
S: ECONOMIC AND COMMUNITY DEV. Certification, Information Petition to annex.		Annexation Templates,	



CITY OF HAPPY VALLEY 12915 SE King Road Happy Valley, OR 97086 Phone: 503-760-3325 PETITION TO ANNEX Bul

To the City Council of the City of Happy Valley, Oregon

I (we), the undersigned owner(s) of the property described below and/or elector(s) residing at the location below described, hereby petition and give consent to, annexation of said property to the City of Happy Valley.

The consent for annexation is for the following described property: $\frac{11585 \text{ SE } 172^{\text{m}} \text{ Ave. Hepp-Valley. 0R 97086}}{\text{Street Address of Property (if address has been assigned)}}$ Legal Description (Subdivision Name, Lot number(s)) $\frac{13E31C 01400}{\text{Tax Map and Tax Lot Number}}$						
Signature Owner Initial Voter Initial Date Signature Owner Initial Voter Initial Date						
Other Authorized Signature Owner Initial Voter Initial Date 503 - 65% - 6651 503 - 759 - 9677-						
Street Address Home Phone Work Phone						
$\frac{11585 \ SE \ 172 \ Ave}{Mailing \ Address}$ A legal description and a copy of the assessor's map of the property must be submitted with this petition. Cityl State and Zlp Code						
We, the owner(s) of the property described above and/or elector(s) residing on said property understand the annexation process can take more than a year. Therefore, we agree to waive the one-year time limitation on this consent established by OR\$ 222/173, and unther agree that this contract shall be effective tradefinitely, at unther agree that this contract shall be effective Indefinitely, at unther agree B - 13 - 08 Signature Date						
The Population Research Center at Portland State University compiles population estimates which they report to the State of Oregon on an annual basis. The State of Oregon then uses these estimates to determine the City's Fair Share of state funds. Please help us with this effort by indicating below the number of housing units on the above indicated tax lots and the number of people residing in these housing units. THANK YOU!						
Number of housing units:						
Files\Content.IE5\6YJZRN2Q\Petition%20to%20annex[1].doc P4						

CITY OF HAPPY VALLEY 12915 SE King Road Happy Valley, OR 97086 Phone: 503-760-3325 bil

PETITION TO ANNEX

To the City Council of the City of Happy Valley, Oregon

I (we), the undersigned owner(s) of the property described below and/or elector(s) residing at the location below described, hereby petition and give consent to, annexation of said property to the City of Happy Valley.

The consent for annexation	is for the f	ollow	ing described	property:		
<u>14900 SE 162^{MD} AVE CLACKAMAS OR 97015</u> Street Address of Property (if address has been assigned)						
Street Address of Property (if address has been assigned)						
SEE ATTACHED (Legal Description (Subdivision	n Name, Loi	num	per(s))	· · · · · · · · · · · · · · · · · · ·		
<u>TAX LOT BOO SECT.</u> Tax Map and Tax Lot Numbe	7B Tom	SinP	25 RANG	E JE		
Tax Map and Tax Lot Numbe	r					
SIGNATURE(S) OF LEGAL OWNER		R REG	ISTERED VOT	ER(S)		
Roy Stores			ÎN I			
Şignature	Wher Initial		oter Initial	Date		
	* * *			·		
Signature	Owner Initial		Voter Initial	Date		
				<u></u>		
Other Authorized Signature	Owner Ir	itial	Voter Initial	Date		
N- V- Account			.	503-353-6072		
Not YET AssigNED Street Address	Home F		Phone	Work Phone		
HHHH SE LAKE RO			aal descrip	tion and a copy of t	ha	
4444 SE LAKE RD Mailing Address	··		· ·	o of the property	ine.	
MizwAuKie OR 97832	must be submitted with this petition.					
City, State and Zip Code				•]	
	<u> </u>			······································		
Ne, the owner(s) of the property described abor process can take more than a year. Therefore,	we agree to w	aive the	one-year time limit			
by ORS 222.173, and further agree that this cor Indofinitely, or until	ntract shall be e	effective	•			
Am Slewa 7-2-08				· .		
Signature Date	Signature		,	Date	•	
The Desideling Descende Official of Destruction						
The Population Research Center at Portland Sta Dregon on an annual basis. The State of Orego	on then uses th	ese est	imates to determine	the City's Fair Share of state		
unds. Please help us with this effort by indicatir umber of people residing in these housing units	ng below the ni s. THANK YOU	umber d Ul	or nousing units on t	ne above indicated tax lots and	ιne	
humber of bousing unit: N/A	Number of n	eonie n	esiding in these uni	te NA		

S:\ECONOMIC AND COMMUNITY DEVELOPMENT\Planning\Plan Forms\Copy of Petition to annex.doc

HAPPY VALLEY, OREGON Resolution No. 5-13

A RESOLUTION OF THE CITY OF HAPPY VALLEY, OREGON ESTABLISHING AN EXPEDITED DECISION PROCESS FOR ANNEXATIONS PURSUANT TO METRO CODE CHAPTER 3.09.045.

WHEREAS, Metro Code Chapter 3.09.045 authorizes cities to establish an expedited decision process for annexations that are supported by the written consent of at least 100 percent of the property owners and 50 percent of the electors of the proposed annexation territory; and

WHEREAS, it is the current policy of the City of Happy Valley to only annex residential properties of consenting land owners; and

WHEREAS, the City wishes to have the option to annex territories pursuant to Metro Code Chapter 3.09.045; and

WHEREAS, there are no impediments to taking advantage of the expedited decision process in the City of Happy Valley Municipal Code.

NOW THEREFORE, BE IT RESOLVED BY THE CITY COUNCIL FOR THE CITY OF HAPPY VALLEY:

Section 1. The City shall, when it deems appropriate, conduct annexations pursuant to the expedited decision process outlined in Metro Code Chapter 3.09.045.

Section 2. The City reserves the right not to utilize the expedited decision process of Metro Code Chapter 3.09.045.

- // · //
- // //
- // //
- || ||
- // //

CITY OF HAPPY VALLEY RESOLUTION NO. 05-13

Exhibit #

Section 4. This Resolution shall take effect immediately upon its adoption by the City Council and approval by the Mayor.

PASSED by City Council on this 7th day of June, 2005.

Approved by the Mayor on this 7th day of June, 2005.

Eugene Grant

Mayor

Attest Marylee Walden

City Recorder

CITY OF HAPPY VALLEY RESOLUTION NO. 05-13

Exhibit #_P

2

Affidavit of Mailing

State of Oregon)1

)ss: City of Happy Valley

County of Clackamas)l

I, Cheryl Whitehead, Planning Assistant for the City of Happy Valley, hereby provide the following affidavit:

I certify that the ten properties listed on annexation file ANN-01-09 received the Measure 56 and accompanying documentation, a copy of which is attached in the file, on Thursday, March 12, 2009, contained in a sealed envelope, with postage paid. The mailing was deposited at the drop box located at 16000 SE Misty Drive, Happy Valley, Oregon, 97086.

Chenje Whote heard

Cheryl Whitehead, Planning Assistant

State of OREGON County of Clackamas

This instrument was acknowledged before me on March 12, 2009

Mucicle by

OFFICIAL SEAL **REBECCA L MICCICHE** NOTARY PUBLIC-OREGON COMMISSION NO. 425990 MY COMMISSION EXPIRES MAY 14, 2012

Notary Public-State of Oregon

EXHIBIT # E

NOTICE OF PUBLIC HEARING

CITY OF HAPPY VALLEY

CITY COUNCIL

THIS IS TO NOTIFY YOU THAT THE CITY OF HAPPY VALLEY PROPOSES A PLAN AND/OR LAND USE REGULATION THAT MAY AFFECT THE PERMISSIBLE USES OF YOUR PROPERY AND OTHER PROPERTIES.

This notice is provided in order to comply with Ballot Measure 56 - approved by Oregon voters on November 3, 1998. Ballot Measure 56 requires the City to print the following sentence: "The City has determined that adoption of this ordinance may affect the permissible uses of your property, and other properties in the affected zone, and may change the value of your property."

Notice is hereby given that the

HAPPY VALLEY CITY COUNCIL will hold a PUBLIC HEARING on TUESDAY, APRIL 21, 2009 at 7:00 p.m.

The hearings will be held at the Happy Valley City Hall 16000 SE Misty Drive, Happy Valley, OR, 97086

The purpose of these hearings is to consider public testimony on:

ANNEXATION OF TERRITORRY CURRENTLY IN UNINCORPORATED CLACKAMAS COUNTY AND AMENDMENTS TO THE CITY'S COMPREHENSIVE PLAN MAP/ZONING MAP On April 21, 2009, the City of Happy Valley will hold a public hearing regarding proposed annexation of territory into the City and amendments to the City's Comprehensive Plan Map/Zoning Map (File No. ANN-01-09/CPA-03-09). The City will be applying the use of a zoning matrix, which will effectively rezone properties proposed for annexation from the existing Clackamas County zoning designation to an equivalent city zoning designation. The following language is required of Measure 56 notices: The City of Happy Valley has determined that adoption of this plan may affect the permissible uses of your property, and other properties in the affected area, and may change the value of your property. These land use files are available for inspection at the City of Happy Valley City Hall located at 16000 SE Misty Drive, Happy Valley, OR 97086. All written comments must be received by Wednesday, April 1, 2009 at the above address. For additional information concerning the file, please contact Justin Popilek, Assistant Planner at 503-783-3839, or write to justinp@ci.happy-valley.or.us. The City Council is the final local review authority and will consider the Annexation, Comprehensive Plan Map/Zoning Map amendment, and an Ordinance at the public hearing. Applicable criteria for this review are generally set forth in:

- Happy Valley Comprehensive Plan Policies;
- Happy Valley Development Code

P46

- Metro Urban Growth Management Functional Plan; and,
- Oregon Statewide Planning Goals and Statutes.

Assistive Listening Devices (ALD) are available for persons with impaired hearing and can be scheduled for this meeting if requested at least 72 hours prior to the meeting. To obtain such services, please contact Marylee Walden, City Recorder, at 503.783.3800

CITY OF HAPPY VALLEY 16000 SE MISTY DRIVE HAPPY VALLEY, OREGON 97086 PH. 503.783.3800 FAX 503.658.5174

NOTICE

NOTICE IS HEREBY GIVEN that the Happy Valley City Council will hold a public hearing and will consider annexation of territories pursuant to the Expedited Decision process of Metro Code Chapter 3.09.045 and the concurrent legislative conversion of Clackamas County Comprehensive Plan Designation and Zoning to applicable City of Happy Valley Comprehensive Plan Designation and Zoning District to the affected properties pursuant to Section 16.40.080 of the City's Municipal Code in the City Hall Council Chambers, 16000 SE Misty Drive, Happy Valley, Oregon on Tuesday, April 21, 2009, at 7:00 p.m.

DOCKET NUMBER ANN-01-09/CPA-03-09

Affected properties total approximately 28.94 acres of real property and include the following properties as listed by Clackamas County Assessor Map Number:

23E07B 00800	22E03AA00500
12E34D 01600	22E03AA00300
13E31C 01400	22E03AA00400
12E34DD01800	13E31C 01100
22E02DA00100	13E31D 01800

The City Council intends to decide on the Annexations and Comprehensive Plan Map Amendments/Zoning Map Amendments at the public hearing. The Council may approve or deny an application for annexation and the associated legislative comprehensive plan map/zone map amendments in accordance with the applicable criteria of the City of Happy Valley Comprehensive Plan, and Articles 16.40.020, 16.40.030, 16.40.040, 16.40.041, 16.40.060, 16.40.080, 16.12.070, of the City of Happy Valley Municipal Code, METRO code 3.09, and ORS 222.111, 222.125 and 222.170.

The decision will be made in accordance with the said criteria, and may be appealed to the Land Use Board of Appeals.

The decision-making criteria, application, and records concerning this matter are available at the City of Happy Valley City Hall at the above address during working hours (8:00 a.m. to 4:30 p.m. weekdays), please call for an appointment. For additional information, contact, Michael D. Walter, Planning Director, or Justin Popilek, Assistant Planner at the above address and phone number.

The meeting site is accessible to handicapped individuals. Assistance with communications (visual, hearing) must be requested 24 hours in advance by contacting Marylee Walden, City Recorder at the above phone number.

tin Popilek, Assistant Planner

Exhebit A.



Portland, OR 97209-4128

PHONE: 503.727.2000

www.perkinscole.com

FAX: 503.727.2222

1120 N.W. Couch Street. Tenth Floor

EXHIBIT# F

Michael C. Robinson PHONE: (503) 727-2264 FAX: (503) 346-2264 EMAIL: MRobinson@perkinscoie.com

March 24, 2009

VIA EMAIL

Mr. Jason A. Tuck Economic and Community Development Director City of Happy Valley 16000 SE Misty Drive Happy Valley, OR 97086

Re: City of Happy Valley File No. ANN-01-09/CPA-03-09

Dear Mr. Tuck:

This office represents Providence Health System - Oregon. Providence has received the enclosed notice regarding annexation of a property adjacent to SE 162nd Avenue (23E07B 00800). On behalf of Providence, I am writing to request that the staff recommend the annexation be subject to a waiver of remonstrance to formation of a local improvement district ("LID"), reimbursement district or other device that will fund the improvement of SE 162nd Avenue.

As you know, interested property owners have been meeting with the City over a period of several months to discuss how best to proceed with the extension of SE 162nd Avenue to the north so that it connects with SE Sunnyside. This benefits not only those property owners because it provides needed road capacity so that the City's vision for development of this employment area can be achieved but it also benefits the community by more effectively linking this part of Happy Valley to the heart of Happy Valley. As properties are annexed, Providence believes that it is important that those properties be conditioned to share the burden and benefit of achieving this necessary transportation improvement.

38638-0003/LEGAL15625796.1

ANCHORAGE · BEIJING · BELLEVUE · BOISE · CHICAGO · DENVER · LOS ANGELES · MENLO PARK OLYMPIA · PHOENIX · PORTLAND · SAN FRANCISCO · SEATTLE · SHANGHAI · WASHINGTON, D.C.

Perkins Cole LLP and Affiliates

Mr. Jason Tuck March 24, 2009 Page 2

Please place this letter before the Happy Valley City Council for the public hearing on April 21, 2009 and provide me with written notice of the decision.

Very truly yours,

Muliul C Pali

Michael C. Robinson

MCR:cfr

Enclosures

cc: Mr. Gene Grant (w/encls.) (via email) Mr. Paul Elsner (w/encls.) (via email)

38638-0003/LEGAL15625796.1

ORDINANCE NO. 387 CITY OF HAPPY VALLEY

AN ORDINANCE ANNEXING TERRITORY INTO THE CITY OF HAPPY VALLEY, OREGON AND THE NORTH CLACKAMAS PARKS AND RECREATION DISTRICT, WITHDRAWING SAID TERRITORY FROM THE CLACKAMAS COUNTY ENHANCED LAW ENFORCEMENT DISTRICT, DECLARING AN EMERGENCY AND AMENDING OFFICIAL MAP EXHIBIT 11 OF THE CITY OF HAPPY VALLEY LAND DEVELOPMENT ORDINANCE NO. 97.

WHEREAS, pursuant to ORS 222.125 the City of Happy Valley received petitions signed by 100 percent of the owners of 100 percent of the properties with 100 percent of the assessed value of territory requesting annexation (ANN-01-09/CPA-03-09); and

WHEREAS, the proposed annexation territory consists of 10 tax lots totaling 28.94 acres of land adjacent to existing City boundaries; and

WHEREAS, the specific tax lots to be annexed include:

12E34D01600, 12E34DD01800, 13E31C01400, 22E02DA00100, 22E03AA00300, 22E03AA00400, 22E03AA00500, 23E07B00800, 13E31C01100, 13E31D01800; and

WHEREAS, the City provided notice that the City Council would consider the annexation petitions, consistent with the applicable notice requirements of (1) applicable provisions of Metro Code Chapter 3.09, (2) Section 2(d) of the Urban Growth Management Agreement dated June 19, 2001, and (3) applicable state law requirements; and

WHEREAS, the City has adopted an expedited decision process for annexations consistent with Metro Code Chapter 3.09.045; and

WHEREAS, pursuant to Section 16.40.080 of the Happy Valley Municipal Code, eight of the 10 Tax Lots proposed for annexation will be legislatively rezoned from Clackamas County to "equivalent" Happy Valley zoning designations; and

WHEREAS, the City Council considered the proposed annexation and Comprehensive Plan map/Zoning map amendment at its regularly scheduled City Council meeting on April 21, 2009; and

WHEREAS, the Council finds that the proposed annexation is consistent with the City's Urban Growth Management Agreement and the approval of the voters and the consents of affected property owners; and

WHEREAS, the Council deems it in the public interest to declare an emergency so that this ordinance take effect as specified below, prior to the expiration of the 30-day period specified in the City Charter, because regional planning for the affected property is underway and the jurisdiction over the affected property should be established as soon as possible to facilitate the regional planning effort, as required by Metro.

Annexation and Comprehensive Plan Map/Zoning Map Amendment ANN-01-09/CPA-03-09

I Ordinance #387 Now, therefore, based on the foregoing,

THE CITY OF HAPPY VALLEY ORDAINS AS FOLLOWS:

- Section 1. The City Council declares the territory described in Exhibit B, and depicted in Exhibit A is annexed to Happy Valley effective April 21, 2009
- <u>Section 2.</u> The City of Happy Valley declares through the legislative process that the following city zoning designations shall apply to eight of the Tax Lots proposed for annexation, as pursuant to Section 16.40.080 of the Happy Valley Municipal Code:

12E34D01600- Medium Density Residential (R-10) 12E34DD01800- Medium-Low Density Residential (R-15) 13E31C01100- Residential 5,000 square feet (R-5) 13E31C01400- Residential 5,000 square feet (R-5) 22E02DA00100- Institutional and Public Use (IPU) 22E03AA00300- Mixed Use Commercial (MUC) 22E03AA00400- Mixed Use Commercial (MUC) 22E03AA00500- Mixed Use Commercial (MUC)

<u>Section 3.</u> The City Council adopts the Annexation Application and Comprehensive Plan Map/Zoning Map Amendment (ANN-01-08/CPA-03-09) and the associated Staff Report to the City Council dated April 21, 2009

Section 4.

The territory described in Exhibit A, and depicted in Exhibit B is hereby annexed to the North Clackamas Parks and Recreation District and is withdrawn from the Clackamas County Enhanced Law Enforcement District effective April 21, 2009

Section 5.

- The City Recorder is directed to:
 - 1. File a copy of this Ordinance and the statements of consent to annexation consistent with ORS 222.180 with the Secretary of State and Department of Revenue;
 - Mail a copy of this ordinance to Metro including the required fee consistent with Metro Code Chapter 3.09.030(e); and
 - 3. Mail a copy of this Ordinance to Clackamas County and any other necessary parties consistent with Metro Code Chapter 3.09.030(e).

Annexation and Comprehensive Plan Map/Zoning Map Amendment ANN-01-09/CPA-03-09

Ordinance #387

<u>Section 6.</u> An emergency is declared to exist and as provided by Section 32 of the Happy Valley City Charter this Ordinance takes effect on April 21, 2009

READ for the first time at the regular meeting of the City Council of the City of Happy Valley, Oregon, on April 21, 2009 and read for the second time on April 21, 2009, and adopted by a unanimous vote of the members of the City Council of the City of Happy Valley, Oregon.

CITY OF HAPPY VALLEY

ATTEST:

Mayor Rob Wheeler

Marylee Walden, City Recorder

Annexation and Comprehensive Plan Map/Zoning Map Amendment ANN-01-09/CPA-03-09

ՎՈրեսիդերութիվումերիդերիներ CITY OF HAPPY VALLEY 12915 s.f. king rd. Happy Valley, oregon 97086-6204 -

•.

Attn: Plan Amendment Specialist Dept. of Land Conservation & Development 635 Capitol Street NE, Suite 150 Salem, OR 97301-2540



-