

Department of Land Conservation and Development

635 Capitol Street NE, Suite 150 Salem, Oregon 97301-2524 Phone: (503) 373-0050 First Floor/Coastal Fax: (503) 378-6033 Second Floor/Director's Office Fax: (503) 378-5518 Third Floor/Measure 37 Fax: (503) 378-5318 Web Address: http://www.oregon.gov/LCD

NOTICE OF ADOPTED AMENDMENT

July 21, 2010

TO: Subscribers to Notice of Adopted Plan or Land Use Regulation Amendments

FROM: Angela Houck, Plan Amendment Program Specialist

SUBJECT: Columbia City Plan Amendment DLCD File Number 001-08

The Department of Land Conservation and Development (DLCD) received the attached notice of adoption. A copy of the adopted plan amendment is available for review at the DLCD office in Salem and the local government office.

Appeal Procedures*

DLCD ACKNOWLEDGMENT or DEADLINE TO APPEAL: Wednesday, August 11, 2010

This amendment was submitted to DLCD for review 45 days prior to adoption and the jurisdiction determined that emergency circumstances required expedited review. Pursuant to ORS 197.830 (2)(b) only persons who participated in the local government proceedings leading to adoption of the amendment are eligible to appeal this decision to the Land Use Board of Appeals (LUBA).

If you wish to appeal, you must file a notice of intent to appeal with the Land Use Board of Appeals (LUBA) no later than 21 days from the date the decision was mailed to you by the local government. If you have questions, check with the local government to determine the appeal deadline. Copies of the notice of intent to appeal must be served upon the local government and others who received written notice of the final decision from the local government. The notice of intent to appeal must be served and filed in the form and manner prescribed by LUBA, (OAR Chapter 661, Division 10). Please call LUBA at 503-373-1265, if you have questions about appeal procedures.

*<u>NOTE:</u> THE APPEAL DEADLINE IS BASED UPON THE DATE THE DECISION WAS MAILED BY LOCAL GOVERNMENT. A DECISION MAY HAVE BEEN MAILED TO YOU ON A DIFFERENT DATE THAN IT WAS MAILED TO DLCD. AS A RESULT YOUR APPEAL DEADLINE MAY BE EARLIER THAN THE ABOVE DATE SPECIFIED.

Cc: Lisa Smith & John Rankin, City of Columbia City Gary Fish, DLCD Regional Representative Gloria Gardiner, DLCD Urban Planning Specialist Amanda Punton, DLCD Urban Planner



if 2 DLCD big 2 DLCD big 2 DLCD big 2 DLCD big 3 DLCD big 4 DLCD big 4 DLCD big 5 DLCD big 6 DLCD big 6 DLCD big 6 DLCD big 7 DLCD big 7 DLCD big 8 DLCD big 8 DLCD big 9 DLCD <	ter the Final urisdiction
Jurisdiction: City of Columbia City	Local file number:
Date of Adoption: 6/17/10	Date Mailed: 7/8/2010 (Corrected 7/20/10)
Was a Notice of Proposed Amendment (Form 1) mailed	to DLCD? 🗌 Yes 🗌 No Date:
🔀 Comprehensive Plan Text Amendment	🔯 Comprehensive Plan Map Amendment
Land Use Regulation Amendment	Zoning Map Amendment
New Land Use Regulation	Other:
Summarize the adopted amendment. Do not use tee	chnical terms. Do not write "See Attached".

Adopt updated population forecast, amend Comprehensive Plan related to housing, and expand UGB by adding two parcels totaling approximately 6 acres.

Does the Adoption differ from proposal? Please select one

Original proposal also includes designating parcels, annexation and rezoning. Those actions have been delayed until Columbia County acts on the urban growth boundary expansion. An additional notice of adoption will be submitted when local action is complete.

Plan Map Changed from: NA	to: NA
Zone Map Changed from: NA	to: NA
Location: Columbia County, Oregon	Acres Involved: 6
Specify Density: Previous: N/A	New: .75 du/a
Applicable statewide planning goals:	
1 2 3 4 5 6 7 8 9 10 11 Image: I	12 13 14 15 16 17 18 19
Did DLCD receive a Notice of Proposed Amendment.	
45-days prior to first evidentiary hearing?	🔀 Yes 🗌 No
If no, do the statewide planning goals apply?	🗌 Yes 📃 No
If no, did Emergency Circumstances require immedia	te adoption? Yes No

DLCD file No. _____

Please list all affected State or Federal Agencies, Local Governments or Special Districts:

Columbia County, Oregon Department of Fish and Wildlife, Division of State Lands

Local Contact: Lisa Smith, John	A. Rankin, LLC	Phone: (503) 543-2010	Extension:
Address: 26715 SW Baker Road		Fax Number:	
City: Sherwood	Zip: 97140	E-mail Address: lisasmith	acolcenter.org

ADOPTION SUBMITTAL REQUIREMENTS

This Form 2 must be received by DLCD no later than 5 days after the ordinance has been signed by the public

official designated by the jurisdiction to sign the approved ordinance(s)

per ORS 197.615 and OAR Chapter 660, Division 18

- 1. This Form 2 must be submitted by local jurisdictions only (not by applicant).
- 2. When submitting, please print this Form 2 on light green paper if available.
- 3. <u>Send this Form 2 and One (1) Complete Paper Copy and One (1) Electronic Digital CD (documents and maps) of the Adopted Amendment to the address in number 6</u>:
- 4. Electronic Submittals: Form 2 Notice of Adoption will not be accepted via email or any electronic or digital format at this time.
- 5. The Adopted Materials must include the final decision signed by the official designated by the jurisdiction. The Final Decision must include approved signed ordinance(s), finding(s), exhibit(s), and any map(s).
- 6. DLCD Notice of Adoption must be submitted in One (1) Complete Paper Copy and One (1) Electronic Digital CD via United States Postal Service, Common Carrier or Hand Carried to the DLCD Salem Office and stamped with the incoming date stamp. (for submittal instructions, also see # 5)] MAIL the PAPER COPY and CD of the Adopted Amendment to:

ATTENTION: PLAN AMENDMENT SPECIALIST DEPARTMENT OF LAND CONSERVATION AND DEVELOPMENT 635 CAPITOL STREET NE, SUITE 150 SALEM, OREGON 97301-2540

- 7. Submittal of this Notice of Adoption must include the signed ordinance(s), finding(s), exhibit(s) and any other supplementary information (see <u>ORS 197.615</u>).
- Deadline to appeals to LUBA is calculated twenty-one (21) days from the receipt (postmark date) of adoption (see <u>ORS 197.830 to 197.845</u>).
- In addition to sending the Form 2 Notice of Adoption to DLCD, please notify persons who participated in the local hearing and requested notice of the final decision at the same time the adoption packet is mailed to DLCD (see <u>ORS 197.615</u>).
- 10. Need More Copies? You can now access these forms online at http://www.lcd.state.or.us/. You may also call the DLCD Office at (503) 373-0050; or Fax your request to: (503) 378-5518.

Council Bill: 10-561

ORDINANCE NO. 10-658-O

AN ORDINANCE AMENDING THE COMPREHENSIVE PLAN FOR THE CITY OF COLUMBIA CITY, OREGON, AS ADOPTED BY ORDINANCE NO. 03-585-O; DECLARING AN EMERGENCY.

THE CITY OF COLUMBIA CITY HEREBY ORDAINS AS FOLLOWS:

Section 1. In compliance with OAR 660-024-0030, which states that "Cities must adopt a 20 year population forecast for the urban area consistent with the coordinated county forecast", the City of Columbia City hereby adopts the sections of "Population Forecasts for Columbia County Oregon, its Cities & Unincorporated Area 2010 to 2030, dated February 2008" related to Columbia City.

Section 2. In support of the above, the City Council hereby adopts the findings, conclusions and recommendations in the staff report dated April 15, 2010.

<u>Section3: Emergency Clause:</u> Conditions in the City of Columbia City are such that this is necessary for the immediate preservation of the public health, peace and safety. An emergency is hereby declared to exist by unanimous vote of the Council, and this Ordinance shall be in full force and effect after its passage by the Council and approval by the Mayor.

Adopted by the City Council on this 20th day of May, 2010, by the following vote:

AYES: 4 NAYS: 0 ABSENT: 1 ABSTAIN: 0

Approved by the Mayor this 21st day of May, 2010.

herry a. young

Mayor

ATTEST:

eahnette Rivers

City Administrator/Recorder

Effective date: May 21, 2010

Ordinance No. 10-658-O

Council Bill No. 10-558

ORDINANCE NO. 10-661-O

AN ORDINANCE AMENDING THE COMPREHENSIVE PLAN FOR THE CITY OF COLUMBIA CITY, OREGON, AS ADOPTED BY ORDINANCE NO. 03-585-0, EXPANDING THE URBAN GROWTH BOUNDARY AND AMENDING THE COLUMBIA CITY COMPREHENSIVE PLAN AND ZONING MAP.

THE CITY OF COLUMBIA CITY HEREBY ORDAINS AS FOLLOWS:

<u>Section 1.</u> For reference purposes, the City hereby amends Appendix F of the adopted Comprehensive Plan to include Section II. H. Housing as adopted June 10, 2003.

Section 2. The City hereby adopts the following as Section II. H. Housing:

H. HOUSING [State Goal No. 10 - To provide for the housing needs of citizens of the State.]

1. Population: The population of Columbia City grew slowly for many of the last forty years. From 1950 to 1985, the City increased by an average rate of 17 people per year. After 1985, the City experienced a much faster growth rate.

Factors contributing to this increased growth included improvements to the Columbia River Highway and the installation of the city-wide sewer system. Further improvements to the Highway occurred in the late 1990's and population continued to grow.

In 2003, the City updated its Comprehensive Plan population projection based on the historical 4% annual growth rate and the 2000 census. At that time, the City projected a total of 2,871 persons in 2020.

In 2009, Columbia County updated the Columbia County population forecast based on population forecasts provided by Portland State University. In accordance with OAR 660-024-0030, which states "Cities must adopt a 20 year population forecast for the urban area consistent with the coordinated county forecast", the City has adopted the relevant portions of the Columbia County Population Forecast¹.

The forecast projects that the growth rate will slow from 4.6% in 2000 to 1.0% in 2030 resulting in a total population of 2,532 by 2030. Further, a reduction in

Ordinance No. 10-661-0

¹ Population Forecasts for Columbia County Oregon, its Cities & Unincorporated Area 2010 to 2030, prepared by Portland State University, February 2008.

average household size is projected from 2.55 persons per dwelling unit in 2010 to 2.43 persons per dwelling unit in 2030.

In updating the projected housing needs, the City has averaged the reduction in persons per dwelling unit and is basing its current analysis on 2.5 persons per dwelling unit, the average of the household sizes projected for 2010 and 2020.

2. Housing Needs

2,532
2.5 persons/du ²
1013 units

In 2003, the City analyzed historic growth patterns, increased the average density for multi family and manufactured homes in parks and projected that average density for single family dwellings would decrease slightly as the existing in-fill lots were developed. Based on the 2003 projection of needed housing⁴, current housing types have been updated as follows:

Type of Housing	Percent of All Units	Total Units	Average Density	Acreage for Residences	Acreage for Roads/ Utilities	Total acreage needed
Single					10.0	70.4
Family/Duplex*	76%	306	5 du/acre	61.2	12.2	73,4
Multi Family	17%	68	10 du/acre	6,8	1.4	8.2
Manufactured Homes in Parks	7%	28	8 du/acre	3.5	.7	4.2
Total	100%	402		71.5	14.3	85.8

2009 Projected Needed Housing Types

*Includes manufactured homes on individual lots and single family attached.

⁴ Appendix F, Columbia City Comprehensive Plan

Ordinance No. 10-661-0

²Page 14, Columbia County Oregon Population Forecasts 2010-2030, Portland State University Population Research Center based on average of 2010 and 2020 average household size.

³ Columbia City Buildable Lands Inventory and Needs Analysis, Final Report, May 29, 2001.

3. 2003 Urban Growth Boundary expansion

The Columbia City Buildable Lands Inventory and Needs Analysis⁵ indicated there were 56.0884 acres available in the urban growth boundary for residential development. Of this 56.0884 acres, 4.164 acres were zoned non-residential and 2.996 acres, projected to provide 12 dwelling units⁶, was located west of McBride Creek on land containing slopes exceeding 25% and having no existing access or public services. This acreage was subtracted from the available acreage. The remaining 48.9284 acres was projected to provide 212 dwelling units including 202 single family and 10 multi family dwelling units.

In 2003, the urban growth boundary was expanded to include adequate acreage to provide 99 single family dwelling units in a manner that addressed the needs identified in the Columbia City Transportation System Plan and the Columbia City Parks Master Plan and the constraints imposed by the topography adjacent to the City's existing urban growth boundary. While the 2003 expansion addressed the need for additional single family/duplex units, the City was unable to include properties that would be appropriate for multi-family development and for manufactured home parks because of the topographical constraints on all properties surrounding the City. Those constraints remain.

Type of Housing	Percent of All Units	Total Units Needed	Units included in 2003 Expansion	Additional Units Needed
Single Family/Duplex*	76%	306	301	5
Multi Family	17%	68	10	58
Manufactured Homes in Parks	7%	28	0	28
Total	100%	402	311	91

2009 Projected Additional Dwelling Units Needed

*Includes manufactured homes on individual lots and single family attached.

Ordinance No. 10-661-O

⁵A complete copy of the Columbia City Buildable Lands Inventory and Needs Analysis is available for reference at the Columbia City Hall.

⁶Columbia City Buildable Lands Inventory and Needs Analysis, page 57

4. 2009 Urban Growth Boundary Expansion

In 2003, the City analyzed all properties surrounding the urban growth boundary. Based on that analysis, the City expanded the urban growth boundary to include what was believed to be all of the remaining properties adjacent to the existing urban growth boundary where the topography and natural features would permit efficient and economic provision of municipal services.

In 2009, the City was made aware that those two small parcels adjacent to the northwest corner of the urban growth boundary appropriate for a limited number of single family dwellings and for a significant extension of the McBride Creek Recreational Trail. The first parcel, identified on Columbia County Tax Map 5121 at Tax Lot 200, contains approximately 4.4 acres and is currently zoned Surface Mining (SM). The second parcel, identified on Columbia County Tax Map 5121 as Tax Lot 417, contains approximately 1.6 acres and is currently zoned Forest Agriculture (FA-19).

The SM parcel is not identified as a resource in the Columbia County surface mining inventory and is too small to be economically useful in accordance with the zone. The FA-19 parcel is too small to be economically useful in accordance with the zone. Further, both properties are located between McBride Creek and the existing urban growth boundary. Neither of the properties are separated from the urban growth boundary by steep slopes. Two City streets provide direct, existing access to the properties. Municipal water service had previously been provided to a mobile home located on the SM property.

Columbia County and the City of Columbia City adopted the revised population forecast and the City determined that a need existed for additional single family dwelling units. The City finds that the addition of these properties to the urban growth boundary addresses the need for single family dwelling units. Further, the addition of this property provides 1,800 feet of the McBride Creek Recreational Trail and approximately 4 acres of park and open space benefitting the citizens of Columbia City.

There are 12 acres of non-resource land adjacent to the Columbia City UGB. They are located west of the existing UGB and west of Ninth Street and they continue to be unsatisfactory for development at urban densities due to the slopes greater than 25%, visual indications of previous earth movements, and cost prohibitions and technical limitations to the provision of municipal services. Further, the GIS overview map of potential rapidly moving landslide hazards in Western Oregon appears to include these properties. There are no other non-resource lands adjacent to the Columbia City UGB. Therefore, it to necessary to consider resource lands in this expansion of the urban growth boundary.

Ordinance No. 10-661-O

The properties surrounding the existing urban growth boundary were identified and reviewed for possible inclusion in the urban growth boundary. The analysis, which includes a two page table and two maps, follows. The only properties that were determined to be suitable for urban development were Tax Lots 5121-00-00200 and 5121-00-00417.

The City finds that, with the expansion of the urban growth boundary to include Tax Lot 5121-00-00200 and 5121-00-00417, there will be no other properties adjacent to the Columbia City urban growth boundary where the topography and natural features permit efficient and economic provision of municipal services. On the north side, the Columbia City urban growth boundary abuts Columbia County properties with existing mining and industrial uses. The south urban growth boundary line is separated from the City of St. Helens by a marshy wetland. The east urban growth boundary is formed by the Columbia River. On the west, there are significant topographical constraints. The USDA soil conservation service map, sheet 31, indicates a band of soil type 70 E. According to the soil legend, 70 E is Xerochrepts, steep. This band runs parallel with Columbia City on the west side of McBride Creek. Xerochrepts are very deep, somewhat poorly drained to well drained soils on short terrace escarpments. Slope is 20 to 50 percent. Further, the GIS overview map of potential rapidly moving landslide hazards in Western Oregon appears to include these properties. These properties were not suited to development at urban densities in 2003 and there has been no change.

Because there are no lands available to expand to, in the future, the City will need to update the buildable lands inventory, revisit and update projected needed housing types and address the need for higher density housing, as appropriate. Additionally, the City permits and encourages dwelling units on the second story of commercial structures in the commercial and industrial zones as a method of increasing multi family dwelling units.

Section 4. The City hereby adopts the attached Analysis of Properties Adjacent to the UGB and related maps.

<u>Section 5.</u> The Columbia City Comprehensive Plan and Zoning map is hereby amended by the addition of the real property owned by Wayne and Judith Weigandt described in Exhibit A and real property owned by Wayne Weigandt described in Exhibit B, attached hereto and incorporated herein. The portion identified on the applicant's preliminary plan as buildable shall be designated, R-1, Low Density Residential. The remainder of the property shall be designated PL, Public Land.

<u>Section 6.</u> In support of the above, the City Council hereby adopts recommendations of the Planning Commission and the findings, conclusions and recommendations in the staff report dated April 15, 2010.

Ordinance No. 10-661-O

Section 7. The effective date of this ordinance shall be 30 days after the date of adoption.

First reading: May 20, 2010

Second reading: June 17, 2010

Adopted by the City Council this 17th day of June, 2010, by the following vote:

AYES: 5 NAYS: 0 ABSENT: 0 ABSTAIN: 0

Approved by the Mayor the 18th day of June, 2010.

Cheryl A. Young Mayor

ATTEST:

ahnette Rivers

City Administrator/Recorder

Effective date: July 18, 2010

Ordinance No. 10-661-O

Analysis of Properties adjacent to Columbia City Urban Growth Boundary

Number		Total		Current	
On Map	Tax Lot Number	Acreage	Owner	Zoning	Comments
1.	51.28-04-2600	.92	Weyerhaeuser Company	FA-19	Determined unsuitable for urban development in 2003. Per USDA Soil Survey of Columbia County, Oregon, soil type Is Xerochrepts, steep (20 to 50% slope), native vegetation includes Douglas Fir and unit is suited to timber production. Currently part of a larger forest resource tract. Appears to include potential landslide hazard zones per hazard layer data from DOGAMI Publication IMS-2.
2	5128-00-00800	84.64	Weyerhaeuser Company	FA-19	Determined unsuitable for urban development in 2003. Per USDA Soli Survey of Columbia County, Oregon, soli type is Xerochrepts, steep (20 to 50% slope), native vegetation includes Douglas Fir and unit is suited to timber production. Forest resource tract. Appears to include potential landslide hazard zones per hazard layer data from DOGAMI Publication IMS-2.
3	5128-00-00300	66.20	Probst, Voris D & Mildred C, Trustees	FA-19	Determined unsuitable for urban development in 2003. Per USDA Soll Survey of Columbia County, Oregon, soil type is Xerochrepts, steep (20 to 50% slope), native vegetation includes Douglas Fir and unit is suited to timber production. Forest resource tract. Appears to include potential landslide hazard zones per hazard layer data from DOGAMI Publication IMS-2.
4	5128-BO-00400	45.94	Bitte Timber Development Company	FA-19	Determined unsuitable for urban development in 2003. Per USDA Soil Survey of Columbia County, Oregon, soil type is Xerochrepts, steep (20 to 50% slope), native vegetation includes Douglas Fir and unit is suited to timber production. Forest resource tract. Appears to include potential landslide hazard zones per hazard layer data from DOGAMI Publication IMS-2.
5	5128-CA-04000	12.51	Probt, Voris D and Mildred C. Trustees	PF-76	Determined unsuitable for urban development in 2003. Per USDA Soll Survey, site is separated from the west UGB boundary by Xerochrepts, steep. Native vegetation includes Douglas Fir. Unit is suited to timber production. The Xerochrepts negatively affect provision of municipal services. Site has indications of previous ground movement and appears to include potential landslide hazard zones per hazard layer data from DOGAMI Publication IMS-2.
6	5128-CA-04700	2.00	Delaney, Francis M.	RR-2	Determined to be unsuitable for development at urban densities in 2003. The parcel is developed to County standards. Parcel is located on a terrace of Multinomah loarn surrounded by Xerochrepts, physically limiting and economically prohibiting the provision of municipal services. Indications of ground movement visible from the access road to the site.
7	5128-CA-04900	1.71	Probst, Voris D and Mildred C, Trustees	1	Determined to be unsuitable for development at urban densities in 2003. The parcel is developed to County standards. Parcel is located on a terrace of Multhomah loam surrounded by Xrochrepts, physically limiting and economically prohibiting the provision of municipal services. Indications of ground movement visible from the access road to the site.

UGB Expansion Analysis, April, 2010

Page 1

、「うん」と、、、、もんないないないないで、こうないない

Number	}	Total		Current	
On Map	Tax Lot Number	Acreage	Owner	Zoning	Comments
8	5128-24-00102	1.96	iverson, Chris A & Kay E	PF-76	Determined unsuitable for urban development in 2003. Per USDA Soil Survey of Columbia County, Oregon, soil type is Xerochrepts, steep (20 to 50% slope), native vegetation includes Douglas Fir and unit is suited to timber production. Currently part of a larger forest resource tract. Appears to include potential landslide hazard zones per hazard layer data from DOGAMI Publication IMS-2.
9	5121-00-00300	55,6	Bitte Timber Development Company.	FA-19	Determined unsultable for urban development in 2003. Per USDA Soll Survey, site Is separated from the west UGB boundary by Xerochrepts, steep. Native vegetation includes Douglas Fir. Unit is suited to timber production. The Xerochrepts negatively affect provision of municipal services. Site has indications of previous ground movement and appears to include potential landslide hazard zones per hazard layer data from DOGAMI Publication IMS-2.
10	5121-00-00100	51,12	Iron Triangle Investments	Industrial	Separated from UGB by McBride Creek and Xerochrepts. Future development to County standards as Industrial site
11	5121-00-00102	26.20	Morse Brothers Inc.	Industrial	Separated from UGB by McBride Creek. Developed to County standards as industrial site.
12	5121-00-00200	4.40	Welgandt, Wayne W & Judith Ann	SM	Portion suitable for urban development. Contains section of McBride Creek Trail. Municipal services and access available.
13	5121-00-00417	1.54	Welgandt, Wayne	FA-19	Portion suitable for urban development. Contains section of McBride Creek Trail. Municipal services and access available.

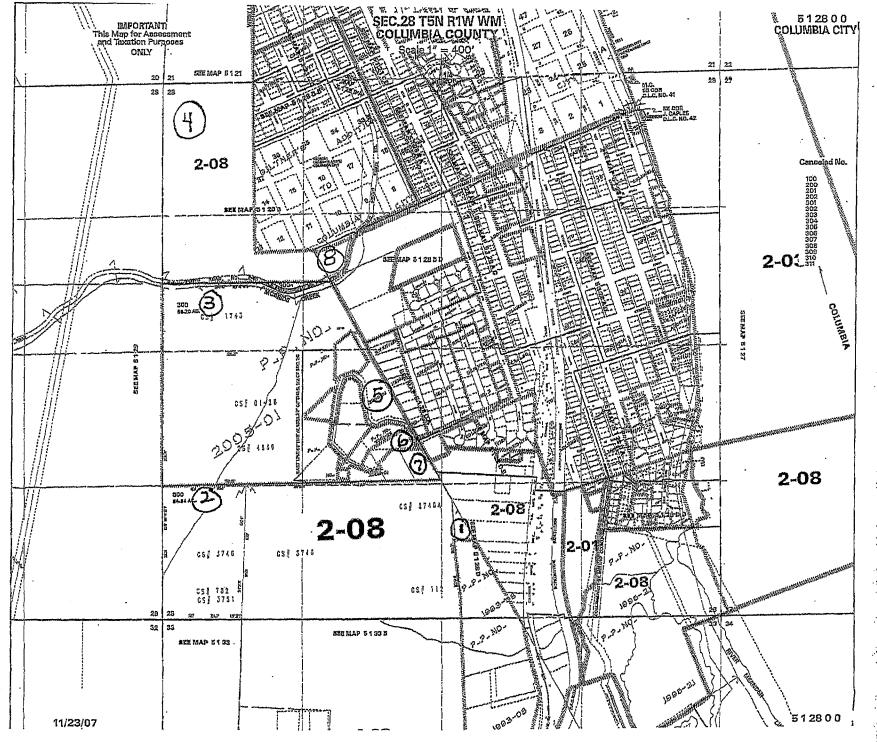
UGB Expansion Analysis, April, 2010

and makes

- 2 - 1 - 1

States -

ころになった こうちょうちょうちょう いちないない



などの問題にしたとの問題をおけての言語を目的に、たちできたは、 のないないので、なないないない

L. Status

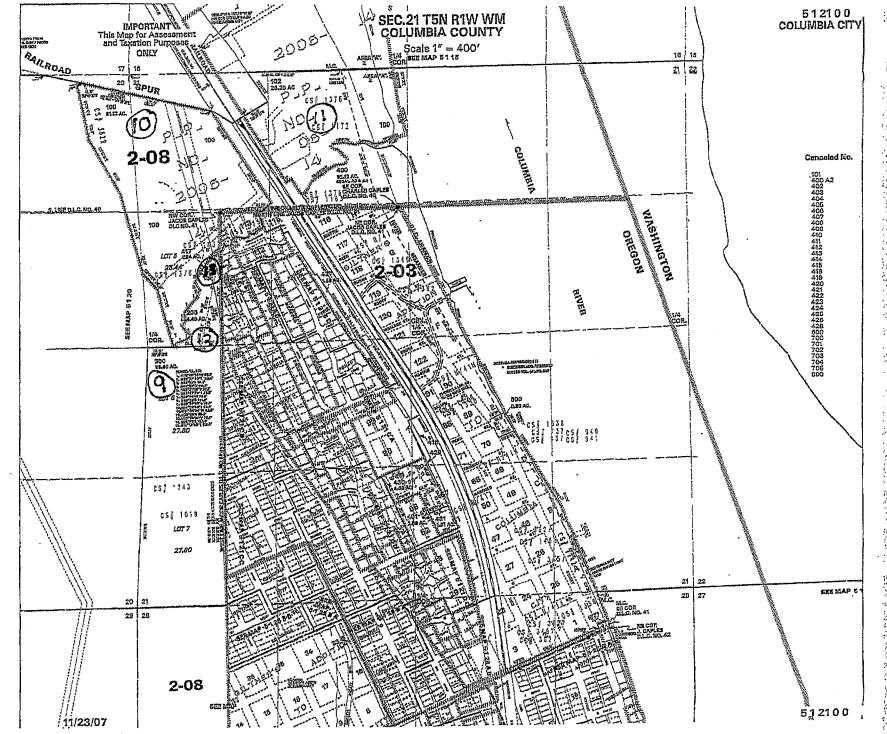


EXHIBIT A TL 5121-00-00200

LEGAL DESCRIPTION

Parcel 1: That portion of the following described tract lying within Government Lot 5 in Section 21, Township 5 North, Range 1 West of the Willamette Meridian, Columbia County, Oregon: Beginning at a point which is South 0°18'46" East a distance of 594.3 feet from the Northwest comer of Jacob Caples Donation Land Claim No, 41 (Gillner's Addition to Columbia City), Section 21, Township 5 North, Range 1 West of the Willamette Meridian, Columbia County, Oregon: Section 21, Township 5 North, Range 1 West of the Willamette Meridian, Columbia City), Section 21, Township 5 North, Range 1 West of the Willamette Meridian, Columbia County, Oregon: thence West a distance of 50.0 feet; thence South 11°00" West a distance of 764.87 feet; thence East a distance of 200.0 feet to a point on the West line of said Giltner's Addition to Columbia City; thence North 0°18'42" West a distance of 760.00 feet to the point of beginning, EXCEPT that portion conveyed to Crown Zellerbach Corporation (shown as Parcel 1) in deed recorded February 2, 1960 in Book 141, page 668, Deed Records of Columbia County, Oregon.

52° - 1

Parcel 2: Beginning at a point on the South line of Government Lot 5, Section 21, Township 5 North, Range 1 West, Willemeite Meridian, Columbia County, Oregon, which is South 1520' West 1,317.4 feet and North 86°21' West 200.0 feet from the Northwest corner of Gilfmer's Addition to Columbia City, Columbia County, Oregon; thence continuing along the South line of Government Lot 5 North 68°21' West a distance of 225.2 feet to the center of a creek; thence down the center of safd creek as follows: North 29°40 ½' West 39.1 feet; North 65°37 ½ East 103.0 feet; North 56°35' East 64.1 feet; North 42°09' West 115.1 feet; North 65°37 ½ East 103.0 feet; North 56°35' East 64.1 feet; North 42°09' West 115.1 feet; North 65°37 ½ East 103.0 feet; North 33°27 ½ East 33.9 feet; North 9°55' West 79.6 feet; North 36°38' East 151.0 feet; North 33°27 ½ East 52.3 feet; North 14°50 ½ East 65.0 feet; North 31°34 ½' West 82.5 feet; North 23°46' East 66.9 feet; thence leaving the creek North 36°55 ½ East a distance of 30.7 feet; thence South 55°52' East a distance of 137.9 feet; thence South 12°19'50° East a distance of 115.5 feet to a point on the West line of tract conveyed to Russell Boulby and Mildred Boulby by deed recorded in Book 88, page 224, Deed Recorde of Columbia County, Oregon; thence South 12°39' West along the West line of said Boulby tract, a distance of 569.2 feet to the point of beginning.

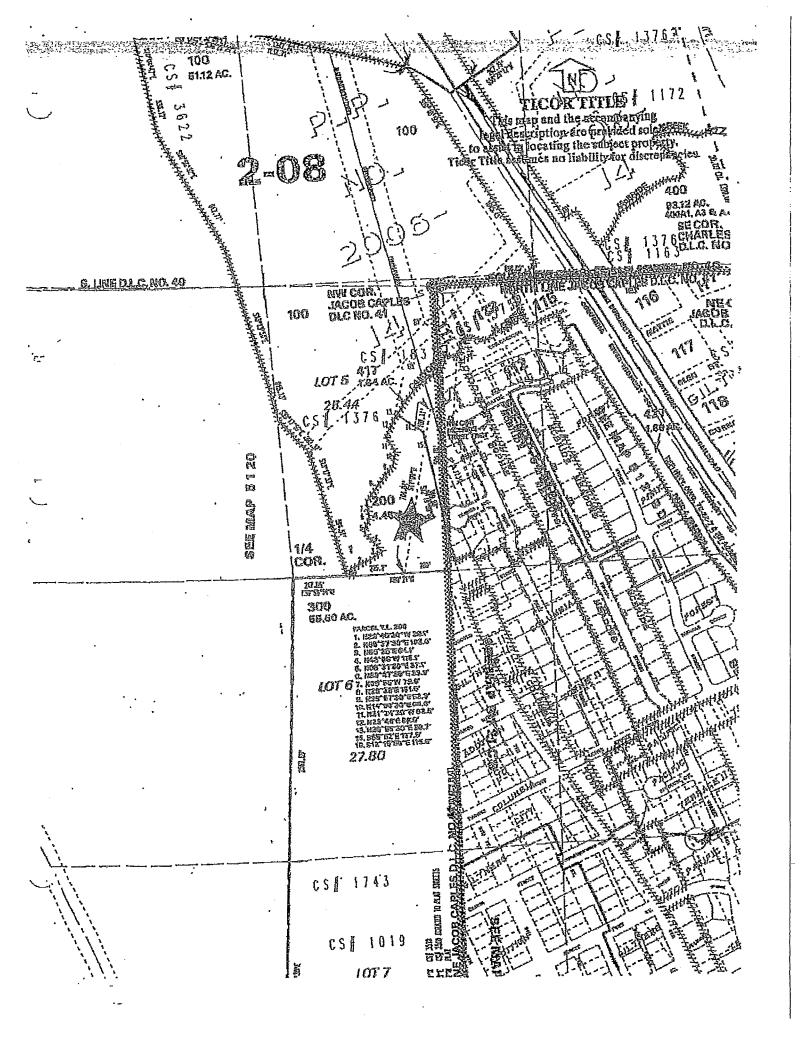


EXHIBIT B TL 5121-00-00417

Legal Description

1

Exploring at the Monthesed course of Loi 11, Explicit, Coloration Yourse 4, as per plat on file and of recent in the clarify object of Coloration Councy, Creater, Second North 22* 13* West 8 Coloration of 11:00 fact in the Montheset colorator of Exp Cale II. Expending of the period line; in coloration Colorido Colorator of Coloration Councy, Creater, Second North 22* 13* West 8 Coloration Colorido Laborator of Coloration Council, Creater, Status, of the period line; in coloration Colorator Colorator of Coloration Council, Coloration Status, of the period line; in coloration Colorator Colorator of Coloration Colorator of Colorator Colorator and Charles Council Colorator Colorator of 14:000 Status in the Monthesed Councer of and Coloration Colorator Colorator Colorator of 14:000 Status in the Monthesed Councer of and Coloration Colorator Colorator Colorator of 14:000 Status in the Monthesed Councer of and Coloration Councer Colorator Colorator Colorator Colorator Colorator and Coloration Councer Colorator Colorator Colorator Colorator Colorator Status in the North Part of Line 24* 11* East 4:200 Council Towns 1; Status 10:000 Zer 11* West 4: a Colorator of Status 20:000 Status in Councer Colorator Colorator Colorator Colorator Colorator Colorator Mathematics Colorator Mathematics of 14:000 Northon Monthesed Councer Colorator Mathematics of 14:000 Northon Monthesed Councer Colorator Col Expansed and the first of the second s tanks he factors for the set a determ of 41.70 (set there seets the factors for a determ of 41.70 (set) there is a determ of 41.75 fact the determine of 4 Then is the canadron of the second manufacture include control to be for the second parameters of the first of radii recently francisco Simple a chinescon of 60.21 for both in Artificialy extension of first Westerly line of G.H. Machine Transfer tand, michaeven in 1941 Gainer's Antigian to some 221 for East-glowage and Westerly line a chinesce of 60.644 for to the point of beginning. EXCEPTEND THEREFROM that portion glow in the First to Say for Park recorded January 27, 2006 as First Human 2008-0511404 and in First Book 6, page 60 and 81, formula of Columbia Anticide Column Cázsky, Oragon,

附近的门口,但是

'rr

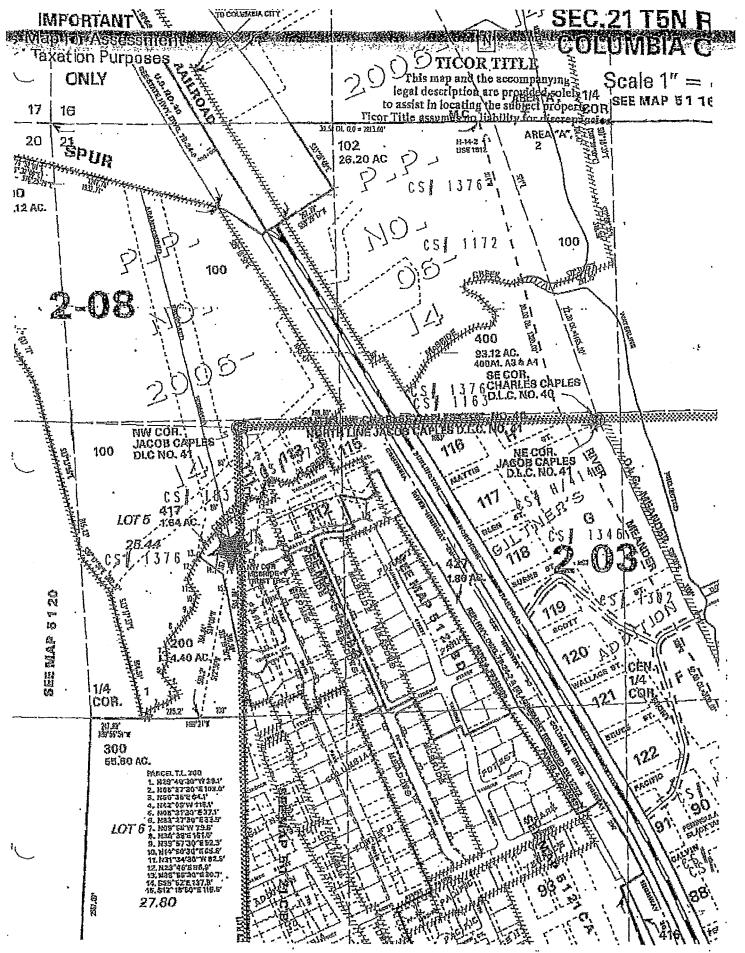
Subject by . The following numbers are consisted from the consistent for posity based on the providerly of


- International intercentences of non-units contactive interpret context on the product of the property in Context of the product of Context of the product of Context of Context of Context of the product o

L. Come pullen al suid land has been lought which the boundaries framed by son relation memory of CANYON CREEK or has been formed by concluse to bush perfor.

Any edited a claim based upon the scardes the logitudey of CANTON CREEK £. her charged in faction.

the s







Ms. Angela Houck Plan Amendment Specialist DLCD 125 Conital Street NE, Suite

DLCD 135 Capital Street NE, Suite150 Salen, OR 97301-2540