



Department of Land Conservation and Development

635 Capitol Street, Suite 150 Salem, OR 97301-2540 (503) 373-0050 Fax (503) 378-5518 www.lcd.state.or.us



NOTICE OF ADOPTED AMENDMENT

8/23/2010

TO: Subscribers to Notice of Adopted Plan

or Land Use Regulation Amendments

FROM: Plan Amendment Program Specialist

SUBJECT: City of Eugene Plan Amendment

DLCD File Number 001-09

The Department of Land Conservation and Development (DLCD) received the attached notice of adoption. Due to the size of amended material submitted, a complete copy has not been attached. A Copy of the adopted plan amendment is available for review at the DLCD office in Salem and the local government office.

Appeal Procedures*

DLCD ACKNOWLEDGMENT or DEADLINE TO APPEAL: Tuesday, September 07, 2010

This amendment was submitted to DLCD for review prior to adoption pursuant to ORS 197.830(2)(b) only persons who participated in the local government proceedings leading to adoption of the amendment are eligible to appeal this decision to the Land Use Board of Appeals (LUBA).

If you wish to appeal, you must file a notice of intent to appeal with the Land Use Board of Appeals (LUBA) no later than 21 days from the date the decision was mailed to you by the local government. If you have questions, check with the local government to determine the appeal deadline. Copies of the notice of intent to appeal must be served upon the local government and others who received written notice of the final decision from the local government. The notice of intent to appeal must be served and filed in the form and manner prescribed by LUBA, (OAR Chapter 661, Division 10). Please call LUBA at 503-373-1265, if you have questions about appeal procedures.

*NOTE: The Acknowledgment or Appeal Deadline is based upon the date the decision was mailed by local

government. A decision may have been mailed to you on a different date than it was mailed to DLCD. As a result, your appeal deadline may be earlier than the above date specified. No LUBA Notification to the jurisdiction of an appeal by the deadline, this Plan Amendment is acknowledged.

Cc: Rob Inerfeld, City of Eugene

Gloria Gardiner, DLCD Urban Planning Specialist Ed Moore, DLCD Regional Representative Bob Cortright, DLCD Regional Representative



E2 DLCD Notice of Adoption

This Form 2 must be mailed to DLCD within 5-Working Days after the Final Ordinance is signed by the public Official Designated by the jurisdiction and all other requirements of ORS 197.615 and OAR 660-018-000

D	In person electronic mailed
A T E	DEPT OF
S	AUG 16 2010
A M P	LAND CONSERVATION AND DEVELOPMENT For Office Use Only

Jurisdiction: City of Eugene	Local file number: MA 09-1
Date of Adoption: August 9, 2010	Date Mailed: August 10, 2010
Was a Notice of Proposed Amendment (Form 1) mailed	to DLCD? Xes No Date: 1/29/09
	Comprehensive Plan Map Amendment
Land Use Regulation Amendment	☐ Zoning Map Amendment
☐ New Land Use Regulation	Other:
Summarize the adopted amendment. Do not use te	chnical terms. Do not write "See Attached".
 Amend the Eugene-Springfield Regional Transportation S Remove completed transportation projects from properties. Adjust TransPlan twenty year planning period hor adoption; Add a footnote regarding the status of the West Eugene-Springfield Plan") to maintain consistency between the Region comprehensive plan. 	roject lists in <i>TransPlan</i> ; rizon to reflect actual (slower) growth rates since plan agene Parkway; and eld Metropolitan Area General Plan (the " <i>Metro</i> "
Does the Adoption differ from proposal? Please sele	ct one
Yes. A footnote regarding the status of the West Eugene I	
Plan Map Changed from: N/A	to:
Zone Map Changed from: N/A	to:
Location: N/A	Acres Involved: 0
Specify Density: Previous: N/A	New:
Applicable statewide planning goals:	
1 2 3 4 5 6 7 8 9 10 11 ☐ ☐ ☐ ☐ ☐ ☐ ☐ ☐ ☐ ☐ ☐ ☐ ☐ ☐ ☐ ☐ ☐ ☐ ☐	12 13 14 15 16 17 18 19
Did DLCD receive a Notice of Proposed Amendment	
45-days prior to first evidentiary hearing?	∑ Yes ☐ No
If no, do the statewide planning goals apply?	☐ Yes ☐ No
If no, did Emergency Circumstances require immedia	ate adoption? Yes No

DLCD file No. 001-09, related to 007-08

Please list all affected State or Federal Agencies, Local Governments or Special Districts:

City of Eugene, City of Springfield, Lane County, ODOT, DLCD

Local Contact: Kurt Yeiter, Senior Planner

Phone: (541) 682-8379

Extension:

Address: 99 E. Broadway, Suite 400

Fax Number: 541-682-8410

City: Eugene

Zip: 97401

E-mail Address: kurt.m.yeiter@ci.eugene.or.us

ADOPTION SUBMITTAL REQUIREMENTS

This Form 2 must be received by DLCD no later than 5 days after the ordinance has been signed by the public official designated by the jurisdiction to sign the approved ordinance(s)

per ORS 197.615 and OAR Chapter 660, Division 18

- 1. This Form 2 must be submitted by local jurisdictions only (not by applicant).
- 2. When submitting, please print this Form 2 on light green paper if available.
- 3. Send this Form 2 and One (1) Complete Paper Copy and One (1) Electronic Digital CD (documents and maps) of the Adopted Amendment to the address in number 6:
- 4. Electronic Submittals: Form 2 Notice of Adoption will not be accepted via email or any electronic or digital format at this time.
- 5. The Adopted Materials must include the final decision signed by the official designated by the jurisdiction. The Final Decision must include approved signed ordinance(s), finding(s), exhibit(s), and any map(s).
- 6. DLCD Notice of Adoption must be submitted in One (1) Complete Paper Copy and One (1) Electronic Digital CD via United States Postal Service, Common Carrier or Hand Carried to the DLCD Salem Office and stamped with the incoming date stamp. (for submittal instructions, also see # 5)] MAIL the PAPER COPY and CD of the Adopted Amendment to:

ATTENTION: PLAN AMENDMENT SPECIALIST DEPARTMENT OF LAND CONSERVATION AND DEVELOPMENT 635 CAPITOL STREET NE, SUITE 150 SALEM, OREGON 97301-2540

- 7. Submittal of this Notice of Adoption must include the signed ordinance(s), finding(s), exhibit(s) and any other supplementary information (see ORS 197.615).
- 8. Deadline to appeals to LUBA is calculated **twenty-one** (21) days from the receipt (postmark date) of adoption (see ORS 197.830 to 197.845).
- 9. In addition to sending the Form 2 Notice of Adoption to DLCD, please notify persons who participated in the local hearing and requested notice of the final decision at the same time the adoption packet is mailed to DLCD (see <u>ORS 197.615</u>).
- 10. Need More Copies? You can now access these forms online at http://www.lcd.state.or.us/. You may also call the DLCD Office at (503) 373-0050; or Fax your request to: (503) 378-5518

COUNCIL ORDINANCE NUMBER 20461

COUNCIL BILL NUMBER 5030

AN ORDINANCE AMENDING THE EUGENE-SPRINGFIELD METROPOLITAN AREA TRANSPORTATION PLAN (TRANSPLAN) TO ADJUST THE PLANNING PERIOD FROM YEAR 2015 TO YEAR 2027, TO REMOVE COMPLETED PROJECTS FROM THE PROJECT LISTS AND TO MAKE RELATED AMENDMENTS TO THE EUGENE-SPRINGFIELD METROPOLITAN AREA GENERAL PLAN.

ADOPTED: August 9, 2010

SIGNED: August 10, 2010

PASSED: 8/0

REJECTED:

OPPOSED:

ABSENT:

EFFECTIVE:
Pursuant to Section 6 and 8 of this Ordinance

ORDINANCE NO. 20461

AN ORDINANCE AMENDING THE EUGENE-SPRINGFIELD METROPOLITAN AREA TRANSPORTATION PLAN (TRANSPLAN) TO ADJUST THE PLANNING PERIOD FROM YEAR 2015 TO YEAR 2027, TO REMOVE COMPLETED PROJECTS FROM THE PROJECT LISTS AND TO MAKE RELATED AMENDMENTS TO THE EUGENE-SPRINGFIELD METROPOLITAN AREA GENERAL PLAN.

The City Council of the City of Eugene finds that:

- A. Chapter IV of the Eugene-Springfield Metropolitan Area General Plan (Metro Plan) sets forth procedures for amendment of the Metro Plan, which for Eugene are implemented by Chapter 9 of the Eugene Code, 1971.
- **B.** The Metro Plan identifies the Eugene-Springfield Metropolitan Area Transportation Plan (TransPlan) as a special purpose or functional plan which forms the basis for the Transportation Element of the Metro Plan and guides surface transportation improvements in the metropolitan area.
- C. The City Council adopted TransPlan by Ordinance No. 19385, enacted on April 28, 1986, which was subsequently amended by Ordinance No. 19584, enacted on November 28, 1988, Ordinance No. 19857, enacted on June 8, 1992, Ordinance No. 19872, enacted on September 9, 1992, Ordinance No. 19887 enacted on November 9, 1992, Ordinance No. 20186 enacted on February 14, 2000, Ordinance No. 20234 enacted on September 10, 2001, Ordinance No. 20258 enacted on July 8, 2002, and Ordinance No. 20442 enacted on November 9, 2009, adopting a revised Transportation Element of the Metro Plan and adopting revisions to TransPlan.
- **D.** On November 8, 2007, the Metropolitan Policy Committee adopted an update to the federally-required Regional Transportation Plan (RTP); the update included extending the RTP's planning period to 2031 and deleting projects that had been completed or that were determined to be no longer needed.
- E. Following a public hearing on April 7 2009, the Eugene Planning Commission recommended to the Eugene City Council that TransPlan be amended to adjust the planning period from year 2015 to year 2024, to remove completed transportation projects from TransPlan's project lists, and to make related amendments to the Metro Plan. On September 1, 2009, following Eugene, Springfield and Lane County's adoption of coordinated population forecasts, the Eugene Planning Commission recommended to the Eugene City Council that the previously-recommended 2024 planning period be adjusted to reflect the newly adopted population numbers.
- F. On June 17, 2010, the City Council conducted a public hearing on these amendments, and is now ready to take action based upon the above recommendations and the

evidence and testimony already in the record as well as the evidence and testimony presented at the public hearings held on adopting revisions to TransPlan and to the Metro Plan.

G. Substantial evidence exists within the record that the proposal meets the requirements of Chapter 9 of the Eugene Code, 1971 and the requirements of applicable state and local law as described in the findings adopted in support of this Ordinance.

NOW, THEREFORE,

THE CITY OF EUGENE DOES ORDAIN AS FOLLOWS:

- Section 1. TransPlan, adopted by Ordinance No. 19385, enacted on April 28, 1986, and amended by Ordinance No. 19584, enacted on November 28, 1988, Ordinance No. 19857, enacted on June 8, 1992, Ordinance No. 19872, enacted on September 9, 1992, Ordinance No. 19887 enacted on November 9, 1992, Ordinance No. 20186 enacted on February 14, 2000, Ordinance No. 20234, enacted on September 10, 2001, Ordinance No. 20258 enacted on July 8, 2002, and Ordinance No. 20442 enacted on November 9, 2009, is hereby amended as set forth in Exhibit A attached and incorporated herein by this reference.
- <u>Section 2</u>. The revisions to the 20-Year Financially-Constrained Roadway Projects list included in Exhibit A are hereby adopted by reference and made a part of the Metro Plan, as required by Metro Plan Policy F.9, page III-F-7. Project timing and estimated costs are not adopted as policy.
- <u>Section 3</u>. The Metro Plan, Transportation Element, Chapter III, Section F, is hereby amended as set forth in Exhibit B attached and incorporated herein by this reference.
- Section 4. The City Council adopts the findings set forth in the attached Exhibit C in support of this action.
- Section 5. If any section, subsection, sentence, clause, phrase or portion of this Ordinance is for any reason held invalid or unconstitutional by a court of competent jurisdiction, such portion shall be deemed a separate, distinct and independent provision and such holding shall not affect the validity of the remaining portions hereof.
- Section 6. Notwithstanding the provisions of the Eugene Charter of 2002, Sections 1-3 of this Ordinance shall not become effective until the Lane County Board of Commissioners and the Springfield City Council have taken action identical to the action taken by the City of Eugene in Sections 1-3 of this Ordinance.
- Section 7. The heading on Chapter 3, page 7 of TransPlan is hereby amended to add a footnote that states: "While transportation projects related to the West Eugene Parkway (WEP) remain on the project lists, the Metropolitan Policy Committee has eliminated all funding related to the WEP from the Metropolitan Transportation Improvement Program and the State Transportation Improvement Program and has deleted all WEP transportation projects from the

federally-required Regional Transportation Plan. Thus, no WEP transportation project can be relied upon as a 'planned transportation facility' under the state Transportation Planning Rule."

<u>Section 8</u>. Pursuant to EC 9.7730(2) and LC 12.225(1)(b), notwithstanding the provisions of the Eugene Charter of 2002, Section 7 of this Ordinance shall not become effective until the Lane County Board of Commissioners has taken action identical to the action taken by the City of Eugene in Section 7 of this Ordinance.

Passed by the City Council this

day of August, 2010

Deputy City Recorder

Approved by the Mayor this

/ day of

Marran

Trends and Issues

The region is anticipating significant population and employment growth. The population of the Eugene-Springfield area is expected to grow by 41 percent by [2015] 2027. Employment in the region is expected to grow by 43 percent during that same period. A forecast of trends during the planning period points to several issues should land use patterns and travel behavior continue as they exist today.

- Congestion would rise dramatically, increasing the cost of travel and reducing the efficiency of the region's roadway network. Congested miles of travel would increase from 2.8 percent of total miles traveled to 10.6 percent, a 283 percent increase. Vehicle miles traveled per capita would go from 10.99 to 11.83, a 7.7 percent increase.
- One of the primary roles played by public agencies is in the provision of transportation system infrastructure. Without a balanced approach to the development of future improvements, little change will be made in the transportation choices available to the region. With little improvement in choices, the proportion of drive alone auto trips would increase while the proportion of alternative modes use would decrease.
- ⇒ Shorter trip distance is one factor that contributes to making the use of alternative modes more attractive. The percentage of total trips under one mile in length would decline by 9.2 percent.

Overview of the Regional Transportation System Plan

The Eugene-Springfield Metropolitan Area Transportation Plan (TransPlan) guides regional transportation system planning and development in the Eugene-Springfield metropolitan area. TransPlan includes provisions for meeting the transportation demand of a projected population of 296,500 in the TransPlan Study Area, [residents over a 20-year planning horizon] while addressing transportation issues and making changes that can contribute to improvements in the region's quality of life and economic vitality. As discussed under the "Participating Agencies, Geographic Area and Planning Period" section of this Chapter, the TransPlan Study Area is an area extending beyond the UGB and Metro Plan boundary that is used for transportation modeling purposes.

There is a great deal of flexibility in choosing how the region's transportation demand is met via supply decisions and demand management strategies. With the balanced and integrated combination of land use, transit, demand management, and bicycle strategies included in *TransPlan*, significant progress can be made away from the trends. Notably, while congestion will still increase significantly over existing conditions, *TransPlan's* proposed combination of strategies will help reduce future congestion by 48 percent over forecasted trends.

Compared to the future Trend Conditions, there will also be:

- ⇒ 8 percent less vehicle miles traveled (VMT) per capita,
- ⇒ 20.5 percent more trips under one mile in length,
- ⇒ 7 percent fewer drive alone trips,
- ⇒ 29 percent more non-auto trips, and
- ⇒ 11 percent less carbon monoxide emissions.

concepts indicated that TDM strategies can contribute to greater use of modes such as bicycling, walking, transit, and carpooling.

TransPlan focuses on voluntary demand management strategies, such as incentives, i.e., free or reduced-cost bus pass programs. In the future, the region may explore opportunities to establish market-based, user-pay programs to offset subsidization of the true cost of automobile use and other transportation services.

The region can maintain conformity with air quality standards over the next 20 years.

The computer model indicated that the region will be able to maintain conformity with existing national air quality standards through implementation of any of the alternative plan concepts. Despite traffic growth, the offsetting effects of less-polluting and more fuel-efficient new vehicles will cause a net decline in emissions, even under trend conditions. The attainment and maintenance of air quality standards is primarily due to improved auto emission technology, rather than reduced reliance on autos.

Participating Agencies, [and] Geographic Area and Planning Period

TransPlan represents a coordinated effort of public agencies and citizens. The local jurisdictions involved in regional transportation planning include the Lane Council of Governments (LCOG), the cities of Eugene and Springfield, Lane County, and Lane Transit District (LTD). Other agencies involved in the planning process include the Oregon Department of Transportation (ODOT), the Lane Regional Air Pollution Authority (LRAPA), Oregon Department of Land Conservation and Development (DLCD), Federal Highway Administration (FHWA), and the Federal Transit Agency (FTA).

The TransPlan study area is illustrated in Figure 1. As shown on Figure 1, the study area is an area extending beyond the UGB and Metro Plan boundary.

When TransPlan was updated in 2001, it was anticipated that the TransPlan Study Area's population would reach 296,500 in 2015. It is now anticipated that the TransPlan Study Area's population will not reach 296,500 until approximately 2027. Since the transportation modeling for the TransPlan Study Area was based on a projected population of 296,500, TransPlan guides regional and transportation system planning and development in the TransPlan Study Area until 2027. Accordingly, TransPlan's planning period has been updated to 2027. Additionally, the Regional Transportation Work Plan, adopted by the Land Conservation and Development Commission (LCDC) on October 16, 2008, required an adjustment to TransPlan's planning period to more accurately reflect the year that the plan's study area would hit the projected population and to bring TransPlan's planning period closer to the planning period of the planning period of the federally-required Regional Transportation Plan (RTP).

July 2002 Chapter 1, Page 5

Even though TransPlan's planning period is extended until 2027, TransPlan continues to contain some references to 2015. References to 2015 remain in TransPlan when the 2015 year is in conjunction with percentages reached using the Regional Travel Forecasting Model; this model predicts future human choices based on more than just projected population. References to 2015 also remain in TransPlan in terms of the LCDC-approved alternative performance measures (Order 01-LCDC-024); these references are found in Chapter 4 to TransPlan. The local governments intend to meet the 2015 alternative performance measure goals regardless of population. Further, because TransPlan was originally adopted to serve[s] as [both] the federally required RTP [Regional Transportation Plan for the Eugene Springfield area and as the Transportation Functional Plan for the Eugene Springfield Area General Plan (Metro Plan) in addition to the state-required regional transportation system plan, TransPlan includes references to a [, two planning horizons are referred to in the document 2015 and 2021. The 2015 planning horizon is used to be consistent with the 2015 Metro Plan planning horizon. In particular, forecasted regional land use allocations use Metro Plan's 2015 land uses as a basis. The 2015 planning horizon is used in conjunction with the Performance Measures contained in Chapter 4 that are a requirement of LCDC's Transportation Planning Rule. [A] 2021 planning [horizon] year [has been developed to meet] that met federal requirements for maintaining at least a 20 year financial constraint and air quality conformity determination]. While TransPlan no longer serves as the federally required RTP, references to the 2021 planning year remain throughout this document. Because there is no official land use allocation beyond 2015, the 2020 forecasts represent an extrapolation of 2015 population and employment, Revenue and Cost estimates used in TransPlan are for 2021.

TransPlan Legal Status and Adopted Sections

Local jurisdictions will adopt TransPlan as the region's transportation plan. The portions of TransPlan that will be adopted as Metro Plan policy amendments include goals, policies and 20-year fiscally constrained Capital Investment Action project lists (programmed and unprogrammed projects).

Under state law, *TransPlan* is a functional plan of the *Eugene-Springfield Metropolitan Area General Plan (Metro Plan)*. The *Metro Plan* is the official long-range general plan (public policy document) for the region comprised of the cities of Eugene and Springfield and metropolitan Lane County. The *Metro Plan* establishes the broad framework upon which Eugene, Springfield, and Lane County make coordinated land use decisions. As a functional plan, *TransPlan* must be consistent with the *Metro Plan*. *Metro Plan* amendments required for consistency will be adopted by the elected officials concurrent with the adoption of *TransPlan*.

See Appendix F: Metro Plan Text Amendments for a description of proposed amendments.

Transportation Demand Management Policies

TransPlan transportation demand management (TDM) policies direct the development and implementation of actions that encourage the use of modes other than single-occupant vehicles to meet daily travel needs. The TDM policies support changes in travel behavior to reduce traffic congestion and the need for additional road capacity and parking and to support desired patterns of development.

TDM Findings

TDM addresses federal ISTEA and state TPR requirements to reduce reliance on the automobile, thus helping to postpone the need for expensive capital improvements. The need for TDM stems from an increasing demand for and a constrained supply of road capacity, created by the combined effects of an accelerated rate of population growth (41% projected increase from 1995 to [2015] 2027) and increasing highway construction and maintenance costs; for example, the City of Eugene increased the Transportation systems development charges by a total of 15 percent to account for inflation from 1993-1996.

- 1. The Regional Travel Forecasting Model revealed that average daily traffic on most major streets is growing by 2-3 percent per year. Based on 1994 Commuter Pack Survey results, half of the local residents find roads are congested at various times of the day; and the vast majority finds roads are congested during morning and evening rush hours.
- 2. The COMSIS TDM Strategy Evaluation Model, used in August, 1997 to evaluate the impact of TDM strategies, found that vehicle miles traveled (VMT) and vehicle trips are reduced up to 3 percent by voluntary strategies (e.g., employer-paid bus pass program) and up to 10 percent by mandatory strategies (e.g., mandatory employer support); that requiring employers to increase the cost of employee parking is far more effective than reducing employee transit costs; and that a strong package of voluntary strategies has a greater impact on VMT and vehicle trips than a weak package of mandatory strategies.
- 3. Lane Transit District (LTD) system ridership has increased 53 percent since the first group pass program was implemented in 1987 with University of Oregon students and employees.
- 4. The OHP recognizes that TDM strategies can be implemented to reduce trips and impacts to major transportation facilities, such as freeway interchanges, postponing the need for investments in capacity-increasing projects.
- 5. The study, An Evaluation of Pricing Policies for Addressing Transportation Problems (ECONorthwest, July 1995), found that implementation of congestion pricing in the Eugene-Springfield area would be premature because the level of public acceptance is low and the costs of implementation are substantial; and that parking pricing is the only TDM pricing strategy that would be cost-effective during the 20-year planning period.

TransPlan July 2002

Chapter 3: Table 1a-Financially Constrained 20-Year Capital Investment Actions: Roadway Projects

	Geographic			Estimated	Estimated		
Name	Limits	Description	Jurisdiction	Cost	Length	Number	
Project (Category: New	Arterial Link o	or Interch	ange	<u>.</u>		
Status: Pr	ogrammed						
Jasper Road Extension	Main Street to Jasper Road	Construct 4-lane arterial; phasing to be determined; improve RR X-ing at Jasper Rd; at grade interim improvement; grade separation long-range improvement	Lane County	\$10,400,000	3.2	66 ·	
Terry Street	Royal Avenue to Roosevelt Boulevard	Construct new 2 to 3-lane urban-facility	Eugene	\$1,116,000	0.44	487	
West Eugene Parkway, (1A)	Seneca Road to Beltline Road	W 11th - Garfield: 4-lane new construction	ODOT	\$17,283,000	1.3	336	
		Status S	Sub-Total	\$28,799,000	0		
Status: Ur	programmed	•					
Centennial Boulevard	28th Street to 35th Street	Construct 3-lane urban	Springfield `	\$3,000,000	0.5	930	

Name	Geographic Limits	Description	Jurisdiction	Estimated Cost	Length	Number
Pioneer Parkway Extension	Harlow Road to Beltline	4-5 lane minor arterial	Springfield	\$8,500,000	1.	768
West Eugene (1B)	Garfield Street to Seneca Road	W 11th - Garfield: 4-lane new construction, continued	ODOT	\$34,231,000	1.333	7Parkway,
West Eugene Parkway (2A)	West 11 th Avenue to Beltline Road	Construct two lanes of future 4-lane roadway	ODOT .	\$30,496,000	2.56	338
West Eugene Parkway (2B)	West 11 th Avenue to Beltline Road	Construct remaining two lanes	ODOT	\$6,545,000	2.56	339

\$82,772,000

Project Category Sub-Total

\$111,571,000

	Geographic	_		Estimated	
Name	Limits	Description	Jurisdiction	Cost	Length Number

Project Category: Added Freeway Lanes or Major Interchange Improvements

Status: Programmed

Beltline Highway	Royal Avenue to Roesevelt Boulevard	Overcrossing at Royal, continue widening to 4 lanes south to railroad structure, construct Reservett extension from Bolltine to Danebo, full at grade signal controlled intersection of Beltline and Rossevett (ODOT: W. 11th N. city-limits stage 2)	ODOT	\$14,699,000		409
I-5	@ Beltline Highway	ROW Purchase	ODOT	\$1,250,000	-0	606
Delta/Beltline Interchange		Interim/safety improvements; replace/revise existing ramps; widen Delta Highway bridge to 5 lanes	Lane County	\$5,500,000	0	638
		Status Su	ıb-Total	\$21,449,000		
Status: Un	programmed	•				
I-5	@ Beltline Highway	Reconstruct Interchange and I-5, upgrade Beltline Road East to 5 lane urban facility, and construct I-5 bike and pedestrian bridge.	ODOT	\$53,300,000	0	606

	Geographic			Estimated	
Name	Limits	Description	Jurisdiction	Cost	Length Number

Project Category: Arterial Capacity Improvements

Status: Programmed

-Beltline Highway	@ -5	Safety improvements	ODOT	\$1,746,000	0-	607
Bloomberg Connector	McVay Highway to 30th Avenue	Modification of connection of McVay Highway to 30th Avenue	Lane County, ODOT	\$500,000	0.4	297
		Status Si	ub-Total	\$2,246,000		
Status: Unp	programmed		•		٠.	
42nd Street	@ Marcola Road	Traffic control improvements	Springfield	\$200,000	0	712
6th/7th Intersection- Improvement	Garfield Street to Washington/Jefferson Street	Provide improvements such— as additional turn lanes and— signal improvements; intersections include 6th/7th Avenues at: Carfield, Chambers; Washington/Jefferson— Stroot Bridge	ODOT, Eugene ¹	\$520,000	8	133
Beltline Highway	@ Coburg Road	Construct ramp and signal improvements	ODOT	\$500,000	0	622 -
Centennial Boulevard	@ 28th Street	Traffic control improvements	Springfield	\$200,000	0	924
Centennial Boulevard	@ 21st Street	Traffic control improvements	Springfield	\$200,000	0	927
Centennial Boulevard	Prescott Lane to Mill Road	Reconstruct section to 4-5 ·	Springfield	\$1,000,000	0.3	818
Eugene-Springfield Highway (SR-126)	@ Mohawk Boulevard Interchange	Add lanes on ramps	ODOT	\$250,000	0.68	821
Hariow Road	@ Pheasant Boulevard	Traffic control improvements	Springfield	\$200,000	0	744
rving Road @ NW Expressway	Gansborough entrance to Prairie Road	Construct overpass over NW Expressway and railroad. Signalize access on north side.	Lane County	\$2,000,000	0.3	530
Main Street	@ 48th Street	Traffic control improvements	Springfield	\$200,000	0	69

	Geographic		Estimated			
Name	Limits	Description	Jurisdiction	Cost	Length	Number
Project C	ategory: New	Collectors				_
Status: Unj	programmed	·				
19th Street	Yolanda Avenue to Hayden Bridge Road	Extend existing street as 2-lane collector	Springfield	\$891,000	0.33	703
30th Street	Main Street to Centennial Boulevard	New collector street	Springfield	\$904,500	0.67	915
36th Street	Yolanda Avenue to Marcola Road	Extend existing street as 2-lane collector per Local Street Plan.	Springfield	\$1,701,000	0.63	709
54th Street	Main Street to Daisy Street	New 2-lane collector	Springfield	\$756,000	0.28	87
79th Street	Main Street to Thurston Road	New 2 to 3-lane collector	Springfield	\$1,000,000	0.37	18
Avalon Street	Greenhill Road to Terry Street	-New-major collector	Eugene	\$810;000	0.3	-432
Cardinal Way	Game Farm Road to MDR north south connector	Upgrade 2 to 3 lane urban facility	Springfield	\$ 1,242,000	0.46	721-
Daisy Stroot Extension	46th Stroot to 48th Stroot	New 2 to 3 lane urban facility, traffic control improvements	Springfield	\$029,000	0.27	24 -
Future Collector A	Gilham to County Farm Road @ Locke Street	New neighborhood collector	Eugene	\$1,890,000	0.7	651
Future Collector C1	Linda Lane - Jasper Road Extension	New 2 to 3-lane urban collector	Springfield	\$1,350,000	0.5	33
Future Collector C2	Jasper Road - Mountaingate	New 2 to 3-lane urban collector	Springfield	\$3,510,000	1.3	36
Future Collector C3	Jasper Road Extension - East Natron	New 2 to 3-lane urban collector	Springfield	\$1,890,000	0.7	39
Future Collector C4	East-west in Mid-Natron site	New 2 to 3-lane urban collector	Springfield	\$1,620,000	0.6	42
Future Collector C5	Loop Rd in South Natron Site	New 2 to 3-lane urban collector	Springfield	\$2,700,000	1	45
Future Collector C6	Mt Vernon Road - Jasper Road Extension	New 2 to 3-lane urban collector	Springfield	\$2,700,000	1	48

Nome.	Geographic	Description	Tuwindiation	Estimated	T on att	Maraka
Name	Limits	Description	Jurisdiction	Cost	Length	Number
Future Collector C7	North-south in mid-Natron site	New 2 to 3-lane urban collector	Springfield	\$1,512,000	0.56	51
Future Collector E	Bailey Hill Road to Bertelsen Road	New major collector	Eugene	\$2,700,000	1	318
Future Collector F	Royal Avenue to Terry Street	New major collector	Eugene	\$1,890,000	0.7	429
Future Collector H	Future Collector G to Royal Avenue	New major collector	Eugene	\$1,350,000	0.5	435
Future Collector J	Awbrey Lane to Enid Road	New major collector	Eugene ·	\$2,160,000	0.8	441
Future Collector O	Barger Drive to Avalon Street	New neighborhood collector	Eugene	\$1,800,000	0.5	447
Future Collector P	Avalon Street to Future Collector F	New neighborhood collector	Eugene	\$4,500,000	1.11	449
Glacier Drive	55th Street to 48th Street	Develop new, 2-lane urban facility	Springfield	\$1,840,000	0.92	.57
Slenwood Beulevard Extension	I-5 to Laurel Hill Đrive	New collector	Eugene	\$2,565,000	0.95	254
Hyacinth-Street	Irvington Drive to Lynnbrook Drive	New neighborhood collector	Eugene	\$600,000	0,16	537-
Kinsrow Avenue	Centennial Boulevard to Garden Way	New neighborhood-collector	Eugene	\$800,000	0.2	659-
akeview/Parkview	Gilham Road-to County Farm Road	New-neighberhood-collector	- Eugene	\$1,755,000	0.65	644
egacy Street	Barger Drive to Avalen Street	New-major-collector	Eugene	\$800,000	0,2	- 445-
McKenzie-Gateway MDR Loop Collector	Within MDR site	New 2 to 3-lane collector into MDR site	Springfield	\$2,160,000	0.8	756
MDR Site	North-south within MDR site	Construct new 3-lane north-south collector	Springfield	\$1,440,000	0.4	762
Mountaingate Drive	-Main-Street to-South-68th- -Street-	Now 3 lane collector	Springfield	\$2,430,000	0.0	78-
/It Vernon Road	Jasper Road Extension to Mountaingate Drive	Extend existing street as 2-lane collector	Springfield	\$540,000	0.2	81
/ Street	31st Street to Marcola Road	New 2 to 3-lane collector	Springfield	\$1,755,000	0.65	77 7
/era Drive/Hayden Bridge Road	15th Street to 20th Street	New 2 to 3-lane urban collector	Springfield	\$918,000	0.34	780

	Geographic		•	Estimated	
Name	Limits	Description	Jurisdiction	Cost	Length Number

Project Category: Urban Standards

Status: Programmed

18th Avenue -	Bertelsen Road to Willow- Greek-Road	Upgrade to 2-lane urban facility	Eugene, Lane Gounty	\$1,065,0 00	-0.71	- 303 -
Ayres Road	- Delta Highway to Gilham Road	Upgrade to 2 to 3-lane urban- facility	Eugene	\$1,262,000	0:52	603 -
Bertelsen Road	18th Avenue to Bailey Hill Road	Upgrade to 2 to 3-lane urban facility	Eugene	\$1,035,000	0.6	315
-Coburg Road	Kinney Leep to Armitage— Park	Reconstruct to 3-lane-urban facility to UCB, turn lane @park entrance, rural	Lane County	\$2,380,000	- 1.19 -	625 -/
Delta Highway	Ayres Road to Boltline Road	Upgrade to 3 lane urban facility	Eugene	\$900,000	0.01	635
Dillard Road	43rd Street to Garnet Street	Upgrade to 2-lane urban facility	Eugene	\$450,000	0.34	233
Fox Hollow Road	Donald Street to UGB	Upgrade to 2-lane urban facility	Eugene, Lane County .	\$841,000	0.5	245
Carden Way	Sisters View Avenue to Centennial Boulevard	Upgrade to 2 to 3 lane urban	Eugene .	\$1,715,000	-0.75	-657
Goodpasture Island Road	Delta Highway to Happy Lane	Upgrade to 2-lane urban facility	Eugene	\$413,000	0.19	664
Greenhill-Road	North Boundary of Airport to Airport Road	Closing of existing read and realignment of east boundary of airport property	Lane County, Eugene	-\$3,000,000	2.06	186- -
Irvingten Road	River Road to Prairie Road	Upgrade te 2 to 3 lane urban- facility-	Lane County	\$2,880,000	-1.11	533
Prairie Road	Carel Lane-te-Irvingten Drive	Recenstruct to 3 lane urban	Lano County	\$825,000	0.35	472
Royal Avenue	Terry Street to Greenhill Road	Upgrade to 3-lane urban facility	Lane County, Eugene	\$2,680,000	1.01	481
Shelton-McMurphey	Lincoln St. to Pearl St.	Upgrade to urban facility	Eugene	\$1, 495,000	0:4	450
Seward St. Connection	Wayside to Manor	Upgrade to local urban standards	Springfield	\$40,000	0.25	787
Gateway/Harlow	Gateway/Harlow Intersection	Intersection improvements	Springfield	\$1,300,000	0.5	785
Gateway/Game Farm Rd. East	Gateway/Game Farm Rd. East intersection	Intersection improvements	Springfield	\$400,000	0.25	786
	•	Status Su	b-Total	\$22,681,000		

Name	Geographic Limits	Description	Jurisdiction	Estimated Cost	Length	Number
Status:	Unprogrammed	,		•		
28th Street	Main Street to Centennial Boulevard	Widen/provide sidewalks and bike lanes; provide intersection and signal improvements at Main Street	Springfield	\$1,050,000	0.7	909
31st Street	Hayden Bridge Road to U Street	Upgrade to 2 to 3-lane urban facility	Lane County	\$1,275,000	0.85	765
35th Street	Commercial Avenue to Olympic Street	Upgrade to 3-lane urban facility	Springfield	\$920,000	0.46	918
42nd Street	Marcola Road to Railroad Tracks	Reconstruct to 3-lane urban facility	Springfield	\$2,060,000	1.03	713
48th Street	Main Street to G Street	Upgrade to 2-lane urban facility	Springfield	\$720,000	0.48	3
52nd Street	G Street to Eugene-Springfield Highway (SR 126)	Upgrade to 2-lane urban facility	Springfield	\$300,000	0.2	6
69th Street	Main Street to Thurston Road	Widen on east side of roadway	Springfield .	\$840,000	0.56	15
Agate Street	30th Avenue to Black Oak Road	Upgrade to 2-lane urban facility	Eugene .	\$585,000	0.39	215
Aspen Street	West D Street to Centennial Boulevard	Reconstruct to 2 to 3-lane urban facility	Lane County, Springfield	\$750,000	0.5	809
Baldy View Lane	Deadmond Ferry Road to the end of dedicated right-of-way	Upgrade to urban standards	Springfield	\$420,000	0.28	715
Bethel Drive	Roosevelt Boulevard to Highway 99	Upgrade to 2-lane urban facility	Eugene	\$2,500,000	1,68	414
Sentennial Blvd:-	March Chase to 1-5	Upgrade to urban facility (north side)	Eugene	\$400,000	0.4-	- 697 -
Commercial Street	35th Street to 42nd Street	Upgrade to 3-lane urban facility	Springfield	\$1,620,000	0.81	933
County Farm Loop	North-to-South Section	Upgrade to 3-lane urban facility	Lane County, Eugene	\$825,000	0.55	631
County Farm Loop	West-to-East Section	Upgrade to 2-lane urban facility	Lane County, Eugene	\$795,000	0.53	632
Deadmond Ferry Road	Baldy View Lane to McKenzie River	Upgrade to urban standards	Springfield	\$1,095,000	0.73	724
Division Avenue	Division Place to River Avenue	Upgrade to 2 to 3-lane urban facility	Eugene	\$1,720,000	0.86	509
Elmira Road	-Bertelsen Road to	Upgrade to 2-lane urban	Eugene	\$1,815,000	1.21	420

E 13	~ h		99
п	чu	ıwa:	7 99

facility

Name	Geographic Limits	Description	Jurisdiction	Estimated Cost	Length	Number
G Street	48th Street to 52nd Street	Upgrade to 2-lane urban facility	Springfield	\$465,000	0.31	54
Came-Farm Road North	Coburg Road to 1-5	Upgrade to 2 to 3-lane urban facility	Eugene, Lane County	\$2,150,000	1:3	
Game Farm Road South	Game Farm Road East to Harlow Road	Upgrade to 2-lane urban facility	Lane County, Springfield	\$1,395,000	0.93	737
Gilham Road	Northornmost New Gollector to Ayres Road	Upgrade to 2-lane urban	Eugene	\$690,000	0.46	662-}
Greenhill Road	Barger Drive to West 11th Avenue	Upgrade to 2 to 3-lane urban facility	Larie County, Eugene	\$5,000,000	2.5	4 54 ·
Greenhill Road	Barger Drive to Airport Road	Rural widening and intersection modifications	Lane County	\$2,000,000	2	485
Hayden Bridge Road	Yolanda Avenue to Marcola Road	Reconstruct to 2-lane urban facility	Lane County	\$2,310,000	1.54	747
Hunsåker Lane / Beaver Street	Division Avenue to River Road	Upgrade to 2-lane urban facility	Lane County	\$1,710,000	1,14	527
Jeppesen Acres Road	Gilham Road to Providence Street	Upgrade to 2-lane urban facility	Eugene	\$525,000	0.35	670
Laura Street	Scotts Glen Drive to Harlow Road	Widen to 3-lane urban facility	Springfield	\$800,000	0.4	750
Maple Street	Roosevelt Boulevard to Elmira Road	Upgrade to 2-lane urban facility	Eugene	\$210,000	0.14	-469
Old Coburg Road	Game Farm Road to Chad Brive	Upgrade to 3-lane urban	Eugene	\$525,000	- 0:35 -	 680
River Avenue	River-Read to Division	Upgrade to 2 to 3-lane urban - -facility	Eugene	\$1,700,000	0.85	542
River-Read	Carthage Avenue to Beacon Brive	Widen to 3 lane urban- facility	Lane-Gounty	\$990,999	<u>9.38</u>	545-
S. 28th Street	Main Street to Millrace	Upgrade to 3-lane urban facility	Springfield	\$2,000,000	0.67	945
S. 32nd Stroot	Main Street to Railroad	Upgrade to 3-lane urban	Springfield		0.4	948
S. 42nd Stroot	Main Street to Jasper	Reconstruct to 2 to 3 lane urban facility; eurbs, sidewalks and blke lanes	ODOT	\$1,600,000		954

Name	Geographic Limits	Description	Jurisdiction	Estimated Cost	Length	Numbe
Project C	ategory: Stud	ly				
Status: Pro	grammed					
l-5-@-Beltline Study & Design	@-Interchange	Preject development work	- ODOT .	\$3,375,00	0 	606
	·	Status S	Sub-Total	\$3,375,000	·)	
	orogrammed Willamette River south	Community study of LE	ODOT			250
l-5 Interchange Study	to 30 th Avenue	Comprehensive study of I-5 interchanges	ODOT.	\$750,000		250
18th Avenue	Bertelsen Road to Agate Street	Corridor study to determine improvements	Eugene	\$250,000	4.71	118
Chambers Street	8th Avenue to 18th Avenue	Corridor Study to determine improvements	Eugene	\$250,000	8.0	136
Coburg Road	Crescent Avenue to Oakway Road	Access management/ safety-operational study	Eugene	\$100,000	2.24	619
Ferry Otreet Bridge	Oakway Road to Broadway	Long-Range Capacity Refinement Plan	Eugene		1.08	130
South-Bank-Street mprevements	Mill Street to Hilyard- Street	Develop-refinement plan for- street-system	Eugene, ODOT	\$250,000 -	1	- 178-
W 11th Avenue	Beltline Road to Chambers Street	Access Management, Safety, and Operational Study	Eugene	\$100,000	2.74	332
Willamette Street/Amazon Parkway/Patterson Street/Hllyard Street	13th Avenue to 33rd Avenue	Corridor study to determine Improvements	Eugene	\$250,000	5.55	187
vlain Street/ -lighway 126	I-5 to UGB	Access management plan	ODOT/Springfleld	\$100,000	6.0	838
Eugene-Springfield lwy.	I-5 to Main	Corridor Study	ODOT/Springfield	\$150,000	6.5	835
Main St. and 52nd St./Hwy 126 Int.	52nd to Main	Interchange Plans	ODOT/Springfield	\$100,000		96
Beltline	River Rd to Coburg Rd	Facility Plan Study	ODOT	\$500,000	3.46	555
		Status S	ub-Total	\$3,050,000		
	Duaiset C	ategory Sub-Tota	.1	\$6,425,000	n	

Chapter 3: Table 2 - Financially Constrained 20-Year Capital Investment Actions: Transit Projects

	•			-
	Geographic		 Estimated	•
Name	Limits	Description	 Cost	Number

Project Category: Buses and Bus Maintenance

Bus Purchases		New & replacement buses	\$41,155,000	1110, 1315
Expansion of Operating Base	Glenwood near Franklin Blvd	Expansion of existing operation and maintenance	\$5,000,000	-1320

Project Category Sub-Total

\$46,155,000

	Geographic		Estimated	ş:
Name	Limits	Description	Cost	Number

Project Category: Stops and Stations

Project Type: General Stops and Stations

9 Park and Ride Lots	To be determined	Park-and-Ride lots along major corridors	\$9,000,000	1105, 1305, 1345
Autzon-Station	Vicinity of Autzen Stadium	Transfer station and Park-and-Ride lot	\$1,000,000	1140
LCC Station Expansion	Lane Community College	Expand LCC Station	\$500,000	1125
Passenger Boarding Improvements	Various locations	Pads, Benches & Shelters	\$1,500,000	1130, 1330, 1355
11th & Beltline Station	Vicinity of 11th Ave	Transfer station, possibly Park-and-Ride lot	\$1,000,000—	1340- ^j
Gateway & Beltline Station	Vicinity of Gatoway-and-Beltline-Hwy	Transfer station, possibly Park and Rido let—	\$1,000,000	1350

Project Type Sub-Total \$14,000,000

Project Type: Stops and Stations in Nodal Development Areas

Passenger Boarding Improvements	Various locations	Pads, Benches & Shelters	\$1,500,000 11	30, 1330, 1355
Springfield Station	Downtown Springfield	New transit station	\$5,000,000	1135 -
Barger & Beltline Station	Vicinity of Barger Rd and Beltline Highway	Transfer station	\$1,000,000	· 1310
Churchill Station	Vicinity of 18th Avenue and Bailey Hill Road	Transfer station	\$1,000,000	1335
Coburg & Beltline Station	Vicinity of Coburg Rd and Beltline Highway	Transfer station	\$1,000,000	1120
Mohawk & Olympic Station	Vicinity of Mohawk Blvd and Olympic	Transfer station	\$1,000,000	1325

Project Type Sub-Total \$10,500,000

Project Category Sub-Total

\$24,500,000

Total Capital Projects: Transit System

\$170,655,000

Chapter 3: Table 3a-Financially Constrained 20-Year Capital Investment Actions: Bicycle Projects

Name	Geographic Limits	Description J	furisdiction	Estimated Cost	Length	Number
Project Cat	tegory: Multi-	Use Paths Wi	thout Ro	ad Pr <u>oj</u> ec	et	
Status: Prog	rammed		•			•
42nd Street Pathway	-Marcola Road to Railroad - -Tracks	Multi-Use Path	Springfield	\$615,000	 1.10	795
East Bank Trail	Owosso Bridge to- Greenway-Bridge	-Multi-Use Path	—Eugene	\$1,500,000	2.02	641
Fern Ridge Path #2	Terry Street to Green-Hill-		- Eugene	\$2,600,000	2. 01—	423
	-	Status Sub-Tota		\$4,715,000		
Status: Unpr	rogrammed					
5th Avenue	Garfield Street to Chambers Street	Route, Multi-Use Path	Eugene	\$36,000	0.21	127
6th Avenue Connector (WEP)	Garfield Street to McKinley Street	Multi-Use Path	ODOT	\$205,000	0.36	130
Avalon Street (A)	Candlelight Drive to Beltline Path	Multi-Use Path/Route	Eugene	\$74,500	0.36	403
Booth Kelly Road	28th Street to Weyerhauser Truck Road	Multi-Use Path	Springfield	\$245,000	2.14	921
By Gully Extension	Mill Street to 5th Street	Multi-Use Path	Springfield, Willamalane	\$80,000	0.11	812
Delta Ponds Path	East Bank Trail to Robin Hood Lane	Multi-Use Path and Bridge	Eugene	\$1,372,000 	1.06	637
Garden Way /- Knickerbocker Bridge — Connector	Canoe Canal to N. Bank-		Eugene -	\$205,000	0.14	660
-5 Path	Harlow Road to Chad	Multi-Use Path	Eugene	\$716,000	0.89	668
McKenzie River Path	42nd Street to 52nd Street	Multi-Use Path and Striped	d Springfield	\$2,620,000	1.55	. 753
Millrace Path (Eug.) (C)	Moss Street to Rail underpass	Multi-Use Path	Eugene	\$933,000	0.51	169
Millrace Path (Spr.)	28th Street to 32nd Street	Multi-Use Path	Springfield	\$150,000	0.40	859

Name	Geographic Limits	Description	Jurisdiction	Estimated Cost	Length	Number
Millrace Path (Spr.)	S. 2nd Street to S. 28th Street	Multi-Use Path	Springfield	\$2,340,000	1.60	840
Oakmont Park	Oakway Road to Coburg Road	Route, Multi-Use Path	Eugene	\$67,000	0.27	678
Q Street Channel	Centennial Loop to Garden Way Path	Multi-Use Path	Eugene	\$565,200	1.42	682
Spring Boulevard (B)	29th Avenue to 30th Avenue	Multi-Use Path	Eugene	\$205,000	0.22	281
Valley River Connector (B)	Valley River Way to North Bank Trail	Multi-Use Path	Eugene	\$102,000	0.12	692
Westmoreland Park Path	Fillmore Street to Taylor Street	Multi-Use Path	Eugene	\$102,000	0.41	181

\$10,017,700

Project Category Sub-Total

\$14,732,700

Name	Geographic Limits	Description	Jurisdiction E	stimated Cost	Length	Numbe
Project Ca	tegory: On-Str	eet Lanes or	Routes With	Road	Projec	et
Status: Prog	grammed					
11th Avenue	Terry Street to Danebo——Avenue	-Striped-Lane	—ODOT	\$0	0.49	398
18th Avenue	-Bertelsen Road-to Willow- Creek Road	Striped Lane	Eugene, Lane- County	\$0	0.85	303
Ayres Road	—Delta Highway to Gilham— —Road	Striped Lane	Eugene	\$0	0.52	603
Beaver Street Arterial	Hunsaker Lane to Wilkes Drive	Striped Lane	Lane County	\$0	0.92	503
Bertelsen Road	18th Avenue to Bailey Hill Road	Striped Lane	Eugene	\$0	0.60	315
Coburg Road	—Kinney Loop to Armitage — —Bridge	-Striped-Lane/Shoulder-	Lane-County	. \$0	0.87	625
Delta Highway	-Ayres Road to Green	-Striped-Lane	Eugene	\$0	0.68	635
Dillard Road	43rd Street to Garnet Street	Striped Lane	Eugene	\$0	0.39	233
Division Avenue	Delta Highway to Beaver Street (new frontage road)	Striped Lane	Lane County	\$0	0.47	512
Fox Hollow Road	Donald Street to Cline Road	Striped Lane	Eugene, Lane County	\$0	0.50	245
Goodpasture Island	Delta Highway to Happy Lane	Striped Lane	Eugene	\$0	0.33	664
vington Road	River Road to Prairie Road	-Striped Lane	Lane County	\$0	1.44	532
Prairie Road -	Carol Lane to Irvington Drive	-Striped Lane	Lane County	\$0	 0.38	472
Roosevelt Boulevard	Beltline Road to Danebo Avenue	-Striped Lane	ODOT	\$0	0.24	478
Royal Avenue.	Terry Street to Greenhill Road	Striped Lane	Lane County, Eugene	\$0	1.01	481
Vest Eugene Parkway (1A)	Seneca Road to Beltline Road	Striped Lane	ODOT	\$0	1.65	336

Name	Geographic Limits	Description	Jurisdiction	Estimated Cost	Length	Number
Status: Unp	rogrammed					
28th Street	Main Street to Centennial Boulevard	Striped Lane	Springfield	\$0	0.70	909
31st Street	Hayden Bridge to U Street	Striped Lane	Lane County	\$0	0.57	765
35th Street	Commercial Avenue to Olympic Street	Striped Lane	Springfield	. \$0	0.57	918
51st/52nd Street	Main Street to High Banks Road	Route, Striped Lane	Springfield	\$0	1.20	6
69th Street	Main Street to Thurston Road	Striped Lane	Springfield	\$0	0.55	15
Aspen Street	West D Street to Menlo Loop	Striped Lane	Lane County, Springfield	\$0	0.58	809
Beltline Road East	Gateway Street to Game Farm Road	Striped Lane	ODOT	\$0	0.70	718
Bethel Drive	Roosevelt Boulevard to Highway 99	Striped Lane or Route	Eugene	\$0	1.69	414
Commercial Street	35th Street to 42nd Street	Striped Lane	Springfield	\$0	0.70	. 933
County Farm Loop	West-to-East section	Striped Lane	Lane County, Eugene	\$0	0.56	632
County Farm Loop	North-to-South section	Striped lane	Lane County, Eugene	\$0	0.53	631
Daisy Street	46th Street to 48th Street	Striped Lane	Springfield	\$0	0.06	24
Elmira Road	Bertelsen Road to Highway 99	-Route	Eugene-	\$0	1,21	420
Future Collector H	Future Collector G to Royal Avenue	Striped Lane or Route	Еидепе	\$0	0.47	435
Future Collector O	Barger Drive to Future Collector G	Striped Lane or Route	Еидепе	<u></u> \$0	0.49	447
Game Farm Road North	I-5 to Crescent Avenue	Striped Lane	Lane County	\$0 · .	1.01	606
Game Farm-Road	Coburg Road to Crescent— Avenue	Striped Lane	Lane County	\$0	1,30	654
Game Farm Road South	Beltline Road to Harlow Road	Striped Lane	Lane County, Springfield	\$0	0.90	737
Gilham Road	Honeywood Street To Torr Avenue	Striped Lane or Route	Eugene	\$0	1.03	662
Glenwood Boulevard	Judkins to Glennwood Drive	Striped Lane	Springfield	\$0	0.42	827

Name	Geographic Limits	Description	Jurisdiction	Estimated Cost	Length	Number
Greenhill Road	Barger Drive to W. 11th Avenue	Striped Lane	Lane County, Eugene	\$0	2.74	454
Hayden Bridge Road	Yolanda Avenue to Marcola Road	Striped Lane	Lane County	\$0	1.30	747
Hayden Bridge Road	-Yolanda Avenue to	-Striped Lane	Lane-County	. \$0		796
Hunsaker Lane / Beaver Street	Division Avenue to River Road	Striped Lane	Lane County	\$0	1.11	527
Jasper Road (B)	Mt. Vernon Road to UGB South	Striped Lane	ODOT	\$0	2.20	63
Lakeview/Parkview	Gilham Road to County Farm Road	Striped Lane or Route	Eugene	\$0	0.79	644
Laura Street	Scotts Glen Drive to Harlow Road	Striped Lane	Springfield	\$0	0.40	750
Maple-Street	Elmira Avenue to Rocsevelt-Boulevard	Route	Eugene	\$0	0.15	469
Old Coburg Road	Game Farm Road to Chad Drive	Striped Lane or Route	Eugene	\$0	· 0.34	680
River Avenue	River Road to Division Avenue	Striped Lane	Eugene	\$0	0.85	542
S. 28th Street	Main Street to Millrace	Striped Lane	Springfield	\$0	0.51	945
S. 32nd Street	-Main Street to Railroad-	Striped Lane	Springfield	\$0	0.39	948
S. 42nd-Street	-Main Street to Jasper-	Striped Lane	—ODOT——	\$0	0.80	954
Van Duyn Road	Western Drive to Harlow Road	Route	Eugene	\$0	0.25	696
		· · · · · · · · · · · · · · · · · · ·	County			_
Weyerhauser Haul Road	48th Street to 57th Street	Striped Lane	Springfield	- \$0	0.91	57
Wilkes Drive	River Road to River Loop 1	Striped Lane	Lane County	\$0	0.99	554
West Eugene Parkway (1B)	Highway 99 to Seneca Rd	Striped Lane	ODOT	·\$0	0.64	337
West Eugene Parkway (2A)	West 11 th to Beltline	Striped Lane	ODOT	\$0	2.38	338

\$0

Project Category Sub-Total

\$0

Name	Geographic Limits	Description	Jurisdiction	Estimated Cost	Length	Number
Project Ca	tegory: On-Sti	reet Lanes o	r Routes	Without R	oad Pi	roject
Status: Prog	grammed					
14th Street	S. A Street to G Street	Striped Lane	Springfield -	\$0	0.55	- 803
28th Street	Centennial Boulevard to Olympic Street	Striped Lane	Springfield	\$0	0.26	912
58th Street	High Banks Road to Thurston Road	-Striped-Lane	Springfield		0.17	
7th Avenue	Bailey Hill Road to McKinley Street	Striped Lane or Route	Eugene	\$0	0.90	306
Bailey Hill Road	5th Avenue to W. 11th Avenue	Striped Lane	Eugene	\$0	0.27	309
Centennial Boulevard	5th Street to 28th Street	Striped Lane	Springfield.	\$0	1.63-	815
McKinley Street	5th Avenue to 7th Avenue	Route	Eugene	\$0	0.19	163
Mohawk-Boulevard	G Street to Marcola Road	Striped Lane	Springfield	\$0	0.96	8 43
Roosevelt Boulevard	—Danebo Avenue to Terry — —Street	-Striped Lane	Eugene			478
	· .	Status Sub-To	tal	\$0		
Status: Unpi	rogrammed	•				
10th Avenue	Lincoln Street to High Street	Striped Lane	Eugene	. \$0	0.45	103
11th Avenue	Chambers Street to Lincoln Street	Striped Lane	Eugene	\$30,000	1.04	106
13th Avenue	Chambers Street to Lawrence Street	Striped Lane	Eugene	\$30,000	0.96	109
18th Avenue	-Alder-Street to Agate Street	Striped Lane	Eugene	\$0	0.73	115
1st Avenue	Bertelsen Road to Seneca Road	Striped Lane or Route	Eugene	\$0	1.12	491
21st Street	-Main-Street to Olympic -Street	Striped Lane	-Springfield	\$0	0.92	906
24th Avenue	Chambers Street to Jefferson Street	Striped Lane or Route	Eugene	\$60,000	0.82	121
28th Avenue	-Friendly-Street to Tyler- -Street	Striped Lane	Eugene	\$0	0.70	203

Name	Geographic Limits	Description	Jurisdiction	Estimated Cost	Length	Number
29th Avenue	Pearl Street to Portland Street	Striped Lane	Eugene	\$90,000	0.15	206
2nd Avenue	Polk Street to Van Buren Street	Route	Eugene	· \$0	0.25	124
30th Avenue / Amazon Parkway	Agate Street to 29th Avenue	Striped Lane	Eugene	\$528,000	0.91	209
33rd Avenue	Willamette Street to Hilyard Street	Striped Lane or Route	Eugene	\$0	0.55	212
3rd/4th Connector	Lincoln Street to High	Striped Lane or Route	Eugene	\$0	0.43	180
42nd Street	Marcola Road to Railroad Tracks	Striped Lane	Springfield	\$0	1.10	713
5th Street	Centennial Boulevard to G Street	Striped Lane	Springfield	\$0	0.35	806
66th Street	Main Street to Thurston Road	Striped Lane	Springfield	\$0	0.55	12
Augusta Street	I-5 Ramp to Floral Hill Drive	Striped Lane or Route	Eugene	\$0	0.98	218
Candlelight Drive / Danebo Avenue	Barger Avenue to Royal Avenue	Route	Eugene	\$0	1.01	417
Centennial- Boulevard @ 1-5 Boulevard Overpass	Centennial———————————————————————————————————	—Add-sidewalk to bridge ≀ —Eugene, —guardrail, striped lane	and-ODOT,———————————————————————————————————	\$50,000	0,00	610
Chambers Street	24th Avenue to 28th Avenue	Striped Lane	Eugene	\$0	0.42	224
Clinton Drive / Debrick Road	Cal Young Road to Willagillespie Road	Route	Eugene	\$0	0.51	616
Dillard Road	Garnet Street to UGB	Striped Lane	Eugene	\$570,000	1.83	234
Donald Street	39th Avenue to Fox Hollow Road	Route	Eugene	\$0	0.62	236
East/West Amazon-	Hilyard-Street to Fox- Hollow-Road/Dillard-Road	Striped Lane	Eugene		1.08	239
Emerald Street/29th Avenue	24th Avenue to Laurelwood Golf Course and University Street	Route	Eugene	\$0	0.82	242
Franklin Boulevard	Glenwood Boulevard to Springfield Bridges	Striped Lane	Eugene, ODOT	\$264,000	0.54	824
Friendly Street	18th Avenue to 28th Avenue	Striped Lane or Route	Eugene	\$40,000	0.98	251

Geographic			Estimated			
Limits	Description	Jurisdiction	Cost	Length	Number	
Beltline to Deadmond Ferry Road	Striped Lane .	Springfield		0.12	738	
Roosevelt Boulevard to 14th Avenue	Striped Lane	Eugene .	\$132,000	1.29	145	
Jessen Drive to Barger Drive	Route	Eugene	\$0	0.50	451	
Barger Drive to Airport Road	Shoulder	Lane County	\$209,000	1.47	457	
Crow Road to W. 11th Avenue	Striped Lane/Shoulder	Lane County	\$38,000	0.26	453	
Silver Lane to Howard Avenue	Striped Lane or Route	Lane County	\$0	0.16	515	
3rd Avenue to 5th Avenue	Striped Lane or Route	Eugene	. \$0	0.25	185	
N. Park Avenue to W. Bank Trail	Route	Lane County	\$0	1.09	518	
N. Park Avenue to River Road	Striped Lane or Route	Lane County	\$144,000	0.75	521	
River Road to N. Park Avenue	Striped Lane or Route	Lane County	\$0	0.96	524	
67th Street to 70th Street	Route	Springfield	\$0	0.30	99	
Centennial Boulevard to the East	Route .	Eugene	\$0	0.30	672	
Maxwell Road to Northwest Expressway	Striped Lane or Route	Lane County	\$171,000	0.91	536	
5th Avenue to 18th Avenue	Route, Striped Lane	Eugene	\$ 0	1.14	160	
Springfield-Bridges to East UGB	Striped Lane	ODOT, Springfield	. \$0	8.50	830	
I-5 to 30th Avenue	Striped Lane	ODOT	\$114,000	0.71	834	
10th to 15th Avenue	Route	Eugene	\$400,000	0.38	166	
S. A Street to Fairview Drive	Striped Lane	Springfield	\$0	0.99	837	
Norkenzie Road to Norwood Street	Route	Eugene	\$0	0.51	674	
1st Avenue to Fern Ridge Path	Striped Lane or Route	Eugene	\$75,000	1,16	172	
Main Street to Commercial Street	Striped Lane or Route	Springfield	\$100,000	0.30	939	
	Beltline to Deadmond—Ferry Road Roosevelt Boulevard to 14th Avenue Jessen Drive to Barger Drive Barger Drive to Airport Road Crow Road to W. 11th Avenue Silver Lane to Howard Avenue 3rd Avenue to 5th Avenue N. Park Avenue to W. Bank Trail N. Park Avenue to River Road River Road to N. Park Avenue 67th Street to 70th Street Centennial Boulevard to the East Maxwell Road to Northwest Expressway 5th Avenue to 18th Avenue Springfield Bridges to—East UGB- I-5 to 30th Avenue 10th to 15th Avenue S. A Street to Fairview Drive Norkenzie Road to Norwood Street 1st Avenue to Fern Ridge Path Main Street to Commercial	Beltline to Deadmond—Ferry-Road Roosevelt Boulevard to 14th Avenue Jessen Drive to Barger Drive Barger Drive to Airport Road Crow Road to W. 11th Avenue Silver Lane to Howard Avenue Silver Lane to Howard Avenue Striped Lane or Route N. Park Avenue to W. Bank Trail N. Park Avenue to River Road River Road to N. Park Avenue G7th Street to 70th Street Centennial Boulevard to the East Maxwell Road to Northwest Expressway Striped Lane or Route Route Centennial Boulevard to the East Maxwell Road to Northwest Expressway Striped Lane or Route Striped Lane or Route Route Route Striped Lane or Route Striped Lane Route Striped Lane Route Striped Lane Striped Lane Route Striped Lane Route Striped Lane Striped Lane Route Striped Lane Route Striped Lane Striped Lane Route Striped Lane Striped Lane	Limits Description Jurisdiction	Limits Description Jurisdiction Cost	Beltiline to Deadmond	

Name	Geographic Limits	Description	Jurisdiction	Estimated Cost	Length	Number
N. Park Avenue	Maxwell Road to Horn Lane	Striped Lane or Route	Lane County	\$190,000	1.02	539
Nugget,15th,17th,19th in Glenwood		Route	Springfield	\$0	1.58	845
Oakmont Way	Oakway Road to Coburg Road	Striped Lane or Route	Eugene	\$0	0.30	676
Olympic Street (A)	21st Street to Mohawk Boulevard	Striped Lane	Springfield	\$ 0	0.26	942
Polk Street	6th Avenue to 24th Avenue	Striped Lane	Eugene	\$400,000	1.39	175
Petate Hill Summit- Route (in future subdivision)	Length of Potate Hill route	Route	Springfield	\$0	———1. 52 —	84
Prairie Road	Maxwell Road to Highway 99	Striped Lane	Eugene	\$58,000	0.15	495
Rainbow Drive	West "D" Street to Centennial Boulevard	Striped Lane	Springfield	\$0	0.55	848
S. 67th Street	Ivy Street to Main Street	Striped Lane or Route	Springfield	\$42,000	0.30	92
S. 70th Street	Main Street to Ivy Street	Striped Lane	Springfield	\$115,000	0.60	94
Seavey Loop Road / Franklin Boulevard	Coast Fork of Willamette River to 1-5	Route or Shoulder	Lane County	\$0	2:44	957
Seneca Road	W.11th Avenue to 7th Place	Striped Lane	Eugene	\$0°	0.27	324
Silver Lane	Grove Street to River Road	Stripéd Lane	Eugene	\$0	0.89	548
Spring Boulevard (A)	Fairmount Boulevard to 29th Avenue	Route	Eugene	\$0	1.07	278
Springfield Bridges	Franklin Boulevard to Mill Street	Striped Lane	ODOT	\$0	0.68	857
Summit Street	Fairmount Boulevard to Floral Hill Drive	Route	Eugene	. \$0	0.31	287
Tandy Turn / Lariat Meadows	Coburg Road to Oakway Road	Route	Eugene	\$0	0.48	686
Thurston Road	Billings Road to Highway 126	Route or Shoulder	Lane County	\$0	1 .61	96
Torr Avenue	Gilham Road to Locke Road	Striped Lane or Route	Eugene	\$0	0.66	688
Tyler Street	24th Avenue to 28th Avenue	Route .	Eugene	\$0	0.37	290

Name	Geographic Limits	Description ·	Jurisdiction	Estimated Cost	Length	Number
Valley River Way (A)	Valley River Drive to Valley River Connector	Striped Lane	Eugene	\$200,000	0.23	694
Van Duyn Road / Bogart Road	Western Drive to Willakenzie Road	Route	Eugene	\$0	0.61	698
Walnut Avenue	15th Avenue to Fairmont Boulevard	Route	Eugene	\$0	0.36	295
Weyerhaeuser-Haul — Road	—Booth Kelly Road to Main- —Street	Striped Lane	Springfield	\$0	0.46	
Willamette Street	18th Avenue to 32nd Avenue	Striped Lane	Eugene	\$396,000	1.30	296
Willamette Street	-11th Avenue to 18th -Avenue	-Striped Lane	Eugene	\$0	0,76	184
Yolanda Avenue	31st Street to Hayden Bridge Road	Striped Lane	Springfield	\$0	0.80	784

\$4,455,500

Project Category Sub-Total

\$4,455,500

Total Capital Projects: Bicycle Projects

\$19,188,200

Part Five: Parking Management Plan

This plan discusses Capital Investment Actions and presents Planning and Program Actions related to parking management that meet the parking requirements of the TPR, while maintaining a parking supply that supports the economic health of the community. Parking management needs to be looked at regionally, while providing jurisdictional flexibility.

Parking management strategies are an important part of an integrated set of implementation actions that support nodal development, system improvements, and demand management. A vast supply of free and subsidized parking can encourage automobile use over transit use. A limited, rather than abundant supply of parking can encourage use of non-auto modes, especially transit. There is also a direct relationship between the price of parking and the use of public transit.

Parking management strategies address both the supply and demand for vehicle parking. They contribute to balancing travel demand with the region among the various modes of transportation available. Parking management strategies are effective in increasing the use of alternative modes, especially when combined with other TDM strategies. Supportive TDM programs include carpool/vanpool programs, preferential parking and reserved spaces for carpooling, and parking pricing.

TPR Requirements for Parking Space Reduction

The TPR requires a parking plan that achieves a 10 percent reduction in the number of parking spaces per capita in the metropolitan area over the 20-year planning period. For the Eugene-Springfield region, the TPR reduction goal is .514. If the level of parking density (spaces per developed acre) remains constant and land development and population forecasts are accurate, then the level of parking spaces per capita will be reduced by more than the 10 percent reduction required by the TPR.

Estimated Parking Supply 1995 to [2015] 2027

	1773				THOUS LOCAL TERM COURT			
Zone/Plan Designation	Total Spaces	Spaces Per Capita	Total Spaces	Spaces Per Capita	Total Spaces	Spaces Per Capita		
Commercial	51,259	.229	57,865	.194	61,618	.207		
Industrial	27,622	.124	30,200	.101	33,205	.111		
Institutional	48,692	.218	49,067	.165	58,534	.196		
Total	127,573	.571	137,132	.460	153,357	.514		

Capital Investment Actions

Capital Investment Actions that support non-auto modes have an indirect impact on parking needs by lowering the demand for spaces in higher density areas. For example, Park-and-Ride facilities can contribute to lowering the demand for parking in downtown areas. Transit Capital Investment Actions call for the establishment of Park-and-Ride facilities throughout the Eugene-Springfield area.

TransPlan July 2002
Chapter 3, Page 97

Part Two: Projected Plan Performance

The combination of land use, transportation demand management (TDM), and transportation system improvement (TSI) programs and capital investments included in *TransPlan* is the result of a comprehensive evaluation of alternative scenarios. This technical analysis provided a process to determine the relative significance of alternative scenarios and the desirability of one scenario over another.

The main focus of reviewing the performance of the plan is to assess how the proposed investments and actions are either:

- Improving existing conditions, or
- 2) Avoiding undesirable conditions that would be present without the planned investments and actions.

Table 6 shows data for existing conditions and projections for two future scenarios:

- Existing Conditions 1995, shows system performance as of 1995.
- The first future scenario, [2015] 2027 Trends, shows system performance for 1995 conditions extended into the year [2015] 2027. This scenario shows projections of what is expected to happen by [2015] 2027 under business as usual trends.
- The second future scenario, [2015] 2027 Financially Constrained TransPlan, shows projected draft TransPlan performance for the year [2015] 2027 under conditions of financial constraint. Like the second scenario, it assumes implementation of land use and TDM strategies. Transit, bicycle, and roadway capital actions are limited to financial resources expected to be available to the region as discussed in Chapter 3. Capital actions identified as Future in Chapter 3 are not included in this scenario.

For each future scenario presented in Table 6, the amount for each performance measure is listed along with the percentage change in that performance measure from 1995 conditions. In the descriptions of performance measures that follow, except where explicitly noted, comparisons are drawn between 1995 Existing Conditions and the [2015] 2027 Financially Constrained TransPlan. Changes to performance measures resulting from the West Eugene Parkway-related amendment to TransPlan are presented in this chapter in legislative format.

In general, implementation of the [2015] 2027 Financially Constrained TransPlan is projected to serve the region's future travel needs for people and goods, while turning the transportation system and the service it provides in a more desirable direction than existing trends. The proposed plan reflects a set of tradeoffs among the communities' goals and objectives. A comprehensive set of transportation system performance measures provides the framework for a meaningful comparison of the scenarios.

	1)] - ;				
	·		1995 Existing Conditions	20[5] Trends 27		27 2015 Financially Constraine TransPlan Scenario (*)	
Category	Key	Description		Amount	% Change from 1995	Amouné	% Change from 1995
Demographics		Population (TransPlan Study Area)	209,800	296,500	41.3%	296,500	41.39
	PM1	Employment (TransPlan Study Area)	106,900	153,000	43.1%	153,000	43.19
	PMT	Congested Miles of travel (percent of total VMT)	2.8%	10.6%	283.3%	5.0%	80.89
Congestion	PM2	Roadway Congestion Index	0.78	1.40	79.5%		
Congestion	РМЗ	Network Vehicle Hours of Delay (Daily)	9,818	28,407	189.3%	96%	23.1.9
						18,924	92.79
-	PM4	% Transit Mode Share on Congested Corridors (*)	5.8%	0.000.015		10.0%	72.49
,	РМ5а	Internal VMT (no commercial vehicles)	2,305,779	3,508,913	52%	3,232,977	409
Vehicle Miles Traveled and Trip Length	PM5b	Internal VMT/Capita	10.99	11.83	8%	10.90	-
and mp Length	РМ6	Average Trip Length (miles)	3.7	3.9	6%	3.6	
•	PM7	% Person Trips Under 1 Mile	14.5%	13.2%	-9%		
Mode Shares - All	DMSo	<u> </u>	8.93%	7.000	4.4.0/	15.9%	9.69
Trips	PM8a	Walk	8.93%	7.92%	-11%	9,52%	6.69
	РМ85	Bike	3.68%	3.32%	-10%	3.64%	-1.1%
	РМ8с	Transit	1.83%	1.95%	7%	0.700	40.00
	PM8d	Shared Ride (2 or more)	42.04%	44.30%	5%	2.73% 44.53%	49.29 5.99
•	PM8e	Drive Alone	43.52%	42.52%	-2%	44.55%	
•						39.57%	-9.19
	PM8f	% Non-Auto Trips	14.43%	13.18%	-9%	17.00%	17.89
	PM8g PM9	Person Trips per Auto Trip	1.59	1.61 19.1	-3%	1.7	7.29
Environmental	I M S	Average Fuel Efficiency (VMT/Gal.)		19.1	-3 %	19.2	-2.59
	PM10	CO Emissions (Weekday Tons)	124.4	125.3	1%	111.1	-10.79
	PM11	Acres of zoned nodal development				2,000	
Land Use	PM12 PM13	% of dwelling units built in nodes % of New "Total" Employment in Nodes				23.30% 45%	
	PM14	% of Roadway Miles with Sidewalks	58%.	68%	18%	70%	
	PM 15	Ratio of Bikeway to Arterial and Collector Miles (PM24)	44%	46%	5%		20.99
_			85%	0.00/	0.00	81%	<u>85.19</u>
•		% of Roadways in Fair or Better Condition % of Households W ithin 1/4 Mile of a Transit Stop	92%	80% 92%	-6% 0%	80% 92%	-5.99 0.09
		Transit Service Hours per Capita	1,29	1,69	31%	1.99	54.3
		% Households with Access to 10-minute Transit Service	23%	23%	0%	88%	281.8
System Characteristics		% Employment with Access to 10-minute Transit Service	52%	52%	0%	91%	75.0
•	PM 21	Bikeway Miles	126.6	135.9	7%	257.8	103.6
	PM22	Priority Bikeway Miles					
	PM 23	Arterial and Collector Miles	325.6	331.8	2%	75.3	
			290.5	296.7	2%	355.8	9.3
	PM24	Arterial and Collector Miles (excluding fwys)	20.5	200.1	£ 70	319.6	10.0

⁽¹⁾ Note - these scenarios factor in the 10 percent vehicle trip rate reduction allowed in the Transportation Planning Rule amendments for mixed-use pedestrian friendly areas. This reduction has been applied to nodal development areas identified in the Draft TransPlan.

⁽²⁾ Note - Measures in bold Italics are the TPR alternative performance measures approved by LCDC.

uncongested. The objective is to avoid area-wide congestion represented by values of 1 or greater. A lower index value relative to the trend indicates that the plan will have a positive impact on managing congestion. The Financially Constrained *TransPlan* RCI of . 96 is less than 1 and thus indicates that while congestion might occur at peak traffic times, on average, congestion would remain relatively low on freeways and arterials. In comparison, the region's [2015] 2027 RCI is below Portland's 1994 value of 1.11.

PM 3: Daily Vehicle Hours of Delay

Daily vehicle hours of delay provides another measure of the level of congestion. Very similar to congested miles of travel, it is expected to increase significantly in the future. However, as expressed earlier, while congestion will increase over existing conditions, the investments proposed in the Financially Constrained *TransPlan* minimize the increase in vehicle hours of delay over what would be experienced under trend conditions. While Daily Vehicle Hours of Delay is expected to increase by 115 percent over 1995 conditions, this is approximately two thirds of what is expected under trend conditions.

PM 4: % Transit Mode share on Congested Corridors

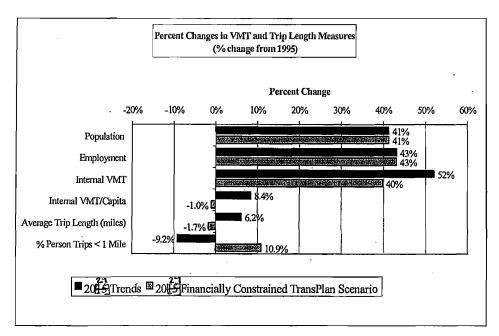
The % Transit Mode Share on Congested corridors is the ratio of transit person trips to total person trips on congested facilities during PM peak hour. An increase in this measure is a direct indication of reduced reliance on the automobile. Increasing transit mode share on the congested corridors by 72 percent over the 1995 base is a significant shift in reliance on the automobile.

Vehicle Miles Traveled and Trip Length Measures

PM 5: Daily Vehicle Miles of Travel Per Capita

PM 5a is a measure of the total daily VMT by trips made within the metropolitan area by area residents (internal trips) and PM 5b presents VMT divided by the region's population. Under the Financially Constrained *TransPlan*, VMT per capita decreases slightly showing no increase over the 20-year period. The Transportation Planning Rule (TPR) seeks no increase in VMT per capita over ten years and a 5 percent reduction over 20 years.

Reasons for not meeting this VMT reduction target include a high proportion of growth in the outlying parts of the urban growth boundary (UGB), and few and small contiguous areas of higher density. Growth in outlying parts of the UGB has the effect of increasing average trip lengths in these areas. Limited areas of higher density limits the effectiveness of transit and alternative mode strategies. The region's model estimates that trips to and from these growth areas are 21 percent longer than the regional average trip length.



Amendments to the TPR require areas not meeting the VMT reduction target to seek approval from the Land Conservation and Development Commission (LCDC) for the use of alternative measures in demonstrating reduced reliance on the automobile. This process is discussed further in Part Three: TPR Alternate Performance Measures of this chapter..

PM 6 and PM7: Average Trip Length and Percentage of Person Trips Under 1 Mile

Shorter trip distance is one factor that contributes to making the use of alternative modes more attractive. As presented in Table 6, trip length reflects the average distance for trips taken within the region by all modes and does not include trips made through the region. The objective is to reduce average trip length. Percentage of person trips under 1 mile provides a measure of the plan's specific impact on short trips. The objective here is to increase the percentage of trips under 1 mile.

Average trip length is projected to decrease slightly from 3.7 miles to 3.6 miles under the Financially Constrained *TransPlan*. As discussed under PM 5, an explanation for why this change is not greater lies in the fact that a large amount of growth over the planning period that is taking place on the edges of existing development in the region.

The percentage of trips under 1 mile is expected to increase to 16.1 percent. This reflects the impact of the plan's proposed nodal development strategy.

Mode Choice Measures

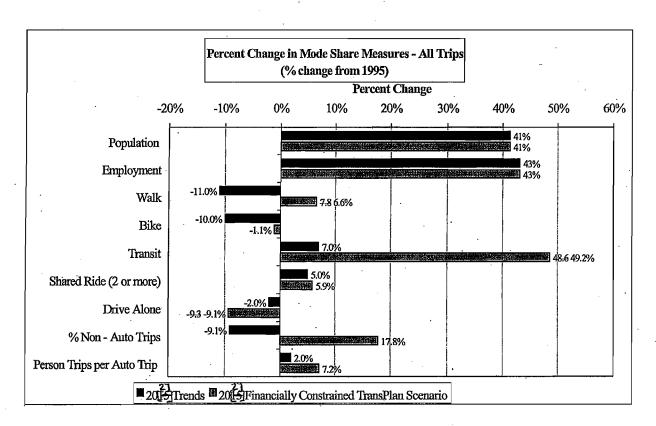
PM8: Mode Shares (All Trips)

This measure shows the relative share of the region's trips taken by each mode of transportation. The objective is to reduce drive-alone auto trips while increasing the number of trips taken by

· July 2002

other modes. Measures PM 8a through PM 8e indicate the relative percentage share for walk, bike, bus, shared-ride auto, and drive-alone auto trips. The most significant changes are the 49.2 percent increase in transit mode share and the 9.1 percent decline in drive-alone trips. The decline in bike mode share is due in large part to the significant improvements in transit provided by Bus Rapid Transit. As shown in PM 8f, there is an overall increase in the use of alternative modes under the Financially Constrained *TransPlan*.

PM 8f is the sum of all non-auto (walk, bike, and bus) trips. Model analysis indicates that non-auto mode shares increase by about 18 percent under the Financially Constrained *TransPlan*. PM 8g provides an aggregate estimate of the region's reliance on the auto. Total person trips taken in the region are divided by the total number of auto trips. The objective is to increase the overall number of person trips taken relative to total auto trips. Model results suggest that person trips per auto trip will increase by approximately 7 percent under the Financially Constrained *TransPlan*.



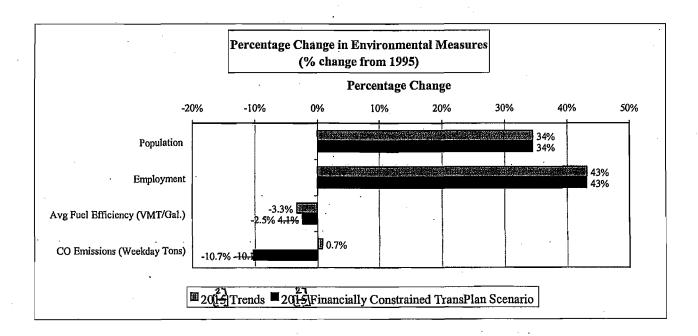
Environmental Measures

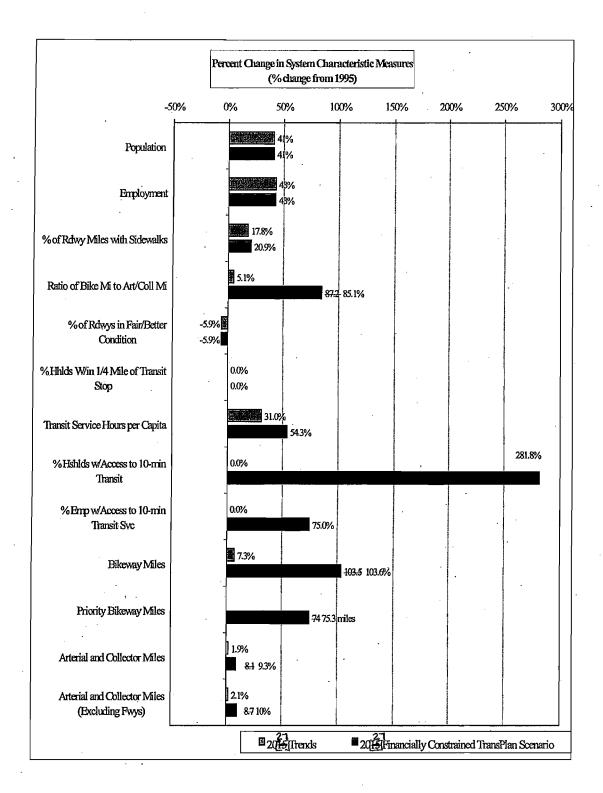
PM 9: Average Fuel Economy (Miles per Gallon)

This measure provides an estimate of fuel use under the three scenarios. The objective is to increase fuel economy. Fuel economy is directly related to levels of congestion. Higher levels of congestion result in more fuel use and lower fuel economy. The Financially Constrained *TransPlan's* lower fuel economy is a result of increased congestion over existing conditions. However, the fuel economy achieved by the Financially Constrained *TransPlan* is higher than that achieved under the trend condition.

PM 10: Vehicle Emissions (Annual Tons of Carbon Monoxide)

Vehicle emissions is a measure of plan air quality impact. The Eugene-Springfield area is required to meet National Ambient Air Quality Standards for various pollutants. Of primary concern to the transportation system are the standards for carbon monoxide. The region is currently in compliance with the standards for this pollutant. The region will continue to be in compliance with the carbon monoxide standard in the future. Vehicle fleet turnover and stricter emission controls on newer vehicles are factors that contribute to lower emissions in future scenarios.





PM 15: Ratio of Bikeway miles to Arterial and Collector Miles

This measure indicates the percentage of total bikeway miles (both on- and off-street) compared to total arterial and collector roadways (excluding freeways). Because of the proposed addition of several miles of off-street bikeways, additional new and reconstructed roadway miles with

bikeways, and the proposed striping of several miles of existing roadway, this ratio is expected to increase substantially from 44 percent today to 81 percent in [2015]2027.

PM 16: Percentage of Roadways in Fair or Better Condition

This measure provides a summary of the overall pavement condition of the region's roadways. Currently, 85 percent of the region's roadways are in fair or better condition. The objective is to maintain at least 80 percent of the roadways in fair or better condition. The ability to maintain that standard is dependent upon financial priorities identified during the draft *TransPlan* review. Maintaining the roadway condition at this level helps minimize the cost of future system.

PM 17: Percentage of Households Within ¼ Mile of a Transit Stop

This measure provides an indication of the geographic coverage of Lane Transit District's service. Currently, 92 percent of the households in the region are within ¼ mile of a transit stop. The objective is to maintain that level of coverage. Given the transit system's maturity and extensive geographic coverage, focus is not on achieving 100 percent coverage but on improving the convenience of existing service.

PM 18: Transit Service Hours per Capita

This measure shows the amount of annual transit service (in hours) per person in the region. The objective in the plan is to increase transit service hours, ideally in terms of the frequency of service (e.g., change from service every 15 minutes to service every ten minutes). The increases in service hours projected for the Trend condition are necessary to offset delays caused by increased traffic congestion. They assume no increases in service frequency, but are necessary to maintain existing frequency of service. The [2015]2027 Financially Constrained TransPlan increases (to 1.99 service hours per capita) reflect substantial increases in service frequency with the implementation of Bus Rapid Transit (BRT).

PM 19: Percentage of Households with Access to Ten-Minute Transit Service

Frequency of service is one of the key factors in making public transportation more attractive. The frequency of service proposed in the extensive neighborhood feeder system and interconnected trunk lines of the BRT system is one of the primary reasons explaining the 48.6 percent increase in transit mode shares. PM19 presents the percentage of households in the region with access to ten-minute transit service frequencies. The proposed BRT system would increase the percentage of households with access to ten-minute service frequencies from 23 percent under existing conditions to 88 percent in [2015] 2027 under the Financially Constrained TransPlan. This represents an increase of approximately 282 percent.

PM 20: Percentage of Employment with Access to Ten-Minute Transit Service

Similar to PM19, PM20 presents the percentage of employment in the region with access to tenminute service frequency. The proposed BRT system would increase the percentage of

TransPlan July 2002 Chapter 4, Page 13 employment with access to ten-minute service frequencies from 52 percent under existing conditions to 91 percent in [2015] 2027 under the Financially Constrained *TransPlan*. This represents an increase of approximately 75 percent.

PM 21: Bikeway Miles

This measure indicates the additional bikeway miles and percentage change in bikeway miles anticipated over the planning period. As described under PM15, additions to the off-street system and striping of existing roadways result in a significant increase in bikeway miles (103 percent over existing conditions).

PM 22: Arterial and Collector Miles

This measure indicates the additional roadway centerline miles and percentage change in roadway centerline miles anticipated over the planning period. Total miles of collector and arterials are proposed to increase by 9.3 percent from 325.6 to 355.8.

PM 23: Arterial and Collector Miles (excluding freeways)

This measure is similar to PM19a except that it excludes freeway miles. Total miles of collector and arterials, excluding freeways, are proposed to increase by about 10 percent from 290.5 to 319.6.

Summary Assessment

This section provides an overall assessment of the plan's performance. A more detailed assessment of the plan's compliance with Transportation Planning Rule (TPR) requirements is provided in Part Three: TPR Alternative Performance Measures.

Over the past 25 years, growth in the region has been fairly compact. This is in part due to the limitations put on partitioning of parcels outside of city limits and allowing development to occur only with the extension of public facilities. Thus, infill and redevelopment have been taking place over time and, as a result, a large portion of future development will occur within the UGB on the edges of existing development. As demonstrated above, growth on the edges leads to longer overall trip lengths, which in turn, makes non-auto modes less attractive. This makes it difficult to achieve VMT reductions within the planning period.

However, the Financially Constrained *TransPlan* has been shown to perform much better than trend conditions in minimizing increases in congested miles of travel, and minimizing area-wide congestion. An overall outcome stemming from implementation of nodal development is that the region is able to increase the percentage of person trips less than one mile in length to approximately 16 percent.

Investments in non-auto modes (particularly BRT) and implementation of nodal development strategies improve choices available for travel and contribute to the Financially Constrained *TransPlan's* ability to increase levels of non-auto mode share of all trips over existing conditions (increase from 14.1% to 17%). Increases in the percentage of households and employment with access to ten-minute transit service are the basis for the 48.6 percent increase in transit mode

transit because it cannot compete with the ease and convenience their own automobile affords them. As proposed in TransPlan the service will provide a quick and easy transportation solution for a whole variety of trip purposes and will compete well with the travel time of the automobile along major corridors. As such, the service will start to attract more riders. As the time between buses using the BRT corridor diminishes, so to does the need for using a schedule. Connecting viable nodes along the BRT corridor creates the ability for more riders to use the service to get to and from the destinations they want to go to.

Transportation Demand Management (TDM) – TDM is the essential management of information that can be provided to prospective users of alternative means of transportation to diminish their reliance on driving to and from destinations via their own automobiles. An essential component in establishing TDM programs is marketing. The more attractive TDM options become, the easier they are to use; however, in order to be used the public needs to be made aware that various programs, facilities and services exist. Nodal development coupled with TDM marketing and services effectively reduces the reliance of single occupancy automobile trips.

Priority Bikeway Miles – Priority bikeway projects consist of those projects that are along an essential core route on which the overall system depends, fill in a critical gap in the existing bicycle system, or overcome a barrier where no other nearby existing or programmed bikeway alternatives exist (e.g., river, major street, highway), or significantly improve bicycle users safety in a given corridor. As such, they are the key additions to the bikeway system that support nodal development and an increase in the use of this alternative mode.

C. Analysis

The assessment of compliance below focuses on the five objectives listed in the TPR.

<u>TPR Objective A:</u> Achieving the alternative standard will result in a reduction in reliance on automobiles.

The plan's performance on this objective can be measured using the **Travel Response** performance measures. In general, the travel response described below relies on implementation of the nodal development, Bus Rapid Transit, and expanded TDM strategies set forth in TransPlan, and the Priority Bikeway Miles.

Reduced reliance on the auto is indicated in the forecasted 18 percent <u>increase</u> in the *Percent Non-Auto Trips*, a measure of the relative proportion of trips occurring by alternative modes. This increase is particularly significant when compared to the [2015] 2027 Trend Scenario which indicates a 9 percent <u>decrease</u> without implementation of the plan. An increase in the percent of the region's trips taken by alternative modes is a direct measure of reduced reliance on the auto. An increase indicates that improvements made to alternative modes have been successful in attracting more people to use those alternatives for some trips. Percent Non-Auto Trips is a good measure of the cumulative effect of the implementation of all of TransPlan's key strategies.

The Percent Transit Mode Share on Congested Corridors measure also directly indicates reduced reliance on the automobile. The target of increasing transit mode share on the congested

July 2002 Chapter 4, Page 20

F. Transportation Element

The Transportation Element addresses surface and air transportation in the metropolitan area. *TransPlan*, the *Eugene-Springfield Metropolitan Area Transportation Plan*, provides the basis for the surface transportation portions of this element and the *Eugene Airport Master Plan* provides the basis for the air transportation portions.

TransPlan guides regional transportation system planning in the metropolitan area to serve [for a 20-year period and serves] the transportation planning needs of [the] a projected population of 296,500 in the TransPlan Study Area (fn 11). The TransPlan Study Area is an area extending beyond the UGB and Metro Plan boundary that is used for transportation modeling purposes. TransPlan establishes the framework upon which all public agencies can make consistent and coordinated transportation planning decisions. Goals and policies in TransPlan are contained in this Transportation Element and are part of the adopted Metro Plan. TransPlan project lists and project maps are also adopted as part of the Metro Plan.

This element complies with State Transportation Goal 12, "To provide and encourage a safe, convenient, and economic transportation system." Three types of transportation planning strategies are reflected in the goals and policies in this element: Transportation demand management (TDM), land use, and system improvements. TDM strategies focus on reducing demands placed on the transportation system, and thus system costs, by providing incentives to redistribute or eliminate vehicle trips and by encouraging alternative modes. Land use strategies focus on encouraging development patterns that reduce the need for automobiles, reduce trip lengths, and support the use of alternative modes. System improvements focus on increasing efficiency and adding capacity or new facilities to the existing highway, transit, bicycle, and pedestrian systems.

Together, these strategies form a balanced policy framework for meeting local and state transportation goals to: increase urban public transit ridership; reduce reliance on the automobile; substitute automobile trips with alternative modes, such as walking and biking; and reduce automobile energy consumption and transportation costs. Consistent with this approach, the policies in this element are presented in the following categories:

Not all Transportation Element policies will apply to a specific transportation-related decision. When conformance with adopted policy is required, policies in this and other *Metro Plan* elements will be examined to determine which policies are relevant and can be applied. When policies support varying positions, decision makers will seek a balance of all applicable policies. Goals are timeless, but some policies will expire as they are implemented.

Goals

1. Provide an integrated transportation and land use system that supports choices in modes of travel and development patterns that will reduce reliance on the automobile and enhance livability, economic opportunity, and the quality of life.

[[]Fn-11: The TransPlan Study Area is an area used for transportation modeling purposes. The 296,500 projected population for this area includes the estimated 2015 population of 286,000 for the UGB plus an additional 10,5000 projected population for the Transportation Analysis Zones that extend beyond the UGB.]

Transportation Demand Management

Findings

14. TDM addresses federal *Transportation Equity Act for the 21st Century* (TEA 21) and state TPR requirements to reduce reliance on the automobile, thus helping to postpone the need for expensive capital improvements. The need for TDM stems from an increasing demand for and a constrained supply of road capacity, created by the combined effects of an accelerated rate of population growth (41% projected increase from 1995 to [2015] 2027) and increasing highway construction costs; for example, the City of Eugene increased the transportation systems development charge by a total of 15 percent to account for inflation from 1993-1996.

FINDINGS OF CONSISTENCY

Metro Plan Amendment Criteria

Criteria to be used to evaluate amendments to the Eugene-Springfield Regional Transportation System Plan (*TransPlan*) and the Eugene-Springfield Metropolitan Area General Plan (*Metro Plan*) are found in Springfield Development Code, Chapter 5, Section 5.14-135(C)(1-2), Eugene Code Section 9.7730(3), and Lane Code Section 12.225(2)(a) &(b) and all reads as follows:

- (a) The amendment must be consistent with the relevant Statewide Planning Goals adopted by the Land Conservation and Development Commission; and
- (b) Adoption of the amendment must not make the Metro Plan internally inconsistent.

This application involves text amendments (non-site specific) and project list amendments to *TransPlan*, a special purpose functional plan, and text amendments (non-site specific) to the *Metro Plan* (hereinafter referred to as "the amendments"). The process for making the amendments to *TransPlan* and the *Metro Plan* are identical; requiring that the three jurisdictions follow the "Type I" amendment process. To become effective, the amendments to *TransPlan* the *Metro Plan* must be approved by all three governing bodies.

Criterion A. STATEWIDE PLANNING GOAL CONSISTENCY:

Based on the findings set forth below, the amendments are consistent with applicable Statewide Planning Goals and interpretive rules.

GOAL 1 - CITIZEN INVOLVEMENT: To develop a citizen involvement program that insures the opportunity for citizens to be involved in all phases of the planning process.

The Cities of Springfield and Eugene and Lane County have acknowledged citizen involvement programs and acknowledged processes for securing citizen input on all proposed *Metro Plan* amendments. The governing bodies code provisions require that notice of the proposed amendments be given and public hearings be held prior to adoption. Notification of the proposed amendments and opportunities for public participation in these amendments were consistent with the acknowledged citizen involvement programs.

The governing bodies' code provisions implement Statewide Planning Goal 1 by requiring that notice of the proposed land use code amendment be given and public hearings be held prior to adoption. Consideration of the amendments will begin with a joint Planning Commission work session on April 7, 2009, followed by a public hearing.

On October 16, 2008, the City of Springfield provided notice of the proposed amendment to the 20-year planning period in TransPlan from 2015 to 2023 to the Department of Land Conservation and Development (DLCD). That notice included copies of the proposal previously approved by the Metropolitan Policy Committee for inclusion in the federal RTP in November, 2007, and a copy of the report that went to the Springfield City Council for the October 6, 2008, initiation of this amendment. The identical proposal was reviewed and approved by the Joint Elected Officials of Eugene, Springfield

and Lane County on September 15, 2008, prior to being submitted to the Land Conservation and Development Commission (LCDC) in October as part of the proposed work program for the update of *TransPlan*. Each of these and activities and meetings were noticed and included opportunities for citizen involvement and comment.

The October 2008 DLCD notice was revised on January 29, 2009, to add the proposed removal of the completed projects, and to clarify that *Metro Plan* amendments were also necessary, and that Eugene and Lane County would be participants as well. The DLCD notice was revised again on February 6, 2009, to provide specific proposed text amendments and to provide the new (postponed) date for the first evidentiary hearing.

Notice of the first evidentiary hearing was mailed to all persons who had requested such notice on March 6, 2009, thirty (30) days prior to the first hearing. Notice was published in the Register Guard, the area's general circulation newspaper, on March 18, 2009, twenty (20) days before the first hearing. The proposed amendments were available for inspection at the Eugene, Springfield, and Lane County planning offices. The process leading up to the adoption of the amendments provided numerous opportunities for public involvement.

We find that the process for adopting these amendments complies with Statewide Planning Goal 1 since it complies with, and surpasses, the requirements of the State's citizen involvement provisions.

GOAL 2 - LAND USE PLANNING: To establish a land use planning process and policy framework as a basis for all decisions and actions related to the use of land and to assure an adequate factual base for such decisions and actions.

The Eugene-Springfield Metropolitan Area General Plan (*Metro Plan*) is the policy tool that provides a basis for decision-making in this area. The *Metro Plan* was acknowledged by the State in 1982 to be in compliance with statewide planning goals. The Eugene-Springfield Metropolitan Area Transportation Plan (*TransPlan*) is a function plan of the *Metro Plan*, which forms the basis for the Transportation Element of the *Metro Plan* and guides surface transportation improvements in the metropolitan area. *TranPlan* was acknowledged by the State to be in compliance with statewide planning goal.

These findings and the record show that there is an adequate factual base for City's decision concerning the amendments. Goal 2 requires that plans be coordinated with the plans of affected governmental units and that opportunities be provided for review and comment by affected governmental units. The Goal 2 coordination requirement is met when the adopting governmental bodies engage in an exchange, or invite such an exchange, between the adopting bodies and any affected governmental unit and when the adopting bodies use the information obtained in the exchange to balance the needs of the citizens. To comply with the Goal 2 coordination requirement, the three jurisdictions coordinated the review of these amendments with all affected governmental units. Notice of the proposed amendments and information about where the materials would be available for review was mailed to all parties that had requested such notice.

There are no Goal 2 exceptions required for the amendments. Therefore, the amendments are consistent with Statewide Planning Goal 2.

GOAL 3 - AGRICULTURAL LANDS: To preserve and maintain agricultural lands.

The amendments will not change or conflict with the policies of the *Metro Plan* or *TransPlan* regarding agricultural lands since these amendments continue to reflect the growth planned for and accommodated by the existing, acknowledged *Metro Plan* and *TransPlan*. Goal 3 is not relevant and the amendments do not affect the area's compliance with Statewide Planning Goal 3.

GOAL 4 - FOREST LAND: To conserve forest lands for forest use.

The amendments will not change any policies or plan diagram designations of the *Metro Plan* or *TransPlan*, nor do the amendments impact any forest lands. Goal 4 is not relevant and the amendments do not affect the area's compliance with Statewide Planning Goal 4. Therefore, the amendments comply with Goal 4.

GOAL 5 - OPEN SPACE, SCENIC AND HISTORIC AREAS, NATURAL RESOURCES: To conserve open space and protect natural and scenic resources.

The following administrative rule (OAR 660-023-0250) is applicable to this post-acknowledgement plan amendment (PAPA) request:

- (3) Local governments are not required to apply Goal 5 in consideration of a PAPA unless the PAPA affects a Goal 5 resource. For purposes of this section, a PAPA would affect a Goal 5 resource only if:
 - (a) The PAPA creates or amends a resource list or a portion of an acknowledged plan or land use regulation adopted in order to protect a significant Goal 5 resource or to address specific requirements of Goal 5;
 - (b) The PAPA allows new uses that could be conflicting uses with a particular significant Goal 5 resource site on an acknowledged resource list; or
 - (c) The PAPA amends an acknowledged UGB and factual information is submitted demonstrating that a resource site, or the impact areas of such a site, is included in the amended UGB area.

The amendments do not affect a Goal 5 resource. Specifically, the amendments do not create or amend a list of Goal 5 resources, do not amend a plan or code provision adopted in order to protect a significant Goal 5 resource or to address specific requirements of Goal 5, do not allow new uses that could be conflicting uses with a particular Goal 5 resource site, and do not amend the acknowledged Urban Growth Boundary. Therefore, Goal 5 does not apply to these plan amendments.

GOAL 6 - AIR, WATER, AND LAND RESOURCES QUALITY: To maintain and improve the quality of the air, water and land resources of the state.

Goal 6 addresses waste and process discharges from development, and is aimed at protecting air, water and land from impacts of those discharges. *TransPlan* currently contains policies related to nodal development, transportation demand management and the encouragement of additional alternative modes of transportation, including transit, bicycles and pedestrian use. These policies are related to the need to maintain and improve the air quality in the metropolitan area. The amendments will not impact any of these policies and no new projects are proposed; the project list amendments consist only of deleting completed projects. Projects already identified in *TransPlan* will be designed

and constructed in accordance with applicable federal, state, and local regulations. Therefore, the amendments are consistent with Goal 6.

GOAL 7 - AREAS SUBJECT TO NATURAL HAZARDS: To protect life and property from natural disasters and hazards.

Goal 7 requires that local government planning programs include provisions to protect people and property from natural hazards such as land slides. The amendments do not address potential natural disasters. Further, the amendments do not affect the current restrictions on development in areas subject to natural hazards, nor allow for new development that could result in a natural hazard. Therefore, the amendments are consistent with Goal 7.

GOAL 8 - RECREATIONAL NEEDS: To satisfy the recreational needs of the citizens of the state and visitors and, where appropriate, to provide for the siting of necessary recreational facilities including destinations resorts.

Goal 8 ensures the provision of recreation facilities to Oregon citizens and is primarily concerned with the provisions of those facilities in non-urban areas of the State. The amendments do not affect the current provisions for recreation areas, facilities or recreational opportunities, nor will the amendments affect access to existing or future recreational facilities. Further, the amendments do not change the *Metro Plan* and *TranPlan* policies that support access to recreational facilities with the Metropolitan area and to recreations opportunities outside the area or delete any planned transportation projects that would make recreational facilities more available. Therefore, the amendments are consistent with Goal 8.

GOAL 9 - ECONOMY OF THE STATE: To provide adequate opportunities throughout the state for a variety of economic activities vital to the health, welfare, and prosperity of Oregon's citizens.

The amendments will not impact the supply of industrial or commercial lands and will not change or conflict with the economic policies of *Metro Plan*. The amendments do not change the *TransPlan* and *Metro Plan* policies directed toward enhancing the economic opportunity available within the Eugene-Springfield area by assuring adequate public facilities and infrastructure to provide a transportation system that is efficient, safe, interconnected and economically viable and fiscally stable. Additionally, the amendments do not change the *TransPlan* and *Metro Plan* policies related to the movement of goods; those policies adopted to further the goal of using the public facilities infrastructure to support responsible economic development. The Oregon Transportation Plan recognizes that goods movement of all types makes a significant contribution to the region's economy and wealth and contributes to residents' quality of life. Therefore, the amendments are consistent with Goal 9.

GOAL 10 – HOUSING: To provide for the housing needs of the citizens of the state.

The amendments will not impact the supply or residential lands and will not result in any change or conflict with the housing policies of the *Metro Plan*. Additionally, the amendments will not change any of the policies in *TransPlan* and the *Metro Plan* related to nodal development and transit-supportive land use patterns and development; those policies adopted to expand housing opportunities for the region's citizens. Therefore, the amendments are consistent with Goal 10.

GOAL 11 - PUBLIC FACILITIES AND SERVICES: To plan and develop a timely, orderly and efficient arrangement of public facilities and services to serve as a framework for urban and rural development.

The Eugene-Springfield metropolitan area has an acknowledged Public Facilities and Services Plan (PFSP). The amendments will not result in any change or conflict with the PFSP.

GOAL 12 – TRANSPORTATION: To provide and encourage a safe, convenient and economic transportation system.

Goal 12 is implemented through the Transportation Planning Rule (TPR), as defined in Oregon Administrative Rule OAR 660-012-0000, et seq. The proposed amendments are consistent with all applicable provisions of OAR 660-012-0016. Further, the amendments are consistent with, and required by, the Regional Transportation Work Plan approved pursuant to OAR 660-012-0016(2)(b) by the Land Conservation and Development Commission on October 16, 2008.

The TPR states that when amendments to a functional plan would significantly affect an existing or planned transportation facility the local government shall put in place measures to assure that the allowed land uses are consistent with the identified function, capacity and performance standards (level of service, volume to capacity ratio, etc.) of the facility. Adoption of the amendments will not significantly affect an existing or planned transportation facility.

Therefore, the amendments are consistent with Goal 12.

GOAL 13 - ENERGY CONSERVATION: To conserve energy.

The Energy Goal is a general planning goal that calls for land and uses developed on the land to be managed and controlled so as to maximize the conservation of all forms of energy, based upon sound economic principles. The proposed amendments will not change the *Metro Plan* or *TransPlan* provisions related to promoting more compact development, encouraging the use of alternate modes of transportation and providing a transportation system design to increase the efficiency of travel wherever possible. Therefore, the amendments are consistent with Goal 13.

GOAL 14 – URBANIZATION: To provide for an orderly and efficient transition from rural to urban land use.

The amendments will not change the *TransPlan* and *Metro Plan* provisions adopted to preserve the distinction between urban and rural uses through the development of policies and programs that provide for more efficient urban uses within the UGB, thus preserving rural lands for rural uses. Accordingly, the amendments comply with Goal 14.

GOAL 15 - WILLAMETTE RIVER GREENWAY: To protect, conserve, enhance and maintain the natural, scenic, historical, agricultural, economic and recreational qualities of lands along the Willamette River as the Willamette River Greenway.

The Willamette River Greenway area with the Urban Growth Boundary is governed by existing local provisions that have been acknowledged as complying with Goal 15. Those provisions will be unchanged

by the amendments. The amendments will not change *TransPlan's* and the *Metro Plan*'s provisions related to the protection and maintenance of the scenic, historical, economic and recreational qualities of lands along the Willamette River. Further, the amendments will not affect *TransPlan*'s and the *Metro Plan*'s compliance with Goal 15. Therefore, the amendments comply with Goal 15.

GOALS 16-19 - COASTAL GOALS: (Estuarine Resources, Coastal Shorelines, Beaches and Dunes, and Ocean Resources)

There are no estuarine resources, shorelines, beaches, dunes, or ocean resources located within the *Metro Plan* or *TransPlan* boundary. Accordingly, Goals 16, 17, 18, and 19 are not applicable.

Criterion B. Adoption of the amendment must not make the Metro Plan internally inconsistent.

TransPlan guides regional transportation system planning and development in the Eugene-Springfield metropolitan area. The region covered by TransPlan is the "TransPlan Study Area", which is an area extending beyond the UGB and Metro Plan boundary that is used for transportation modeling purposes. TransPlan includes provisions for meeting the transportation demand of a projected population of 296,500 in the TransPlan Study Area. When TransPlan was updated in 2001, it was anticipated that the TransPlan Study Area's population would reach 296,500 in 2015. It is now anticipated that the TransPlan Study Area's population will not reach 296,500 until approximately 2027. Since the transportation modeling for the TransPlan Study Area was based on a projected population of 296,500, TransPlan guides regional and transportation system planning and development in the Transportation Study Area until 2027.

The proposed amendments to the *Metro Plan* and *TransPlan* will not make the *Metro Plan* internally inconsistent. While the proposed *TransPlan* amendments necessitate that the text of the *Metro Plan*'s Transportation Element be amended to ensure internal consistency of the *Metro Plan*; these needed *Metro Plan* text amendments are proposed along with the *TransPlan* amendments. Together, the proposed amendments to the *Metro Plan* and to *TransPlan* are consistent with each other and the other provisions of the *Metro Plan*. Additionally, the amendments are consistent with applicable *Metro Plan* findings and policies; specific findings and policies being discussed below.

B. Economic Element

B.18 Encourage the development of transportation facilities which would improve access to industrial and commercial areas and improve freight movement capabilities by implementing the policies and projects in the Eugene-Springfield Metropolitan Area Transportation Plan (TransPlan) and the Eugene Airport Master Plan.

The amendments to *TransPlan*'s project lists, which delete transportation projects that have been constructed, demonstrate consistency with Policy B.18. Specifically, the deletions from *TransPlan*'s project lists identify the following transportations projects as having been completed: Jasper Road Extension, Project No. 66 (Construct 4-lane arterial); Pioneer Parkway Extension, Project No. 768 (Construct 4-5 lane minor arterial); Beltline Highway, Project No. 409 (Widening to 4 lanes, construction of Roosevelt extension).

F. Transportation Element

F.4 Require improvements that encourage transit, bicycles, and pedestrians in new commercial, public, mixed use, and multi-unit residential development.

The amendments to *TransPlan*'s project lists, which delete transportation projects that have been constructed, demonstrate consistency with Policy F.4. Specifically, the deletions from *TransPlan*'s project lists identify the following transit, pedestrian and bicycle projects as having been completed: Expansion of Glenwood [Bus] Operating Base, Project 1320 (expansion of existing operation and maintenance); Autzen Stadium, Project No. 1140 (construction of transfer station and park-and-ride lot); LCC Station Expansion, Project No. 1125 (expansion of LCC station); 11th and Beltline Station, Project No. 1340 (construction of transfer station); Gateway and Beltline Station, Project No. 1350 (construction of transfer station); Springfield Station, Project No. 1355 (construction of new transit station); 42nd Street Pathway, Project No. 795 (multi-use path); East Bank Trail, Project No. 641 (multi-use path); Fern Ridge Path #2, Project No. 423 (multi-use path); Garden Way/Knickerbocker Bridge Connector, Project No. 660 (multi-use path); Oakway Road to Coburg Road, Project No. 678 (route, multi-use path).

F.9 Adopt by reference, as part of the *Metro Plan*, the 20-Year Capital Investment Actions project lists contained in *TransPlan*. Project timing and estimated costs are not adopted as policy.

The proposed amendments to the project lists contained in *TransPlan* will be adopted by reference into the *Metro Plan*, demonstrating consistency with this policy.

F.18 Improve transit service and facilities to increase the system's accessibility, attractiveness, and convenience for all users, include the transportation disadvantaged population.

The amendments to *TransPlan's* project lists, which delete transportation projects that have been constructed, demonstrate consistency with Policy F.18. Specifically, the deletions from *TransPlan's* project lists identify the following transit projects as having been completed: Expansion of Glenwood Operating Base, Project 1320 (expansion of existing operation and maintenance); Autzen Stadium, Project No. 1140 (construction of transfer station and park-and-ride lot); LCC Station Expansion, Project No. 1125 (expansion of LCC station); 11th and Beltline Station, Project No. 1340 (construction of transfer station); Gateway and Beltline Station, Project No. 1350 (construction of transfer station); Springfield Station, Project No. 1355 (construction of new transit station)

F.21 Expand the Park-and-Ride system within the metropolitan area and nearby communities.

The amendments to *TransPlan's* project lists, which delete transportation projects that have been constructed, demonstrate consistency with Policy F.21. Specifically, the deletions from *TransPlan's* project lists identify the following park-and-ride project as having been completed: Autzen Stadium, Project No. 1140 (construction of transfer station and park-and-ride lot).

F.22 Construct and improve the region's bikeway system and provide bicycle system support facilities for both new development and redevelopment/expansion.

The amendments to *TransPlan*'s project lists, which delete transportation projects that have been constructed, demonstrate consistency with Policy F.22. Specifically, the deletions from *TransPlan*'s project lists identify the following bicycle projects as having been completed: 42nd Street Pathway, Project No. 795 (multi-use path); East Bank Trail, Project No. 641 (multi-use path); Fern Ridge Path #2,

Project No. 423 (multi-use path); Garden Way/Knickerbocker Bridge Connector, Project No. 660 (multi-use path); Oakway Road to Coburg Road, Project No. 678 (route, multi-use path).

F.26 Provide for a pedestrian environment that is well integrated with adjacent land uses and is designed to enhance the safety, comfort, and convenience of walking.

The amendments to *TransPlan*'s project lists, which delete transportation projects that have been constructed, demonstrate consistency with Policy F.26. Specifically, the deletions from *TransPlan*'s project lists identify the following pedestrian and bicycle projects as having been completed: 42nd Street Pathway, Project No. 795 (multi-use path); East Bank Trail, Project No. 641 (multi-use path); Fern Ridge Path #2, Project No. 423 (multi-use path); Garden Way/Knickerbocker Bridge Connector, Project No. 660 (multi-use path); Oakway Road to Coburg Road, Project No. 678 (route, multi-use path).

F.27 Provide for a continuous pedestrian network with reasonably direct travel routes between destination points.

The amendments to *TransPlan*'s project lists, which delete transportation projects that have been constructed, demonstrate consistency with Policy F.27. Specifically, the deletions from *TransPlan*'s project lists identify the following pedestrian projects as having been completed: 42nd Street Pathway, Project No. 795 (multi-use path); East Bank Trail, Project No. 641 (multi-use path); Fern Ridge Path #2, Project No. 423 (multi-use path); Garden Way/Knickerbocker Bridge Connector, Project No. 660 (multi-use path); Oakway Road to Coburg Road, Project No. 678 (route, multi-use path).

CONCLUSION

The proposed amendments meet all applicable standards and criteria in the Eugene Land Us Code OR Springfield Development Code OR Lane County Code. The proposed amendments are consistent with the applicable *Metro Plan* policies as discussed in these findings.

KITER gene PWE 9 East Broadway #400 Sene, OR 97401 **FCM**



USPS® FIRST-CLASS MAIL®

0 lb. 5.60 oz.

TO:

SALEM OR 97301 Hilaladallillamilllini



AHN! PLAN AMEN! Dept of Land Conservations Dev't 635 CAPITAL St. NE, #150 SAlem, OR 97301-25-40