



Department of Land Conservation and Development

635 Capitol Street, Suite 150 Salem, OR 97301-2540 (503) 373-0050 Fax (503) 378-5518 www.lcd.state.or.us



NOTICE OF ADOPTED AMENDMENT

01/03/2012

TO: Subscribers to Notice of Adopted Plan

or Land Use Regulation Amendments

FROM: Plan Amendment Program Specialist

SUBJECT: Morrow County Plan Amendment

DLCD File Number 003-11

The Department of Land Conservation and Development (DLCD) received the attached notice of adoption. A Copy of the adopted plan amendment is available for review at the DLCD office in Salem and the local government office.

Appeal Procedures*

DLCD ACKNOWLEDGMENT or DEADLINE TO APPEAL: Tuesday, January 17, 2012

This amendment was submitted to DLCD for review prior to adoption with less than the required 45-day notice. Pursuant to ORS 197.830(2)(b) only persons who participated in the local government proceedings leading to adoption of the amendment are eligible to appeal this decision to the Land Use Board of Appeals (LUBA).

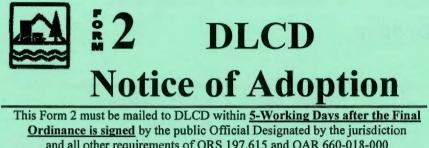
If you wish to appeal, you must file a notice of intent to appeal with the Land Use Board of Appeals (LUBA) no later than 21 days from the date the decision was mailed to you by the local government. If you have questions, check with the local government to determine the appeal deadline. Copies of the notice of intent to appeal must be served upon the local government and others who received written notice of the final decision from the local government. The notice of intent to appeal must be served and filed in the form and manner prescribed by LUBA, (OAR Chapter 661, Division 10). Please call LUBA at 503-373-1265, if you have questions about appeal procedures.

*NOTE: The Acknowledgment or Appeal Deadline is based upon the date the decision was mailed by local

government. A decision may have been mailed to you on a different date than it was mailed to DLCD. As a result, your appeal deadline may be earlier than the above date specified. No LUBA Notification to the jurisdiction of an appeal by the deadline, this Plan Amendment is acknowledged.

Cc: Carla McLane, Morrow County

Jon Jinings, DLCD Community Services Specialist Amanda Punton, DLCD Natural Resources Specialist Grant Young, DLCD Regional Representative



D	☐ In person ☐ electronic ☐ mailed		
A	DEPT OF		
E	DLITOI		
S	DEC 2 9 2011		
A LAND CONSERVATION M AND DEVELOPMENT			
P For Office Use Only			

and all other requirements of ORS 197.615 and OAR 660-0	18-000	For Office Use Only		
Jurisdiction: Marrow County		: AC-050-11, ACLM)-051-11		
Date of Adoption: Dec. 21, 2011	Date Mailed: Dec			
Was a Notice of Proposed Amendment (Form 1) mailed				
Comprehensive Plan Text Amendment	Comprehensi	ve Plan Map Amendment		
Land Use Regulation Amendment	Zoning Map A	mendment		
New Land Use Regulation	Other:			
Summarize the adopted amendment. Do not use technical terms. Do not write "See Attached". Amend the Comprehensive Plan to include a locally significant aggregate sites. Site to Morrow County's list of locally significant aggregate sites. Amend the Comprehensive Plan Map to include the aggregate site location				
Does the Adoption differ from proposal? Please select one No				
Plan Map Changed from: ⋿F	to: EFWLocall	y Significant		
Zone Map Changed from: N/A	to:			
Location: 4N 27E 28		Acres Involved: 13.02		
Specify Density: Previous:	New:			
Applicable statewide planning goals:				
1 2 3 4 5 6 7 8 9 10 11	$\begin{array}{c ccccccccccccccccccccccccccccccccccc$	16 17 18 19		
Was an Exception Adopted? ☐ YES ☑ NO				
Did DLCD receive a Notice of Proposed Amendment				
45-days prior to first evidentiary hearing?				
If no, do the statewide planning goals apply?				
If no, did Emergency Circumstances require immediate	te adoption?	☐ Yes ☐ No		

DLCD file No. <u>003-11</u> (18967) [16881]

Please list all affected State or Federal Agencies, Local Governments or Special Districts:

DLCD, DOGIAMI, DEQ, OWRD, ODOT

Local Contact: Carla McLane Phone: (SAI) 922-4624 Extension:

Address: PO Box 40 Fax Number: 541 -922-3472

City: Irrigon Zip: 97844 E-mail Address: cmclauc@co.morrow.or.us

ADOPTION SUBMITTAL REQUIREMENTS

This Form 2 must be received by DLCD no later than 5 days after the ordinance has been signed by the public official designated by the jurisdiction to sign the approved ordinance(s)

per ORS 197.615 and OAR Chapter 660, Division 18

- 1. This Form 2 must be submitted by local jurisdictions only (not by applicant).
- 2. When submitting, please print this Form 2 on light green paper if available.
- 3. Send this Form 2 and One (1) Complete Paper Copy and One (1) Electronic Digital CD (documents and maps) of the Adopted Amendment to the address in number 6:
- 4. Electronic Submittals: Form 2 Notice of Adoption will not be accepted via email or any electronic or digital format at this time.
- 5. The Adopted Materials must include the final decision signed by the official designated by the jurisdiction. The Final Decision must include approved signed ordinance(s), finding(s), exhibit(s), and any map(s).
- 6. DLCD Notice of Adoption must be submitted in One (1) Complete Paper Copy and One (1) Electronic Digital CD via United States Postal Service, Common Carrier or Hand Carried to the DLCD Salem Office and stamped with the incoming date stamp. (for submittal instructions, also see # 5)] MAIL the PAPER COPY and CD of the Adopted Amendment to:

ATTENTION: PLAN AMENDMENT SPECIALIST DEPARTMENT OF LAND CONSERVATION AND DEVELOPMENT 635 CAPITOL STREET NE, SUITE 150 SALEM, OREGON 97301-2540

- 7. Submittal of this Notice of Adoption must include the signed ordinance(s), finding(s), exhibit(s) and any other supplementary information (see ORS 197.615).
- 8. Deadline to appeals to LUBA is calculated **twenty-one** (21) days from the receipt (postmark date) of adoption (see ORS 197.830 to 197.845).
- 9. In addition to sending the Form 2 Notice of Adoption to DLCD, please notify persons who participated in the local hearing and requested notice of the final decision at the same time the adoption packet is mailed to DLCD (see ORS 197.615).
- 10. Need More Copies? You can now access these forms online at http://www.lcd.state.or.us/. You may also call the DLCD Office at (503) 373-0050; or Fax your request to: (503) 378-5518.



PLANNING DEPARTMENT

P. O. Box 40 • Irrigon, Oregon 97844 (541) 922-4624 or (541) 676-9061 x 5503 FAX: (541) 922-3472

NOTICE OF DECISION

December 27, 2011

AC-050-11 AC(M)-051-11 Morrow County Comprehensive Plan Morrow County Comprehensive Plan Map

This notice is to inform you that on December 21, 2011, the Morrow County Court adopted Ordinance Number MC-5-2011 amending the Morrow County Comprehensive Plan and the Comprehensive Plan Map. Specifically Morrow County added a locally significant aggregate resource site to the Comprehensive Plan list of aggregate sites and identified the location on the Comprehensive Plan Map.

The requirements for filing an appeal of the decision to the Land Use Board of Appeals (LUBA) are set forth in ORS 197.830 to 197.845. State law and associated administrative rules promulgated by LUBA describe the period within which any appeal must be filed and the manner in which such an appeal must be commenced. Presently, ORS 197.830(9) requires that a notice of intent to appeal plan or land use regulation amendments adopted pursuant to ORS 197.610 to 197.625 "shall be filed not later than 21 days after notice of the decision sought to be reviewed is mailed or otherwise submitted to parties entitled to notice under ORS 197.615." Notice of this decision was mailed on December 27, 2011. The deadline to appeal is January 16, 2012.

Cordially,

Jayne Warnacle

Layne Womack Associate Planner

I certify that on December 27, 2011, I mailed a copy of this Notice of Decision by first class mail to all persons entitled to notice of this decision.

www.morrowcountyoregon.com

BEFORE THE MORROW COUNTY COURT OF MORROW COUNTY

AN ORDINANCE AMENDING THE MORROW COUNTY COMPREHENSIVE PLAN AND THE COMPREHENSIVE PLAN MAP TO INCLUDE A LOCALLY SIGNIFICANT AGGREGATE RESOURCE SITE county ordinance no. <u>M0.5-2011</u>

WHEREAS, ORS 203.035 authorizes Morrow County to exercise authority within the county over matters of County concern; and

WHEREAS, Morrow County adopted a Comprehensive Land Use Plan which was acknowledged by the Land Conservation and Development Commission on January 15, 1986; and

WHEREAS, an application was filed by Wade Aylett to include approximately 13 acres of ground as a locally significant resource site and to amend the Morrow County Comprehensive Plan Inventory of Significant Aggregate Sites by a Post Acknowledgment Plan Amendment; and

WHEREAS, the Morrow County Planning Commission held one hearing to review the request on October 25, 2011 at the Port of Morrow Riverfront Center in Boardman, Oregon; and

WHEREAS, the Morrow County Planning Commission unanimously recommended approval of the request and adopted Planning Commission Final Findings of Fact; and

WHEREAS, the Morrow County Court held a hearing to consider the recommendation of the Morrow County Planning Commission on December 7, 2011, at the Morrow County Courthouse in Heppner, Oregon; and

WHEREAS, the Morrow County Court affirmed that the proposed aggregate site meets the requirements under Oregon Administrative Rule whereby a site shall produce less than 500,000 tons of aggregate material and the soils contain less than 35 percent of soils classified as Class I or II on NRCS maps; and

WHEREAS, the Morrow County Court deemed the site at the subject property a locally significant aggregate site.

NOW THEREFORE THE COUNTY COURT OF MORROW COUNTY ORDAINS AS FOLLOWS:

Section 1 Title of Ordinance:

This Ordinance shall be known, and may be cited, as the "2011 Aylett Quarry Locally Significant Site Comprehensive Plan and Map Amendment."

AC-050-11 Comprehensive Plan Amendment AC(M)-051-11 Comprehensive Plan Map Amendment Page 1

Section 2 Affected Documents:

The Morrow County Comprehensive Plan and the Morrow County Comprehensive Plan Map are amended with a text amendment in the Goal 5 Analysis Chapter Aggregate Sites List.

- <u>Text Amendment:</u>: Insert the following on page 102 of the Comprehensive Plan: 1. Site/Permit Number TBD Type of Material: Quarry Rock County Zone Designation: EFU Remarks: Locally Significant Goal 5 Designation: n/a
- Map Amendment: The Morrow County Comprehensive Plan Aggregate Resources Map 2. will be amended to indicate the site as shown on the attached Boundary Map.

Section 3 Effective Date

This ordinance shall be effective on January 1, 2012.

Date of First Reading:

December 21, 2011

Date of Second Reading:

December 21, 2011

DONE AND ADOPTED BY THE MORROW COUNTY COURT THIS 21st DAY OF DECEMBER, 2011

TO STATE OF THE ST

ATTEST:

Bobbi Childers County Clerk

Ken Grieb, Commissioner

APPROVED AS TO FORM:


Swinburnson **County Counsel**

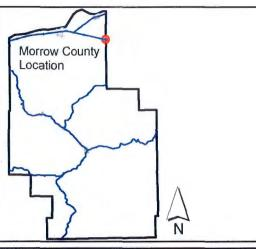
MORROW COUNTY COURT:

Leann Rea, Commissioner

AC-050-11 Comprehensive Plan Amendment AC(M)-051-11 Comprehensive Plan Map Amendment

Page 2





Vicinity Map


CUP-N-289 AC-050-11 AC(M)-051-11



Subject Property

Tax Lot

Morrow Boundary



FINAL FINDINGS OF FACT AC-050-11, AC(M)-051-11 Mining Operations

REQUEST: Amend the Comprehensive Plan to include a locally significant aggregate site to Morrow County's list of significant aggregate sites. Amend the Comprehensive Plan Map to include the aggregate site location.

APPLICANT:

Wade Aylett

74854 Washington Lane

Irrigon, OR 97844

PROPERTY OWNER:

Same

PROPERTY DESCRIPTION:

Tax Lot 800 of Assessor's Map 4N 27 Section 28

PROPERTY LOCATION:

South of the Umatilla Army Depot between the Union Pacific Railroad and Interstate 84 on the border of Morrow

County and Umatilla County.

I SUMMARY OF APPLICATION AND PROCESS:

This application came about as a result of the need to provide a location for mining operations for development in the area. This proposed mining operations area had been a previous aggregate mine used by the Oregon Department of Transportation for the construction of Interstate 84. The owner of the site would like to be able to set up the machines and structures needed to process aggregate material from a nearby mine owned by the applicant.

Oregon Administrative Rule (OAR) 660-023-0180 sets forth the process and conditions by which aggregate sites are approved. When a proposed aggregate quarry is estimated to produce less than 500,000 tons of material outside the Willamette Valley and when the soils are not more than 35 percent Class I soils, or classified as Class II, or of a combination of Class II and Class I or Unique soil as classified on the NRCS soil maps, the site may be approved as a Conditional Use in Morrow County. This Conditional Use is being approved for mining operations and no mining or aggregate material will be removed from this site, therefore no soil analysis was conducted.

Oregon Revised Statute 215.298 and Oregon Administrative Rule Division 23 requires that a permit for mining of aggregate shall be issued only for a site included on an inventory in an acknowledged comprehensive plan; this action will meet that requirement. The applicant has submitted an application for a Conditional Use Permit to conduct mining operations on the subject property along with the application to include the site in the Comprehensive Plan and Map. As required by the Morrow County Comprehensive Plan two public hearings will be required — one Planning Commission and one County Court — prior to approval of the requested amendment. The tentative hearing schedule is included at the end of these Findings of Fact. If the Planning Commission approves the Conditional Use Permit for the proposed subject area, mining operations will be allowed only after the site has been added to the Comprehensive Plan's list of significant aggregate sites and map.

- SUMMARY OF APPLICABLE CRITERIA To approve the requests the Planning Commission will need to make findings to show that the requests meet the necessary criteria in the Comprehensive Plan for review and revision processes. Those criteria are presented below in **bold** print with responses in regular print.

 At a minimum, the review should determine Plan and Implementing Ordinance conformity with changes in:
 - 1. The Oregon Revised Statutes; The Oregon Revised Statutes(ORS) and Oregon Administrative Rules (OAR), specifically ORS 215.298 and OAR 660-023-0180 require a permit for mining of aggregate be issued only for a site included on an inventory in an acknowledged comprehensive plan. This action will accomplish that requirement.
 - 2. Oregon Case Law; Oregon Case Law LUBA Beaver State Sand and Gravel v. Douglas County, 43 or LUBA 140 (2002). The ORS 215.298 provision allows a mining operation on EFU-zoned lands if the site is on an "inventory" in a comprehensive plan. Because under the 1982 Goal 5 rule the term "inventory" referred to an inventory of significant mineral sites, ORS 215.209 allows mining in an EFU zone only if the site is on a comprehensive plan inventory of significant mineral sites, not if the site is on a separate list of non-significant sites. This action takes into account the LUBA Case described above. The aggregate mining operation will be placed on the Comprehensive Plan list of significant mineral sites.
 - 3. Oregon Statewide Planning Goals; Oregon Administrative Rule 660 Division 23 lists mineral and aggregate resources as a Goal 5 resource and includes them within the procedures and criteria for inventorying and evaluating Goal 5 resources. All new mining sites shall be approved according to these rules. In the case of this application, the applicable language is found under 660-023-0180(6)(c), which states: the local government shall issue a permit for mining aggregate only for a site included on an inventory of significant aggregate sites in the comprehensive plan in accordance with ORS 215.298(2). This action will accomplish the requirement of the Rule described above.
 - **4.** Requirements of the County and Cities; This amendment meets the requirement that Morrow County comply with Statute and Rule as specified above. There is no requirement that any city or town within Morrow County be a party to this amendment.
 - 5. Needs of residents or landowners within the County and Urban growth areas. There is potential for road projects, and private construction that have been approved in this area or are being considered. Road projects and especially wind farms in particular, require aggregate in order to create and improve existing roads, and to build the wind tower turbine footings. Aggregate needs to be available near these projects and application has been made to the County for a Conditional Use Permit for an mining operations in compliance with County and State requirements. When the Conditional Use Permit and the subject amendment have been approved by the Planning Commission and the County Court, the need of the applicant to provide aggregate for roads, a private developer, or the wind project developer to develop a facility, will have been met.
 - 6. Concerns of the County and other affected governmental units. It is a matter of County concern that the County meet its obligations under State Statute and Rule in a timely manner. All affected agencies as listed in Section VI below have been notified. This amendment and accompanying application for the mining operation has been given lawful public notice and all comments will be considered by the Planning Commission and the County Court and entered into the Public Record as required.

Minor or Quasi-Judicial Changes. Minor changes, i.e., those which do not have significant effect beyond the immediate area of the change, should be based on special studies or other information which will serve as the factual basis to support the change. The public need and justification for the particular change should be established. Minor changes should not be made more frequently than once a year, if at all possible. The factual basis and public need and justification supporting the amendment are established above.

III DLCD 45 DAY NOTICE:

September 10, 2011

IV PROPERTY OWNER NOTICE:

October 5, 2011

V LEGAL NOTICE:

Heppner Gazette Times and East-Oregonian

October 5, 2011

VI AGENCIES NOTIFIED: Amanda Punton, Grant Young, Angela Houck, Department of Land Conservation and Development; Ben Mundie, DOGAMI; Greg Sweek, Morrow County Assessor

VII HEARING DATES:

Planning Commission October 25, 2011 Port of Morrow Riverfront Center Boardman, Oregon

County Court (Tentative) December 7, 2011 Boardman, Oregon

IX RECOMMENDATION OF THE MORROW COUNTY PLANNING COMMISSION:

Recommend to the Morrow County Court approval of the application as presented:

1. Amend the Comprehensive Plan to include the subject aggregate quarry site as part of Morrow County's list of significant aggregate sites:


Morrow County Comprehensive Plan Page 102 List of Significant Aggregate Sites Site/Permit Number- TBD Type of Material- Sand and Gravel County Zone Designation- EFU Remarks- Aylett Mining Operations Designation- Locally Significant

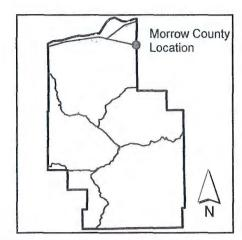
2. Amend the Comprehensive Plan Map to include the aggregate site location.

David Syles, Chair

Date


Attachments: Vicinity Map





CUP-N-289 AC-050-11 AC(M)-051-11

4N 27 28 Tax Lot 800



Morrow County Planning Department October 2011 Map for Reference Purposes Only MORROW COUNTY PLANNING DEPT.
P.O. BOX 40
IRRIGON, OR 97844



DLCD Angela Houck 635 Capitol St. NW, Ste 200 Salem, OR 97301-2540

DEPT OF

DEC 29 2011

LAND CONSERVATION AND DEVELOPMENT

97301\$2540 COO7

National all an adal ability of the Market all and the All and the