

## **DESIGN WORKSHOP REPORT**

Volume 1: Executive Summary



FEBRUARY 2009

This unique event tapped resources from across disciplines.

We thank the following individuals for their contributions:

Adam Davidson	Dick Upton	Jeff Sakacsi	Michael Stapleton
Al Heyn	Don Angermayer	Jesse McMillen	Michael Swan
Allen Lowe	Don Kahle	Jim Tice	Michael Utsey
Andy Howe	Douglas Beauchamp	Joe Valasek	Nir Pearlson
Ann Sanders	Eran Schlesinger	John Ferguson	Philip Richardson
Annie Loe	Eric Gunderson	John Rose	Randy Nishimura
Betsy Wolfston	Erik Bishoff	Justin Lanphear	Rex Redmon
Bob Kline	Esther Stutzman	Kalin Schmoldt	Rich Hazel
Carl Sherwood	Gary Rayor	Kate Beckley	Rick Satre
Carla Bengston	Gayatri Mungekar	Larry Fox	Robin Hostick
Cathleen Corlett	Greg Hyde	Lee Imonen	Scott Clarke
Charles Biggs	JF Alberson	Lisa Ponder	Scott Nettleton
Charlotte Behm	Jamie Damon	Marina Wrensch	Scott Wylie
Chris Brandt	Jan Fillinger	Mark Young	Shawn Jenkins
Chris Henry	Javier Castro	Mary Beth Llorens	Steve Turner
Chris Ramey	Jean Duffett	Matt Travis	Tom Metcalf
David Lewis	Jeff Bond	Megan Banks	Trace Ward
David Sonnichsen			







## TABLE OF CONTENTS

INTRODUCTION
EMERGING THEME
VISION AND VALUES
PROCESS
CONSIDER THE WHOLE SITE
SPECIFIC ELEMENTS
SUMMARY MATRIX



#### INTRODUCTION

In 2002, Oregon Department of Transportation inspectors discovered that the Interstate 5 bridge over the Willamette River in Eugene and Springfield was structurally deficient. ODOT quickly built a temporary bridge to keep traffic moving through the area, and committed to replacing it with a permanent structure. ODOT has worked with the public and the engineering design team to create a distinctive permanent bridge to accommodate future traffic needs. The bridge will be designed to complement the community and natural resource values.

Since the project's inception, a Community Advisory Group and Project Development Team have been involved and continue to provide significant input on the project. A subset of the CAG developed the overall theme for the project, incorporating elements of different places, users, images and words to guide design and establish a lasting identity for the area surrounding the bridge.

In 2008, ODOT sought the help of local architects, artists, landscape architects, structural engineers and transportation experts to converge around design themes for the deck arch-style bridge. The overall theme for the project, Whilamut Passage, served as a guiding principle. A Steering Committee of architects, landscape architects, planners, engineers, and arts and public involvement professionals worked intensively on the design workshop process and final product.





PAGE 2 FEBRUARY 2009

## Emerging Theme: Whilamut Passage

The theme for the Interstate 5 Willamette River Bridge project focuses on words, phrases and images that encompass the variety of users—past, present and future. Though the bridge is the central feature, the I-5 Willamette River Bridge project incorporates elements of many different places. It is an intersection in time, a confluence, a crossing.

This sense of place is represented by the river and its natural features and native animal and plant communities. It is also represented significantly by the first peoples, the Kalapuya, followed by white explorers, settlers, with the millrace, earlier commerce and crossings, other bridges, later arrivals, and current commerce and movement.

Today, as part of a park area that includes about three miles of frontage along the north bank of

the Willamette River, the Whilamut Natural Area encompasses 237 acres of publicly-owned open space, linking the neighboring cities of Springfield and Eugene, Oregon. The Whilamut Natural Area honors the Kalapuya people and their language. To the Kalapuya it means, "Where the river ripples and runs fast."



Hence: Whilamut.

Though its primary impetus is to convey vehicles over the Willamette River as they travel north or south, the bridge encourages a flow of people and goods beside, under and through in a variety of modes: trains, cars, trucks, wheelchairs, bicyclers, walkers, boaters, and floaters.

#### Passage \Pas"sage\, n. [F. passage.]

- 1. The act of passing; transit from one place to another; movement from point to point; a going by, over, across, or through; as, the passage of a man or a carriage; the passage of a ship or a bird; the passage of light; the passage of fluids.
- 2. Transit by means of conveyance; journey, as by water, carriage, car, or the like; travel; right, liberty, or means, of passing; conveyance. Source: Webster's Revised Unabridged Dictionary (1913)



Hence: Passage.



The emerging, proposed theme, **Whilamut Passage**, will guide design development, place-making, and shape a lasting identity.



JANUARY 2009





#### **EMERGING THEME: WHILAMUT PASSAGE**

#### **VISION AND VALUES**

At the beginning, the Steering Committee discussed how they would measure success and agreed upon the following values and goals:

- The workshops will demonstrate a collaborative effort between artistic and technical disciplines, using the skills of professionals across a wide spectrum.
- Recommendations made by the group as a result of these workshops will fit within the parameters given, and the ideas will make a significant contribution to the final design of a bridge that will inspire civic pride for generations to come.
- The group will seek ways to articulate, enhance and realize Whilamut Passage, the theme of the place that includes the bridge, roadways, walkways, canoe canal, natural areas, river, intersections, historical artifacts and interpretive spaces.
- The process and outcomes will enhance and advance the community's approval of the bridge and the intrinsic value of good design.

In responses from a survey conducted by ODOT in May 2008, the five most popular words used by the public to describe the bridge they hope to see built—*graceful, distinctive, memorable, curves and unique*—were highlighted.





PAGE 4 FEBRUARY 2009


#### **PROCESS**

Design workshop participants benefited from community, cultural and technical resources. Presentations by the Citizen Planning Committee for the Whilamut Natural Area, Talking Stones artist, Confederated Tribes of the Grand Ronde, a Kalapuya elder and a project engineer provided historical context, and detail about the Whilamut Natural Area and bridge design.

In small interdisciplinary groups, design professionals were charged with creating actionable ideas that could enhance the Willamette River Bridge and its environs. Celebrating a place of natural and historic significance, designers crafted an environment where the built and natural settings can potentially tell a single story for the traveling public; commuters; park users; and the bicycle, pedestrian and running communities.

Design workshop outcomes were both visual and written. Images and text supported each other with "Output Worksheets," capturing the words related to the drawings.









The outcomes surprised everyone. No one had ever been part of a process where such diverse disciplines worked together so closely. Throughout the workshops, the strength of the various ideas were tested and preconceived notions fell away. The contrasts between the foothills and valley, organic and non-organic, the two cities of Eugene and Springfield, and industry to the south and natural areas to the north, rose to the surface. ODOT and participants realized that the project includes not only a distinctive bridge but a unified aesthetic vision.

That vision has become clear and the methods used to realize the vision continue to evolve.

The specific elements may be designed by interdisciplinary teams, commissioned artists or specialized design professionals from the fields of art, architecture or landscape architecture.

PAGE 6 FEBRUARY 2009

## CONSIDER THE WHOLE SITE

Initial work by the small groups focused on the site as a whole, with an emphasis on actionable ideas that build the experience, not just the bridge. Patterns arose almost immediately. The second Saturday focused on further developing ideas, with each element telling part of a larger story.

The purpose of this summary report is to tell that story, beginning with the whole site, and its layers: layers of time (native Americans, millrace remnants, use of the area today); layers of experience – fleeting (I-5 drivers), recurring (commuters) and pondering (the site as a destination); and layers of spaces – those specific elements that combine to complete the story.

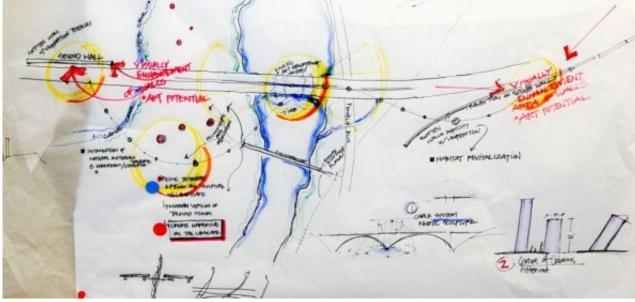


Whilamut Natural Area of Alton Baker Park and Eastgate Woodlands, Willamette River and urban surroundings.

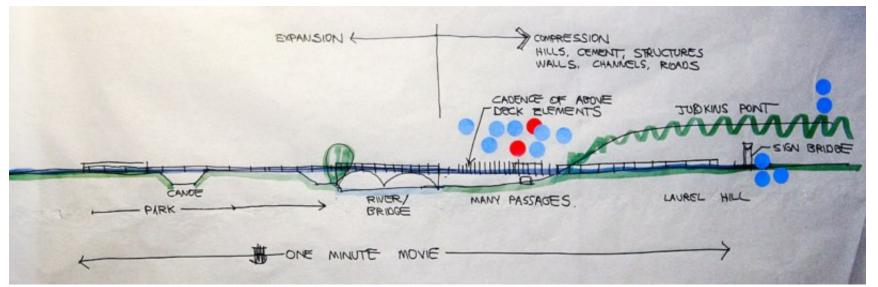
The following pages show sketches and notes that came out of small group discussions. For a complete list of images and output worksheets, please see Design Workshop Report, Volume 2: Process Summary.

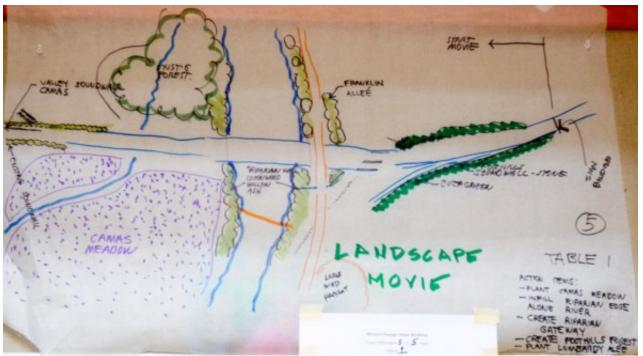
# CONSIDER THE WHOLE SITE



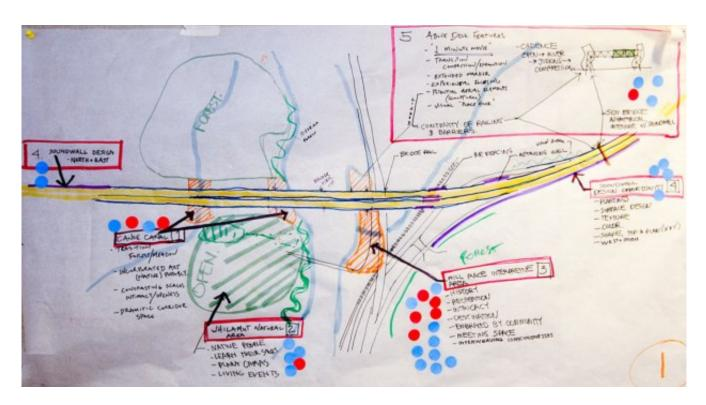


PAGE 8 FEBRUARY 2009





# CONSIDER THE WHOLE SITE



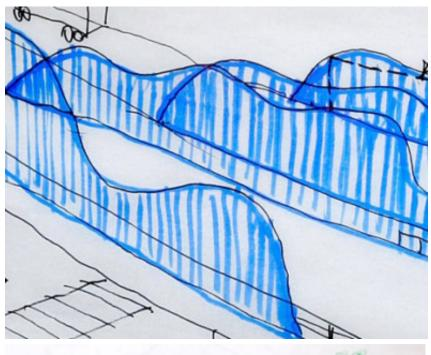
### **SPECIFIC ELEMENTS**

Refining the ideas from the first design workshop led to specific design elements.

- Railings
- Bridge Lighting
- Walls
- · Canoe Canal
- Landscape Enhancements

- Sign Bridge
- North Bank Interpretive Area
- Millrace Interpretive Area
- I-5 Median Sculpture
- Material Reuse

PAGE 10 FEBRUARY 2009



### **SPECIFIC ELEMENTS**

#### **RAILINGS**

- Bridge
- Railroad
- "Solid" railings/barriers
- "Porous" fencing/screening
- Articulation




(5) FENCING OVER RAILROAD

CO-ORDINATED WITH OTHER

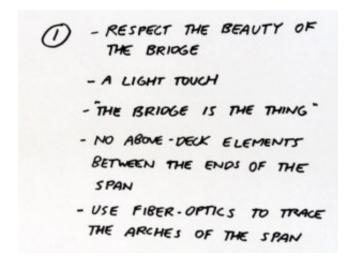
ELEMENTS, E.g. GUARDRAILS,

SOUND WALLS, ETC.

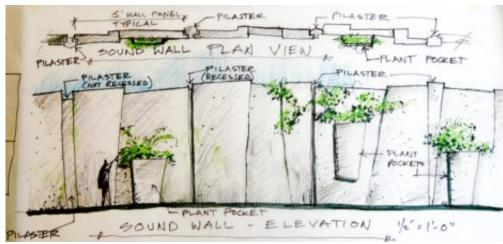
#### **BRIDGE LIGHTING**



Subtle lighting enhances the curves of the bridge structure across the Roque River near Gold Beach, Oregon



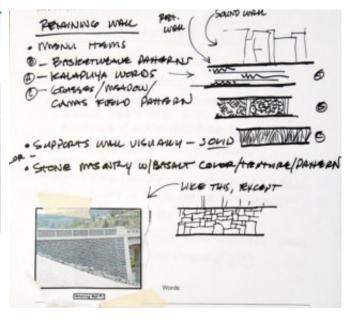
PAGE 12 FEBRUARY 2009



# PLASTER - SOUND WALL - E LE VATION 1/2" = 11-0"

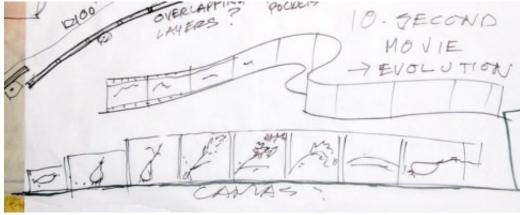
### WALLS

- Sound Walls
- Retaining Walls



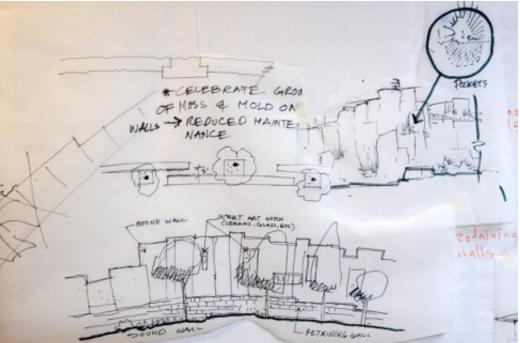
### WALLS

- Sound Walls
- Retaining Walls



- (3) USE THE SOUND WALLS TO BOLSTER THE PASSAGE OF TIME THEME. - DESIGN, DETAIL W/ RHYTHM
  - TAKE ADVANTAGE OF ELEMENTS INHERENT TO PROJECT

& CADENCE





#### WALLS

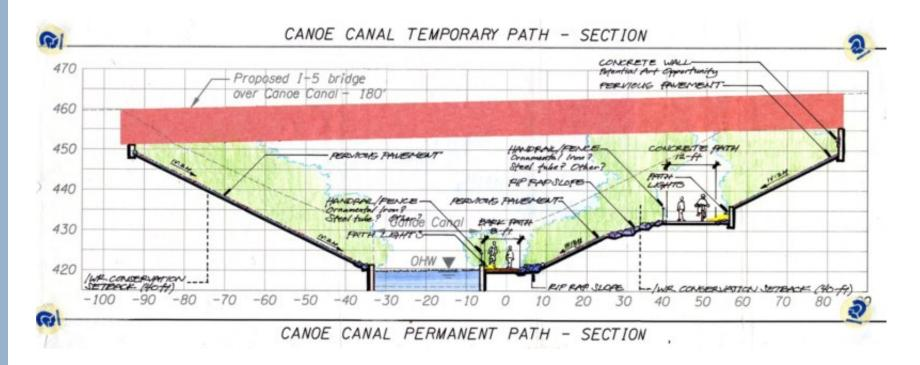
- Sound Walls
- Retaining Walls



## SOUND WALL EUNCHOTS - NORTH

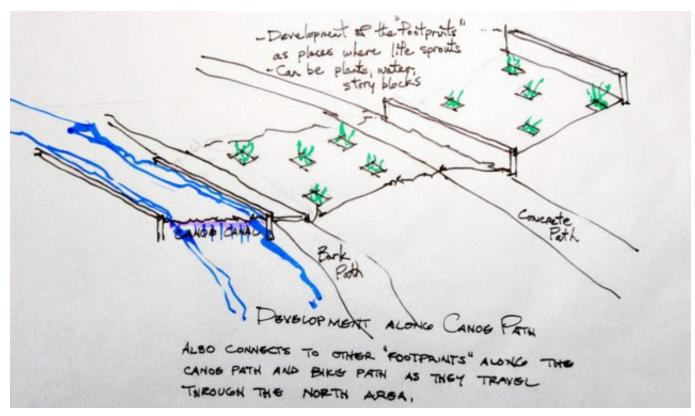
- · WACPOSCOPIC VIRANS OF BOYANICAL FREME " - 466. GLANT CAMAS
- · DERP PRURE OF LG. FLOWER FORMS
   ALLOWS ACOR + MUSS FETT. TO DEFINE +
  FANNANCE (HER GARDEN SCULPTURE).
- · USE PULL COUR FOR FLOWER PARTS
   GLASS OR CARRAMIC INLAY
   CR. DYRO CARRATE. OR COURSE GROWT.
- · PORTRAY DIFFERENT PARTS @ DIFFERENT SCALASS + LIFE STAGES.
- · FACING FLUY BACK SIDE APPEARS WERE SCRAENED FROM PASIDANCES (?)

#### CANOE CANAL



This drawing is a collaborative effort among the Willamette River Bridge design team, Citizen Planning Committee, Eugene Parks and Open Space, Willamalane Parks and Recreation District and Cameron McCarthy Gilbert Scheibe Landscape Architects, and served as a source document for the design workshops.

PAGE 16 FEBRUARY 2009



# MARKER NEAR VICINITY OF CANOE CANAL (UPPER DECK) + OPPORTUNITY TO ENHANCE PASSAGE BELOW (JOGGING, BIKE, PED, CANOE...)


#### CANOE CANAL

- Slope paving
- Railing

## LANDSCAPE ENHANCEMENTS

- Camas meadow
- · Riparian enhancements
- Allees



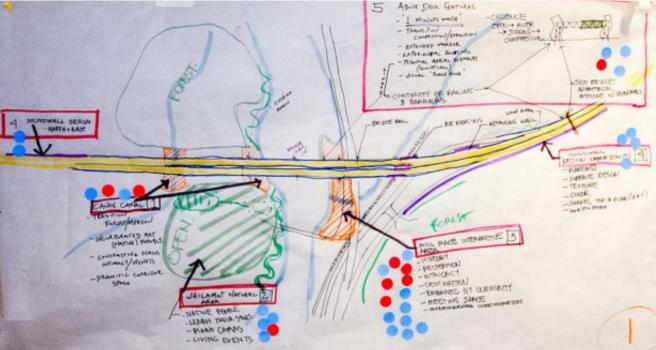


PAGE 18 FEBRUARY 2009



## LANDSCAPE ENHANCEMENTS

- Camas meadow
- · Riparian enhancements



## LANDSCAPE ENHANCEMENTS

• Riparian enhancements

PRESERVE, ENHANCE +

RECONSTRUCT THE RIPARIAN

EDGE OF THE RIVER

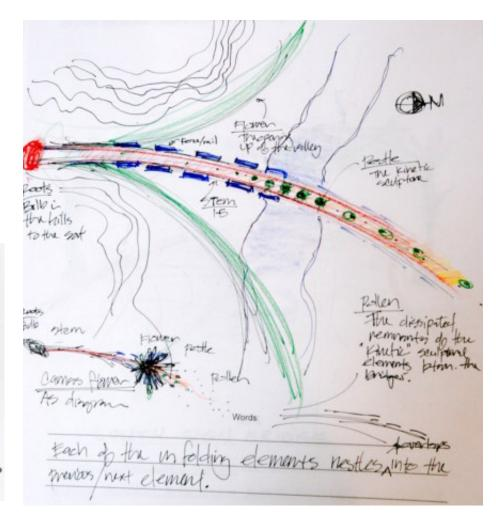
(COTTON WOOD PLANTING +

STRENGTHENING THE UISUAL

EFFECT.

PROVIDE HABITAT FOR


- FLORA + FAUNA
- NATURAL CORRIDOR CONNECTING COMMUNITIES



PAGE 20 FEBRUARY 2009



## NORTHBOUND I-5 SIGN BRIDGE

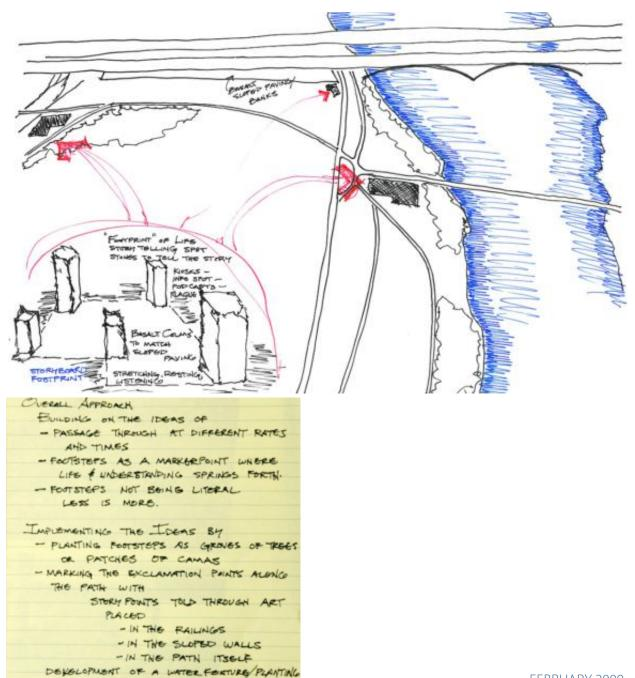


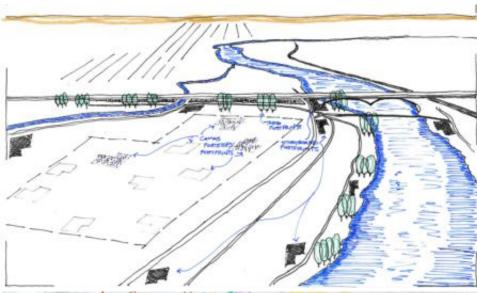
- O RESPECT THE BEAUTY OF THE BRIDGE
  - A LIGHT TOUCH
  - THE BRIOGE IS THE THING"
  - NO ABOVE DECK ELEMENTS

    BETWEEN THE ENDS OF THE

    SPAN
  - USE FIBER OPTICS TO TRACE THE ARCHES OF THE SPAN

## NORTH BANK INTERPRETIVE AREA






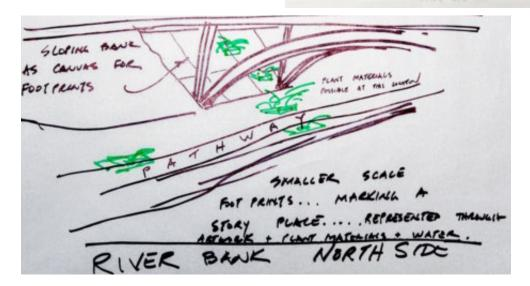
## NORTH BANK INTERPRETIVE AREA



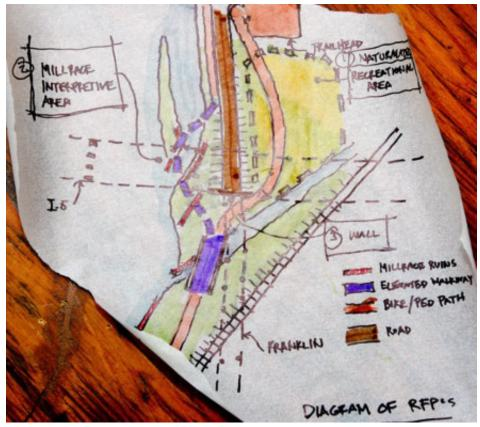
## NORTH BANK INTERPRETIVE AREA








Text: raccoon tracks cross several paths, show the animal journey to the river to wash its food, the user notices the tracks over several visits, eventualy ties them together with the stone by the river that depicts the food the raccoon washes kamas or grass footprints



## MILLRACE INTERPRETIVE AREA



## MILLRACE INTERPRETIVE AREA

2.) Millvace Interpretive Kres.

Layers of History - Natural

- Human Built

- Human Remade / removed.

- Postovation @ present.

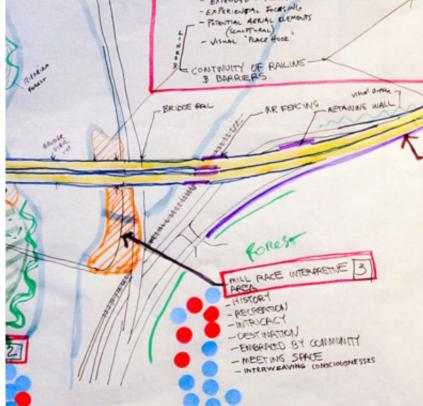
Elevated Passage way

interaction of the Artifacts

integral interpretive Art elements provide interpretive thread - visual metaphor vs. sign plopped down.

Delicate Footprint, Human scale.

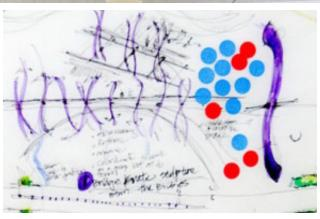
1 - INTERPRETIVE CENTER
- COMMUNICATE THE HISTORY
OF THE SITE

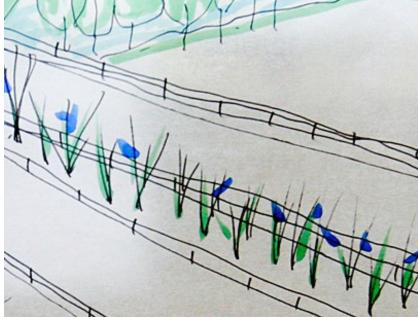


PAGE 26 FEBRUARY 2009



## *I-5 MEDIAN SCULPTURE*





## MATERIAL REUSE



D'kinetic Bridge Soulptine

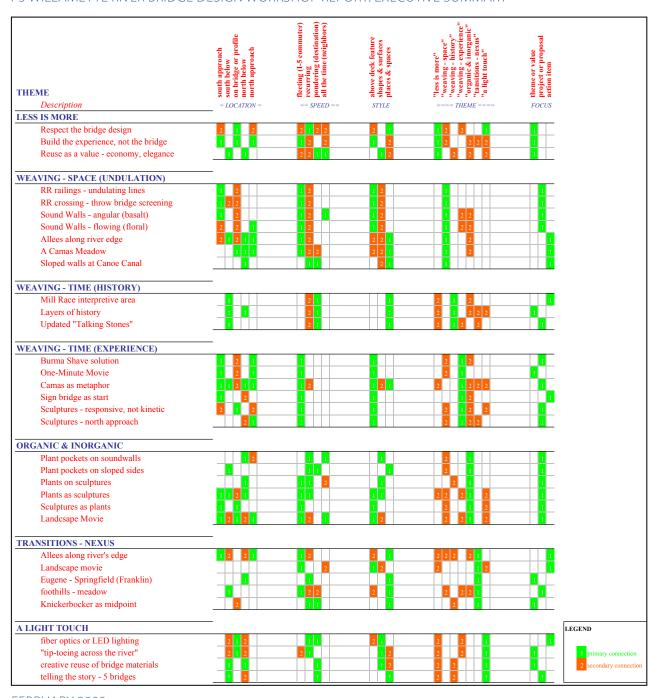
3 Grove of Columns - Saluged from temp tridge,

3 Modern "Talking Stane" - Steel Col. Jacket

6 Green Wall — Broket Weave Undulates

6 Vegetative transation Allegis of Poplar (Smith) Conifors (South)

PAGE 28 FEBRUARY 2009



#### **SUMMARY MATRIX**

The design workshops generated hundreds of ideas. The participants and the organizers paid special attention when an idea recurred. At left is a matrix that shows how ideas began to form clusters. The hope from the start was to discover the unifying ideas that will honor and animate the place. On this page is a glimpse of how those unifying ideas first began to emerge.

1-5 Illamette River
Bridge

Eugene & Springfield