City of Lebanon Parks Master Plan

Report Prepared For: City of Lebanon

Prepared by: Community Planning Workshop

> Community Service Center 1209 University of Oregon Eugene, OR 97403-1209 Email: cpw@uoregon.edu http://darkwing.uoregon.edu/~cpw

March 2006



Community Planning Workshop

Special Thanks & Acknowledgements

The City of Lebanon wishes to thank the individuals who were involved with this project: City Staff, City Council, interviewees, residents who attended the community workshops, and individuals who completed the Lebanon Parks Survey. Specifically, the City of Lebanon wishes to thank the following people for their assistance, input, and recommendations: Rod Sell, Maintenance Services Division Manager; Jim Ruef, Public Works Director; and Cecil Bridge, Maintenance Services Division Supervisor. The City also wishes to thank the Parks Committee/Tree Board for their input and review of the Plan:

Ronn Passmore Sally Skaggs Bruce Edwards Joan Williams Bob Elliott, City Councilor John Dinges Stan Usinger Linda Kaser Patricia Dunn, Advisory member of Parks Committee Jay Neil, Advisory member of Parks Committee/Tree Board Ken Toombs, Mayor Shannon Muskopf, Maintenance Services Division Secretary

The City also wishes to thank the student research team from the University of Oregon's Community Planning Workshop who prepared this plan.

CPW Staff

Research Team:

Kate Bodane Melissa Cohen Morgan Ellis Beth Goodman Jonathan Pheanis Renuka Vasepalli Danielle Zeghbib

Project Coordinator:

Colin McArthur

Faculty Advisor:

Robert Parker, AICP

Table of Contents

EXECUTIVE SUMMARYI
CHAPTER 1 INTRODUCTION1
CHAPTER 2 COMMUNITY SETTING9
Location9Population Trends9Age Characteristics11Housing Trends12Economic Characteristics14Summary15
CHAPTER 3 LEBANON PARKS INVENTORY 17
Park and Recreation Facility Inventory17City of Lebanon Park Inventory20School District Facilities28Private Parks and Miscellaneous Facilities30Park and Recreation Facilities in the Vicinity31Recreation Providers31Summary of Facilities31Park Classifications35Service Areas42Level of Service (LOS) Analysis44
CHAPTER 4 NEEDS ASSESSMENT
Outdoor Recreation Participation Trends
CHAPTER 5 PARK DESIGN GUIDELINES 67
General Design Elements
CHAPTER 6 GOALS, OBJECTIVES, AND RECOMMENDATIONS
Goals
CHAPTER 7 PARK SYSTEM IMPROVEMENTS

System Improvements	101
Capital Improvements Plan (CIP)	120
Parkland Acquisition	121
Park System Improvements Summary	124
CHAPTER 8 FUNDING STRATEGY	125
Current Budget and Future Funding Needs	126
Recommended Funding Strategies	
APPENDIX A FACILITIES BY PARK	A-1
APPENDIX B LEBANON PARKS SURVEY RESULTS	. B-1
APPENDIX C PARKS AND RECREATION FACILITIES AND	
PROVIDERS	. C-1
APPENDIX D FUNDING INFORMATION	. D-1

Executive Summary

Lebanon is growing. As the population expands, new residents will create additional demand for parks and recreation facilities. The Lebanon Parks Master Plan is intended to guide development of the municipal parks system for the 20-year period between 2006 and 2026.

This 2006 Parks Master Plan is an update to the 1993 Parks Master Plan. A parks master plan is a long-term vision and plan of action for a community's park system. Currently, Lebanon has 20 parks facilities—15 developed and five undeveloped. This plan identifies strategies and techniques for operation and development of parks, land acquisition, and funding. Through this plan, the City of Lebanon intends to continue improving the level and quality of its parks to meet the needs of current and future residents.

The Plan guides future development and management efforts for the Lebanon park system over the next 20 years. This Plan:

- Provides an inventory of existing parks and an analysis of appropriate park classifications and standards;
- Identifies current and future park needs using input from the community as well as technical data;
- Provides a capital improvement program (CIP) that enables the City to achieve its goals;
- Creates a strategy for short and long-term land acquisition; and
- Identifies potential funding techniques and sources to implement the CIP.

The Executive Summary highlights existing facilities; key community needs; goals and actions; park improvements and acquisitions, and the funding strategies described in the Lebanon Parks Master Plan.

Park Inventory

A critical aspect of planning for the future of a city's park system is conducting an inventory and condition assessment of existing parks and open space. The City currently owns 15 developed parks and five undeveloped parks. The inventory, including an assessment of conditions at each park, is presented in Chapter 3. Table ES-1, below, shows park facilities by name, classification, size and ownership.

Developed Sites	Acres	Activity/Facilities
Academy Square Park	7.48	Pathways, open play area
Bob Smith Memorial Park	7.70	Youth baseball fields (3), restroom
		building, playground, parking
Booth Park	2.36	Youth baseball/softball field, picnic
		shelter, picnic tables (10), playground
Century Park	6.25	Softball field, soccer field, playground
-		areas (2), lighted basketball courts (2),
		lighted tennis courts (3), shelter
		building, recreation building, restrooms,
		picnic area, open play area, pathway
Christopher Columbus Park	3.26	Playground area, shelter building,
		basketball court, open play area,
		pathway
City Hall	0.39	Landscape area
Gills Landing	6.23	Boat ramp, boat dock, open play area,
		parking, RV park, group camping area,
		showers.
Jaycee Park	0.69	Restrooms, playground, open play area
Mural Park	0.08	Landscaped plaza
Library Park	0.44	Mini amphitheater, open area
Pioneer Cemetery Park	2.60	Lighted trails, historic area
Ralston Square Park	2.49	Gazebo, picnic area, restroom, open
		play area, concrete walkways, holiday
		event space
River Park	24.87	Restroom, picnic shelter, multi-use
		field, playground area, picnic area,
		horseshoe area, parking areas
Santiam Travel Station	1.37	Kiosks, parking, landscape area
Santiam School Park	5.37	Baseball field, soccer fields, gravel
		parking area
Total Developed Sites	71.58	
Undeveloped Sites	Acres	-
Carroll Park	0.40	Undeveloped
Had Irvine Park	1.38	Unimproved trails, gravel drive, gravel
		parking, riparian restoration
Porter Street Park	1.42	Undeveloped
Santiam Riverfront	5.42	Primitive trail, bench
Project Walden		Undeveloped
Total Undeveloped Sites	162.47	
Total City-owned Sites	234.05	

Table ES-1. Park Inventory

Source: Community Planning Workshop (CPW), City of Lebanon 2005

Community Needs Assessment

The Lebanon Parks Master Plan includes an assessment of community needs based on local demographic, economic, and recreation trends, a household survey, and two community workshops. Parks and recreation facilities are important to communities, and to the residents of Lebanon in particular. Therefore it is not surprising that many residents see opportunities for improvement in the park system. After reviewing recreation trends, survey results, and input from the community workshops, several key park facility needs emerge. These include the need to:

- Increase community awareness
- Provide a range of park types
- Increase connectivity through pedestrian and bicycle trails
- Enhance park amenities
- Enhance park maintenance
- Provide park facilities for all age groups
- Enhance ADA accessibility
- Ensure adequate funding

Goals

The Parks Master Plan identifies nine goals that define system priorities and guide implementation.

- *Goal 1: Parks Planning.* Establish a coordinated process for park planning, park acquisition and development that involves citizens and community groups.
- *Goal 2: Park Design.* Provide an environment in all the City's park facilities that is conducive to user safety, health, enjoyment, and wellbeing, through design and management efforts.
- *Goal 3: Park Maintenance and Operation.* Manage and operate all sites to maintain a safe and clean parks system.
- *Goal 4: Parkland Acquisition.* Acquire additional parkland to ensure that all areas of the City are adequately served by park facilities.
- *Goal 5: Natural Resources and Open Space.* Acquire and preserve natural areas and open space with unique ecological and regional significance.
- *Goal 6: Trails and Pathways.* Develop pedestrian paths and trails along street rights-of-way, utility corridors, greenways, rivers, and park access routes linking open spaces, residential neighborhoods, existing parklands, places of commerce, public facilities, civic buildings, and school sites.
- *Goal 7: Safety.* Provide park facilities that are safe for the enjoyment of the entire community.
- *Goal 8: Park Awareness.* Develop and implement park awareness strategies to educate and inform residents and visitors about the park system.

Park Improvements

The Lebanon Parks Master Plan identifies system improvements as well as capital improvements for specific parks. The system improvements include the development of community and event facilities, team sports facilities, new parks, and a trail system.

The Capital Improvement Program (CIP) identifies park improvements and estimates costs for the ten-year period between 2005 and 2015. Park improvements, for developed parks, included in the capital improvement program focus on improving landscaping, bringing parks up to the City's park design standards, improving play and restroom structures, and providing improved picnic facilities. The CIP also includes projects to be included in the upgrading/improvement of currently undeveloped parks.

The Parks Master Plan is implemented, in part, through the Parks Capital Improvement Program (CIP). Because of its dynamic nature, the CIP is incorporated as a separate document. The Parks CIP will be reviewed on an annual basis by staff and the Parks Advisory Committee as part of the City of Lebanon's 5-year Capital Improvement Program.

The 2006 Lebanon Parks Master Plan also includes a comprehensive citywide trails plan. The trails plan identifies more than 60 trail segments that the City envisions developing over the 20-year planning period. Estimated costs of the trail system are approximately \$8.8 million.

Land Acquisition

Acquiring new parkland is paramount in developing and maintaining the Lebanon park system. The City will need to acquire parkland to meet the needs of the growing community. Acquiring open space, connector and trail routes are also critical to the function of the park system.

The Parks Master Plan's Land Acquisition Strategy provides the framework for maintaining and expanding the parks system to meet the needs of the growing population. According to the Parkland Acquisition Strategy, the City will need to acquire and develop approximately 20 more acres of parkland by 2025 to meet desired service levels. The strategy identifies key acquisition areas within the City and to the north, northeast, east, and south of the City, as well as acquisition criteria.

The Open Space Acquisition Strategy describes the rationale for acquiring open space and establishes criteria for acquisition. The Trails Plan outlines the basis for acquiring trails and connectors, establishes criteria for acquisition, and identifies numerous potential trails and connectors.

Funding

Acquisition and development of new parklands and the trail system will constitute the majority of the City's park expenditures over the next 20 years. Based on the proposed development program and estimated costs to implement the proposed improvements, the City will need to spend approximately \$16 million on its park system over the next 20 years. The actual costs to the City of acquisition and development of new parks can be reduced through mandatory dedication policies, partnerships, and land donations, trusts, and easements.

This Parks Master Plan establishes a vision for the future park system in Lebanon. This vision, however, is meaningless if the City cannot secure the funds to achieve the vision. Lebanon needs to identify and pursue a variety of short and long term funding strategies to fulfill its park system goals. Moreover, strategies are also needed to help the City implement the recommended land acquisitions and facility improvements.

The City should pursue a funding strategy that includes a variety of sources including grants, donations, and partnerships, as well as bonds and SDC revenues. The Plan specifically recommends that the City continue to monitor the SDC assessment rates; pursue grant opportunities for capital improvement projects, trails, and land acquisition; develop partnerships within the community; develop relationships with landowners; evaluate the feasibility of bond measures; and employ measures to reduce acquisition, development, and operational costs.

Summary

Completion of this plan update is an important step toward the fulfillment of the City's Park System Vision and Goals. With careful attention, Lebanon Parks will continue to improve local resident quality of life while adequately planning for the future park needs of the growing community.

Chapter 1 Introduction

Lebanon is growing. As the population expands, new residents will create additional demand for parks and recreation facilities. The Lebanon Parks Master Plan is intended to guide development of the municipal parks system for the 20-year period between 2006 and 2026.

This 2006 Parks Master Plan is an update to the 1993 Parks Master Plan. A parks master plan is a long-term vision and plan of action for a community's park system. Currently, Lebanon has 20 parks facilities—15 developed and five undeveloped. This plan identifies strategies and techniques for operation and development of parks, land acquisition, and funding. Through this plan, the City of Lebanon intends to continue improving the level and quality of its parks to meet the needs of current and future residents.

Why Planning for Parks Is Important

Parks can have a variety of forms and functions. In general, a park is an area set aside for use by the public. Park activities include passive and active recreational activities as well as the preservation of open space, wildlife habitat, and historical and cultural resources. Parks also serve aesthetic purposes and create gathering spaces for public activities and events. Parks are outdoor spaces where children and adults play and distance themselves from the stresses of life. Parks can range in size and form from small landscaped public squares and plazas within a city to large, rural tracts of land set aside for recreational and environmental purposes.

Open space lands are lands usually set aside for the preservation of natural resources, protection of wildlife habitats and sensitive areas, and for the retention of visual aesthetics and buffers. These areas are usually less developed than parks and, depending on location, can contain such facilities as trails for hiking and wildlife viewing. Preservation of open space also enhances a community's livability and character.¹

Parks provide health and psychological benefits to residents of a community. Parks are spaces where people can participate in active, outdoor activities, which encourage increased activity and

¹ Mertes, James D. and James R. Hall. *Park, Recreation, Open Space and Greenway Guidelines.* 1996. National Recreation and Park Association.

can help reduce the risks of weight-related health problems.² Secondly, the trees and plants in the park help clean the air and soil from environmental contaminants, decreasing potential harm to residents.³ A well-designed park encourages people to leave the solitude of their homes and make more social connections. Parks provide opportunities for residents of different generations and social classes to mix, strengthening community bonds.

New to this plan is the addition of a connecting trail system that provides easy access to recreational opportunities within the urban boundary and beyond. Land and water trails are included. Trails and the recreation they provide improve the health and wellness of the community while building community vision. Trails and greenways positively impact individuals and improve communities by providing not only recreation and transportation opportunities, but also by influencing economic and community development.⁴ Some of the many trail and greenway benefits include:

- Recreational value and health benefits
- Transportation enhancement and safety benefits
- Economic benefits
- Educational benefits
- Environmental benefits
- Preserving our history and culture.

Key elements of the plan align the needs of the community with goals identified in the Oregon State Parks Planning tool, the Statewide Comprehensive Outdoor Recreation Plan (SCORP) which was revised in 2004. The SCORP plan and the studies developed during its inception identified recreational needs in all areas of the state and set goals and criteria to help grant administrators award funding to meet those goals.

Parks can also improve property values. Studies have shown that there is a statistically significant link between location of parks and property values. A study of housing values in Boulder, Colorado, found that property values increased by \$4.20 for each foot closer

² American Diabetes Association Website. Online; available: <u>http://www.diabetes.org</u>. Accessed April 16, 2005.

³ United States Environmental Protection Agency Website. Online; available: http://www.epa.gov. Accessed April 16, 2005.

⁴ For more information on trails and trail benefits including benefits and bibliographies can be found on the Oregon Statewide Trail Planning Website at: http://www.prd.state.or.us/trailsplanning_benefits.php.

the property was to an open space.⁵ In summary, parks provide a broad range of community benefits.

The Parks Planning Process

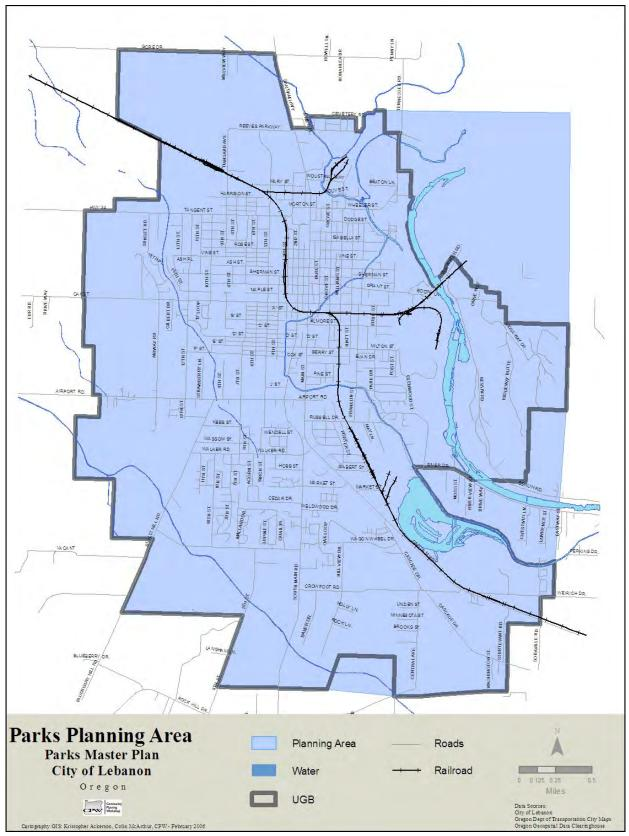
Planning for parks ensures the City can recognize and meet the changing park and recreation needs of the community. Parks planning identifies potential areas for future parkland and open space and suggests methods for securing and funding these areas. Parks planning works with the community to determine the best way to plan for the future.

The Lebanon parks planning process focused on a planning area consisting of the current Urban Growth Boundary (UGB) plus selected areas outside the UGB (see Map 1-1). The Plan considers areas outside of the current City limits since the City is currently experiencing rapid growth and will likely expand within the twenty year planning period.

The parks planning process used in creating this Plan followed a "systems approach" recommended by the National Recreation and Parks Association (NRPA). A systems approach "places importance on locally determined values, needs, and expectations. The systems planning approach is defined as the process of assessing the park, recreation, and open space needs of a community and translating that information into a framework for meeting the physical, spatial and facility requirements to satisfy those needs."⁶ The guidelines from the NRPA are adapted to Lebanon's unique local characteristics and needs through a combination of community input and technical analysis. The Parks Master Plan can also be integrated into other planning decisions and strategies addressing other community needs.

⁵ Walker, Chris. "The Public Value of Urban Parks." *Beyond Recreation: A Broader View of Urban Parks.* 2004.

⁶ Mertes and Hall, pp. 12-14.



Map 1-1. Lebanon Parks Planning Area

Source: Community Planning Workshop (CPW) 2006

The parks planning process used to update the Lebanon Parks Master Plan had five steps:

Step 1 is to inventory existing parks. The inventory identifies existing park facilities, assesses general park condition, lists existing improvements, and identifies needed maintenance or additions.

Step 2 is a determination of level of service, usually expressed as acres of developed parkland per 1,000 residents.

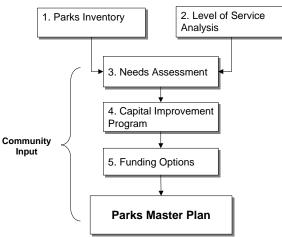
Step 3 is to conduct a needs assessment. This step focuses on identifying key needs in the community, drawing from demographic and recreational trends and community input. The needs assessment considers factors such as population growth, demographic characteristics, and activity participation trends to identify the types of facilities needed by current and future residents.

Step 4 is to create a capital improvement program (CIP) and land acquisition plan using the inventory of existing facilities, level of service, and needs identified in steps one through three. The CIP identifies and prioritizes projects the City will implement to meet park needs over the first ten years of the plan. The land acquisition plan identifies targeted areas for land acquisition to ensure adequate service of areas within the City in the future.

Step 5 is to identify potential sources and methods of acquiring funds for new park creation and maintenance and improvements to existing parks. These five steps lead to the creation of the Parks Master Plan.

Figure 1-1 summarizes the process used to develop the Lebanon Comprehensive Parks Master Plan.

Figure 1-1. The Parks Planning Process



Source: Community Planning Workshop (CPW)

The Lebanon parks planning process relied heavily on the input and suggestions of residents. As is common in most complex planning processes, there are a large number of resident interests to take into account. The "stakeholders" in the Lebanon parks planning process include:

- The residents of Lebanon
- Lebanon City Council
- Lebanon Parks Committee/Tree Board
- Lebanon School District
- Local recreation service providers

The Lebanon Parks Plan used two primary methods for gathering input from the community: (1) a household survey mailed to randomly selected residents of Lebanon and, (2) community workshops conducted with students from the Community Services Consortium and members of the community.

The 2005 Parks Master Plan is the result of this planning process. The Plan expresses a cohesive and achievable synthesis of ideas from community members, stakeholders, and technical advisors. The outcome is a long-term vision for Lebanon's parks and recreation with clear and flexible paths for achievement.

Purpose of this Plan

Parks and open spaces provide key public services to meet the recreational needs of a community and enhance quality of life. Providing adequate parks can be a challenge. Lebanon must allocate limited resources amongst a range of city services. Planning for parks helps identify system priorities and match them with available resources to efficiently balance the community's competing service needs.

Lebanon residents currently enjoy a high standard of living in a semi-rural setting. Views of open spaces, mountains, and other scenic amenities are visible from within the City. Since Lebanon is growing rapidly, the community is concerned about maintaining its scenic qualities and expanding its outdoor recreation possibilities to meet community needs. This Plan guides future development and management efforts for the Lebanon park system over the next 20 years. This Plan:

- Provides an inventory of existing parks and an analysis of appropriate park classifications and standards;
- Identifies current and future park needs using input from the community as well as technical data;
- Identifies a level of service standard that is suitable for the needs of Lebanon;

- Creates a strategy for short-term and long-term land acquisition; and
- Identifies potential funding techniques and sources to execute the CIP.

A 10-year capital improvements program (CIP) was developed as part of the parks master plan update. The Parks Master Plan is implemented, in part, through the CIP. Because of its dynamic nature, the CIP is incorporated as a separate document. The Parks CIP will be reviewed on an annual basis by staff and the Parks Advisory Committee as part of the capital improvements and budgeting process.

In summary, the Plan is an articulation of Lebanon's vision for its park system and strategies for achieving the vision. Moreover, revisions to the plan ensure its continued success as a working tool to help create a Parks system that meets the needs of the community well into the future. Reviews should occur at five-year intervals.

Organization of this Plan

The remainder of this Plan is organized as follows:

Chapter 2: Community Setting - This chapter provides information on the socio-economic and demographic characteristics of Lebanon, Linn County, and Oregon.

Chapter 3: Lebanon Parks Inventory - This chapter includes an inventory and condition assessment of existing park facilities, the park classification system, and 2005 level of service. Maps of the park system are included in this chapter.

Chapter 4: Needs Assessment – This chapter is an assessment of the community's needs and desires. Information for this chapter was gathered from US Census data, the household survey, community workshops, and data from the Oregon Department of Parks and Recreation and National Sporting Goods Association.

Chapter 5: Park Design Guidelines – This chapter presents design standards that apply to the acquisition and/or development of parks, open space areas and trail systems.

Chapter 6: Goals, Objectives, and Recommendations – This chapter presents a set of goals and objectives that provide a framework for developing the parks plan and capital improvement program and recommendations for addressing identified needs and meeting goals and objectives.

Chapter 7: Park Improvements – This chapter details system-wide improvements, including trail and connectivity enhancements; describes the framework for development and review of the capital

improvement program; and provides conceptual park development plans.

Chapter 8: Funding – This chapter details techniques for acquiring funds and sources of funding available to the City.

Appendix A: Facilities by Park – Includes an updated matrix of facilities by park.

Appendix B: Lebanon Parks Survey Results – Includes survey methodology and detailed survey results.

Appendix C: **Parks and Recreation Facilities and Providers** – Includes a list of parks and recreation facilities and providers within and in the vicinity of Lebanon.

Appendix D: Funding Strategies – Provides detailed information on funding and land acquisition strategies, including relevant contacts.

Chapter 2 Community Setting

The size and characteristics of Lebanon's population help determine the number and type of parks needed. This chapter introduces Lebanon's physical landscape, discusses key socioeconomic characteristics of the population, and presents development trends in the city. Understanding these characteristics and trends will enable the City to plan for the recreational needs of present and future residents. All of these factors should be considered when siting future park facilities, developing existing parklands, and prioritizing capital improvement projects.

Location

The City of Lebanon is located in Linn County at the edge of the foothills of the Cascade Mountains in the Mid-Willamette Valley. The City is positioned at the junction of U.S. Highway 20 (Santiam Highway) and Oregon Highway 34 (Tangent Street). The City is well connected with other parts of Willamette Valley by highway and rail lines and waterways. There is also a small commercial airport on the western edge of the City.

The City of Lebanon is essentially divided into two distinct areas by the South Santiam River which flows along the eastern edge of the City. The largest area, located west of the river, is relatively flat with moderate hills. The elevation of the City is 347 feet. In contrast, the area on the east side of the river includes Ridgeway Butte, with moderate to steep hillsides that flatten out towards the edge of the river. The lands adjacent to the river's edge lie within the floodplain and they are susceptible to erosion. In addition to the river, there are several other waterways in the city that potentially provide recreational opportunities; these include Burkhart Creek, Oak Creek, Marks Slough, Hospital Slough, Albany-Santiam Canal and Cheadle Lake.

The climate in the City of Lebanon is characterized by warm, dry summers and mild wet winters, which is typical of central Willamette Valley communities. Average winter temperatures are around 40° F and summer daytime temperatures typically fall between 65° and 80° F. Precipitation ranges from January, when an average of 18 days see rainfall, to July where 3 days with rainfall is typical; annual rainfall averages a total of 53 inches.

Population Trends

The City of Lebanon had a population of 13,550 residents in 2004, according to estimates by the Population Research Center at Portland State University. Lebanon grew rapidly during the 1990s—

adding about 2,000 new persons between 1990 and 2000. Moreover, Lebanon grew faster than Linn County since 1990. Table 2-1 shows the population change in Lebanon and Linn County from 1900 to 2004.

	Ci	ty of Lebano	Linn County			
		Increase	Increase	_	Increase	Increase
Year	Population	(Number)	(Percent)	Population	(Number)	(Percent)
1900	922			18,603		
1910	1,820	898	97.4%	22,662	4,059	21.8%
1920	1,805	-15	-0.8%	24,550	1,888	8.3%
1930	1,851	46	2.5%	24,700	150	0.6%
1940	2,729	878	47.4%	30,485	5,785	23.4%
1950	5,873	3,144	115.2%	54,317	23,832	78.2%
1960	5,858	-15	-0.3%	58,867	4,550	8.4%
1970	8,695	2,837	48.4%	71,913	13,046	22.2%
1980	10,413	1,718	19.8%	89,495	17,582	24.4%
1990	10,950	537	5.2%	91,227	1,732	1.9%
2000	12,950	2,000	18.3%	103,069	11,842	13.0%
2004	13,550	600	4.6%	106,350	3,281	3.2%
Change, 1990-2004						
Number	2,600			15,123		
Percent	23.7%			16.6%		

Table 2-1: Change in population in Lebanon and Linn County,1990, 2000 and 2004

Sources: U.S. Census Bureau, Summary File 1 (SF 1) and Summary File 3 (SF 3)

According to the *Lebanon Urbanization Study* (ECONorthwest, 2004), the City's coordinated population forecast is 19,597 persons in 2025 (Table 2-2). Thus, Lebanon will increase by 6,457 persons between 2003 and 2025—or an average annual rate of about 1.8%.

		Change			
Year	Population	Number	Percent		
2000	12,950	-	-		
2002	13,110	160	1.2%		
2003	13,140	30	0.2%		
2005	13,961	821	3.1%		
2010	15,196	1,235	1.8%		
2015	16,540	1,344	1.8%		
2020	18,004	1,464	1.8%		
2025	19,597	1,593	1.8%		
Change 2003 - 2025					
Number	6,457				
Percent	49.1%				
AAGR	1.8%				

Table 2-2. Historical and forecast population, Lebanon City Limits, 2000-2025

Source: Lebanon Urbanization Study, ECONorthwest, 2004

The implication of future population growth is increased demand for public infrastructure—including parks. In short, by 2025 the existing parks system will be servicing a substantially larger population than Lebanon's current population. Lebanon will need to develop new parkland during this period if it desires to maintain the current level of service. Estimates of Lebanon's future parkland needs based on these estimates are presented along with the level of service analysis in Chapter 3.

Age Characteristics

To meet the demands on the park system by both current and future residents, it is instructive to consider the population's age distribution. Residents of different ages have different recreational needs and desires. Thus, the age distribution and aging trends of a community should influence the facilities and amenities offered in the parks.

The age distribution in 2000 for Lebanon and Oregon is presented in Figure 2-1. The data show that Lebanon has a smaller proportion of residents between 18 and 65 than the state as a whole. The number of children in Lebanon is roughly consistent with the state average. Moreover, Lebanon has a higher proportion of residents over age 65 when compared to the state. Thus, the City should include efforts to provide facilities suited to the community's youth and elderly as a part of the parks system.

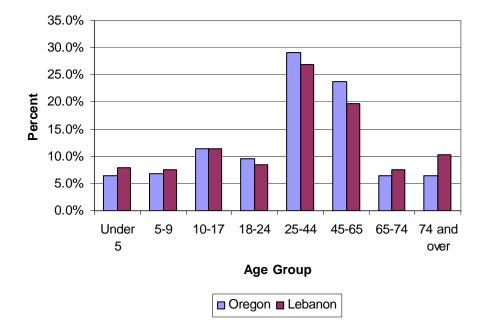


Figure 2-1. Age Distribution of Lebanon, Linn County and Oregon, 2000

Source: U.S. Census Bureau, 2000, Summary File 1 (SF 1)

The age distribution of Lebanon's population shifted between 1990 and 2000. Table 2-3 shows (1) that all age groups experienced a net increase between 1990 and 2000, and (2) that all of the age groups except the 45-64 group lost share. This indicates that the 45-64 age group grew faster than any other age group relative to the city's total population.

	19	90	2000		Change		
Age Group	Number	Percent	Number	Percent	Number	Percent	Share
Under 20 years	3,401	31%	3,818	29%	417	12.3%	-1.6%
21 to 44 years	3,644	33%	4,276	33%	632	17.3%	-0.3%
45 to 64 years	1,870	17%	2,557	20%	687	36.7%	2.7%
65 years and over	2,035	19%	2,299	18%	264	13.0%	-0.8%
Total	10,950	100%	12,950	100%	2,000	18.3%	0.0%

Table 2-5. Age Distribution, City of Lebanon, 1990 and 2000

Source: U.S. Census Bureau, 2000, Summary File 1 (SF 1)

Housing Trends

Housing characteristics, including the type, location, and rate of housing developments, are important variables in determining where future parks should be located. Moreover, this data is useful for parks planning because it gives insight into the potential funding base coming from property taxes and systems development charges. The 2000 U.S. Census reports that there were 5,484 housing units in Lebanon, with 92.4% occupied and 7.6% vacant. Of the 5,069 occupied units, 61% are owner occupied and 39% are renter occupied. The ratio of owner/renter occupied housing units is slightly lower than that of Linn County, which has a 68% owner occupancy rate.

Although the percent of owner-occupied homes in Lebanon did not change significantly between 1990 and 2000, there has been substantial building activity. Figure 2-2 shows the building permits issued for housing development between 1980 and 2003. Between 1980 and 1992, the City issued an average of 26 residential building permits each year. The number of residential building permits issued increased substantially in 1993, and have averaged more than 100 annually since 1994.

The increase in building is probably related to a robust economy in the mid-Willamette Valley during the 1990s, and the cost of housing in Lebanon relative to other cities in the area. The data also show a decrease in the number of residential permits issued during the 2000-2002 period. This dip can be attributed to economic conditions during that period. Permits issued rebounded in 2003 to nearly 140—the highest number ever recorded in Lebanon. These numbers further support the implication of the population growth projections—that Lebanon will have increased demand for parks in the future and will need to develop parks in order to meet the current need and maintain the present level of service.

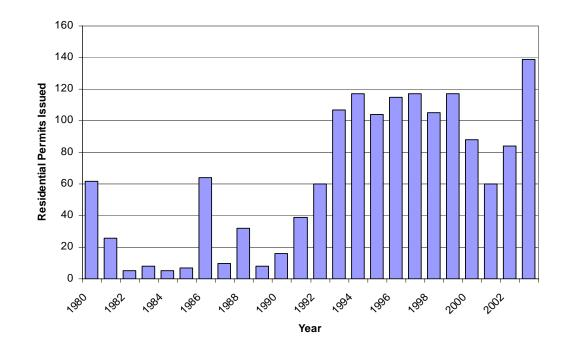


Figure 2-2. Building Permits issues for housing in Lebanon, 1980 – 2003

Source: Lebanon Urbanization Study, ECONorthwest, City of Lebanon, June 2004

Economic Characteristics

Household income is another important aspect of the community to consider when planning for parks. The economic well being of residents impacts their ability to support the park system through bonds, levies, and system development charges. Parks have also been shown to influence property values. In addition, they provide affordable locations for community events and family gatherings.

In 2000, the Census reported the median income for a household in the City of Lebanon was \$31,231, and the median income for a family is \$37,818. These figures are below both Linn County and the state of Oregon, which respectively had median household incomes of \$37,518 and \$40,916 in 2000.

With respect to employment, according to the *Lebanon Urbanization Study* (2004) the sectors that dominated 2002 employment in the Lebanon area are Services (1,567), Retail Trade (1,305), Manufacturing and Mining (1,062), and Government (883). Together these sectors compose over 75% of total covered employment in the Lebanon area.

The *Lebanon Urbanization Study* further states that at the industry level (multiple industries are included in each sector), the individual industries with the largest level of 2002 employment in the Lebanon area were Health Services (789), Lumber and Wood Products (551), Eating and Drinking Places (453), and Special Trade Contractors

(401), Other and Miscellaneous Retail (368). Together these industries accounted for 2,562 jobs or 40% of total covered employment in the Lebanon area. A review of these ES-202 records allows a more detailed description of the large employment sectors and industries:

- Health Services employment in the Lebanon area is dominated by the Lebanon Community Hospital and establishments near the Hospital.
- Employment in the Lumber and Wood Products industry is dominated by a few large mills in the Lebanon area, but there are also several Lumber and Wood Products firms in the Lebanon area that employ over 10 people each.
- Eating & Drinking Place employment is spread among 35 employers with an average of 13 employees each; none of these employers had over 50 employees in 2002.
- Only seven firms in the Special Trade Contractors have more than 10 employees, while the remaining 55 firms have fewer than 10 employees.
- Wal-Mart is a large employer in the Lebanon area and is the largest employer in the Other and Miscellaneous Retail industry.
- Employment in the Government sector is dominated by employment in local schools.⁷

Summary

Lebanon is a growing community. By 2025, the population is anticipated to grow by 45% to 19,597. A larger population will put more pressure on the existing park system and increase demand for the development of new park facilities.

Lebanon's population is aging. The pre-retirement cohort (45- 64 years) is growing at a faster pace than younger cohorts. These changing demographics should be considered in the parks planning process, as different ages group have different priorities for using parks.

Lebanon has a lower median household income and a higher poverty rate than Linn County and the State of Oregon. Poverty and income needs to be considered in the parks planning process, as they can affect the public's willingness to pay for new park facilities.

Demographic and economic trends should be periodically reviewed to ensure parks planning keeps pace with community needs.

⁷ Lebanon Urbanization Study, ECONorthwest, 2004.

Chapter 3 Lebanon Parks Inventory

A park and recreation facilities inventory, classification, and level of service analysis are important components of a parks master plan. These components characterize the existing park system and establish a framework that helps identify current and future park needs. This chapter contains the parks and recreation facilities inventory, a classification system for inventoried facilities, and an assessment of the current level of service (LOS) provided by the system.

Park and Recreation Facility Inventory

A critical aspect of planning for the future of a city's park system is to conduct an inventory and condition assessment of existing parks and open space. The inventory determines what facilities are available to the community as assesses what condition they are in. The inventory includes a description of all City-owned developed and undeveloped parklands and an evaluation of the condition of improvements in developed parks. In addition, the inventory provides information schools, civic and private recreation areas available to the public, as well as those parks that may be outside the community but are commonly used by Lebanon residents.

City staff, using a set predefined inventory criteria, undertook the inventory and condition assessment of park facilities. The inventory process also included a review of the inventory data from the 1998 Parks Master Plan, interviews with City Public Works staff, and field visits to each of the park sites.

City Parks

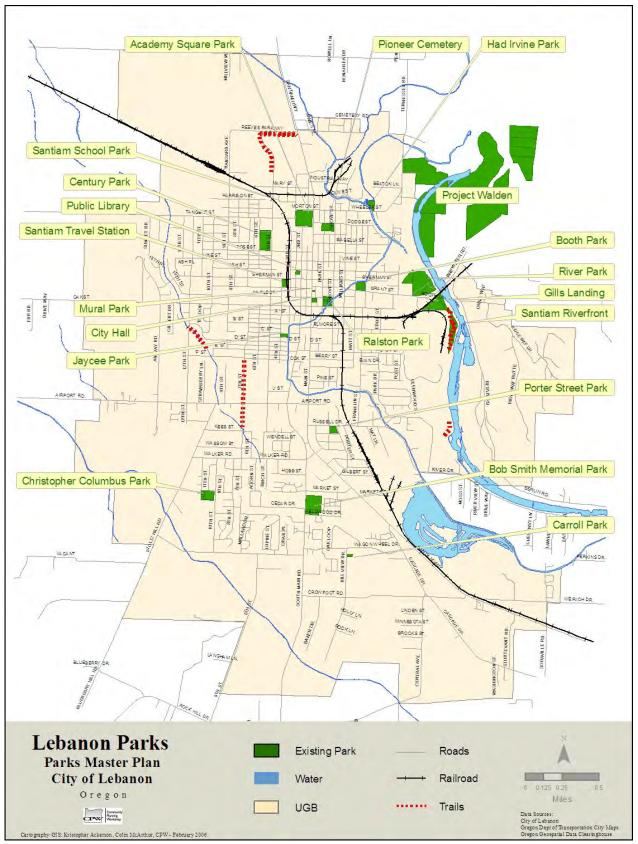
In 2005, Lebanon owned 15 developed park and recreation facilities and five undeveloped facilities. The City of Lebanon owns approximately 72-acres of developed parkland. In addition, the City owns 162-acres of undeveloped land, some of which may be developed for park uses. The majority of this land is contained in the approximately 150-acre Project Walden. Other undeveloped sites include Carrol Park (0.40-acres), Had Irvine Park (1.38-acres), Porter Street (1.42-acres), and 5-acres of frontage along the Santiam River (Santiam Riverfront).

Table 3-1 shows park facilities in the Lebanon planning area by site, area, and activities/facilities. Map 3-1 shows the location of park facilities.

Developed Sites	Acres	Activity/Facilities
Academy Square Park	7.48	Pathways, open play area
Bob Smith Memorial Park	7.70	Youth baseball fields (3), restroom
		building, playground, parking
Booth Park	2.36	Youth baseball/softball field, picnic
		shelter, picnic tables (10), playground
Century Park	6.25	Softball field, soccer field, playground
		areas (2), lighted basketball courts (2),
		lighted tennis courts (3), shelter
		building, recreation building, restrooms,
		picnic area, open play area, pathway
Christopher Columbus Park	3.26	Playground area, shelter building,
		basketball court, open play area,
		pathway
City Hall	0.39	Landscape area
Gills Landing	6.23	Boat ramp, boat dock, open play area,
		parking, RV park, group camping area,
		showers.
Jaycee Park	0.69	Restrooms, playground, open play area
Mural Park	0.08	Landscaped plaza
Library Park	0.44	Mini amphitheater, open area
Pioneer Cemetery Park	2.60	Lighted trails, historic area
Ralston Square Park	2.49	Gazebo, picnic area, restroom, open
		play area, concrete walkways, holiday
		event space
River Park	24.87	Restroom, picnic shelter, multi-use
		field, playground area, picnic area,
Constinue Travial Otation	4.07	horseshoe area, parking areas
Santiam Travel Station Santiam School Park	1.37	Kiosks, parking, landscape area
Sanuarii School Park	5.37	Baseball field, soccer fields, gravel parking area
Total Developed Sites	71.58	parking area
Undeveloped Sites	Acros	Activity/Facilities
Carroll Park	0.40	Undeveloped
Had Irvine Park	1.38	Unimproved trails, gravel drive, gravel
	1.00	parking, riparian restoration
Porter Street Park	1.42	Undeveloped
Santiam Riverfront	5.42	Primitive trail, bench
Project Walden	153.85	Undeveloped
Total Undeveloped Sites	162.47	
Total City-owned Sites	234.05	

Table 3-1. Summary of City Park and Landscaped Areas

Source: Community Planning Workshop (CPW), City of Lebanon 2005





Source: Community Planning Workshop (CPW) 2006

School District Facilities

Lebanon Community School District 9 owns approximately 115acres of land that can potentially serve as parkland during nonschool hours. Use of these facilities by the community is constrained by limited hours of availability and conflicts with school athletics. However, these facilities can provide a variety of passive and active recreation opportunities. The City has an established partnership agreement with the School District for shared use and maintenance of Pioneer School Park. Partnering with School Districts and private organizations may provide the City with an opportunity to expand recreational, social, and educational opportunities in an efficient and cost-effective manner.⁸

City of Lebanon Park Inventory

The City of Lebanon park inventory provides a detailed description of each park facility owned and maintained by the City. This section provides information on developed park facilities, undeveloped park facilities, and trails.

Developed Park Facilities

The City of Lebanon maintains 15 developed park facilities. Most (12) of the facilities are located north of Airport Road, while three of the facilities are located south of Airport Road. This section describes the size, location, amenities, and recommended improvements for each facility. Recommended improvements were



Academy Square Park pathways



Oak grove at Academy Square Park

compiled from observations made during the initial conditions assessment, information provided by City staff, issues and concerns identified during the community workshops, and the list of recommended improvements from the previous plan. The full inventory and conditions assessment worksheets are included as Appendix A.

Academy Square Park

Academy Square Park is a 7.48-acre special use area located at 65 Academy Street at the intersection of Main Street and the Corvallis-Lebanon Highway (Highway 34). The rectangular site fronts Main Street to the east and W Morton Street and SW Academy Street to the north and south respectively. The west side of the park is bordered by the Lebanon Senior Center and a historic school building containing two gyms. Currently, the gyms are proposed for renovation. The *Lebanon Facilities Master Plan* shows the west side of the park being utilized for a proposed civic building fronting Academy Square.

⁸ The City of Lebanon is not liable for activity or maintenance on school properties

The park contains some improvements including paved paths, benches, a monument, trees, lawn areas, an irrigation system, and lighting along Main Street. The southern portion of the park contains a grove of historic Oregon White Oaks.

Bob Smith Memorial Park

Bob Smith Memorial Park (formerly Weldwood Park) is a 7.70-acre community park located at 2889 South Main Road south of Market Street. The park is one of two large sports-oriented recreation facilities in Lebanon, with the other being Century Park, and is the only community facility located in the southern half of the city. The City and the Boys and Girls Club have a joint maintenance agreement for the upkeep of this park.

The park features three softball/baseball fields that are heavily used by youth leagues. Parking is provided by an unstriped parking area with four marked ADA accessible parking spaces. Other amenities include a small playground, benches, lawn areas, picnic tables, a memorial, restrooms, trash receptacles, an irrigation system, park entrance sign, and bleachers. Lighting is provided along South Main Street and at the restrooms.

The southern corner the site is undeveloped and has been considered for future improvements including a multi-use paved court, playground areas, picnic areas, picnic shelter, and additional parking.

Booth Park

Booth Park is a 2.36-acre neighborhood park located at 425 East Grant Street between Hiatt and Cleveland Streets. Situated in a residential area, the park is bordered by streets on three sides and the Albany Santiam Canal on the other. Although the park is fully developed, the number and type of facilities are limited.

A portion of the site is used for a youth baseball/softball field. Other amenities include an open play area, children's playground, picnic shelter, pionic tables, banches, lawn areas, trash rece



Bob Smith Park playground



Bob Smith Park ballfields



Booth Park ballfield

open play area, children's playground, picnic shelter, picnic tables, benches, lawn areas, trash receptacles, an irrigation system, and drinking fountain.

Century Park

Century Park is a 6.25-acre community park located at 375 West Rose Street along South 5th Street between West Carolina and West Rose Streets, across from the Boy's and Girls Club. Century Park is one of two community park facilities in the Lebanon area. This



Century Park playground

Century Park tennis courts

facility receives a lot of use due to its close proximity to the Boy's and Girls Club.

Existing facilities include a community center, softball field, a soccer field, a large play structure, three lighted tennis courts, two lighted basketball courts, and a picnic area. Other amenities include benches, lighting, picnic tables, restrooms, a shelter, park entrance sign, and trash receptacles. The Boys and Girls Club previously used the recreation building before they built their own facility. The City has plans to renovate this facility and make it available for rent.

A park right-of-way borders the park to the north. The right-of-way is currently used as a gravel access drive for two homes but could be converted to a small parking area.



Christopher Columbus Park playground



Christopher Columbus Park shelter

Christopher Columbus Park

Christopher Columbus Park is a 3.26-acre neighborhood park located at 2800 10th Street in southwest Lebanon. The site is located in a fast-developing area of the City surrounded by single-family residential homes.

Currently the park contains a basketball court, playground, softball/baseball field, shelter, benches, lawn areas, picnic tables, entrance sign, and trash receptacles. Lighting is provided along the street and at the basketball court. The streets to the north, east, and west are improved with concrete sidewalks that abut the park. Concrete pathways connect from the north and east sidewalks to the shelter and playground. The park was constructed with approximately 6 foot high perimeter mounds along the north and west sides. The mounds are a security concern because they impede visibility from the street though the park. The fences and striping on the basketball court are in need of replacement. The majority of the park is irrigated, with the exception of the western edge which was recently acquired and added to the park.

City Hall

City Hall Park is a 0.29-acre mini park located at 925 Main Street southeast of the intersection of Main Street and Maple Street. It is located adjacent to City Hall and surrounded by commercial uses. The park is primarily used by City employees, downtown businesses, and visitors for passive recreation. Amenities include a bench, lawn area, trash receptacle, cigarette receptacles, and irrigation system.

Gill's Landing

Gill's Landing is a 6.23-acre special use area located next to the Santiam River at 1400 East Grant Street. The northern site boundary is formed by a bridge connecting Grant Street to Brewster Road and a railroad trestle across the Santiam River. The site connects under the bridge and trestle to River Park. Access to the site is provided by East Grant Street.

The site contains a boat launch, RV park/campground, parking, and picnic areas. The

parking area contains 32 parking spaces, two of which are ADA accessible. The RV park can accommodate 21 vehicles and provides one ADA accessible space. The campground provides 1 group camping space and two kiosks with sinks. Other activities provided at the site include boat and canoe access, fishing access, and wildlife observation. Other amenities include an entrance sign, fire pits, equipment shed, lawn areas, lighting, restrooms, drinking fountain, and trash receptacles. Eagle Scouts have constructed and maintain a trailhead adjacent to the site and the Santiam River.

Jaycee Park

Jaycee Park is a 0.69-acre mini park located at 1301 4th Street between C and D Streets. The park abuts the Santiam-Albany Canal to the east.

The park contains trees, lawn areas, playground, restrooms, and lighting. Parking is provided onstreet along 4th Street. A local citizen group has taken on fundraising responsibilities for the park. The group also undertook construction of the nearly completed restrooms/shelter and playground.

Library Park

Library Park is a 0.44-acre mini park located along 2^{nd} Street between Ash and Sherman Streets. The park is adjacent to the Lebanon public library. Amenities include trees, landscape beds, a lawn



Gill's Landing boat launch



Library Park seating area



Mural Park bench and murals

area, benches, bleachers, picnic tables, lighting, a memorial, irrigation system, and trash receptacles.

Mural Park

Mural Park is a 0.08-acre mini-park located at 847 Main Street between Maple and Grant Street. It is approximately 92' deep by 38' wide and surrounded by buildings and commercial uses. Mural



Pioneer Cemetery Park trail



Ralston Square decorated holly tree



Ralston Square Park gazebo

paintings are located on the north, south, and east walls of the surrounding buildings. Amenities include a landscaped plaza and seating area, trees, a picnic table, and trash receptacles. There is no irrigation system in the courtyard and the landscaping is hand watered.

Pioneer Cemetery Park

Pioneer Cemetery Park is a 2.60-acre special use area located at 150 Grove Street. The park is located two blocks east of Academy Square Park and three blocks east of Santiam School Park. This park features a trail and memorials. Other amenities include two entrance signs, irrigation system, and lighting.

The City's desired improvements include: landscape restoration; constructing a small informational kiosk; installing a visitors bench; tree preservation and protection; sidewalk improvements; and installing security fencing. The north sidewalk and retaining wall were improved in 2000.

Ralston Square Park

Ralston Square Park is a 2.49-acre special use area located at 925 Park Street between Maple and Oak Street. The park is surrounded by residential uses to the north and east and commercial uses to the west. The Santiam-Albany canal bisects the site. The City recently acquired property housing a former service station in the southwest corner of the block. The park now includes this property and spans the entire block.

The park is used as a major community events site. The park contains seating and picnic areas. Facilities include a gazebo, open play area, a rose garden, restrooms, and

trails and walkways. Other amenities include an entrance sign, trees, plant beds, lawn areas, benches, a memorial, picnic tables, and trash receptacles. The park could be expanded by acquiring the properties adjoining the north side of the facility.

River Park

River Park is a 24.87-acre regional park located at 1235 East Grant Street adjacent to the Santiam River. River Park is the largest and most heavily used park in Lebanon. River Park provides fishing access, water access, and wildlife observation opportunities in addition to passive and active recreation.

Currently, the park is essentially divided into three components. The first component consists of a former campground area. The second component consists of a more active use area containing 14 horseshoe pits, a playground area known as "Fort Stanley", a short bicycle path and a multi-use playfield. The third component is composed of a passive use area located along the river. Facilities

consist of a picnic area, a picnic shelter/restroom building and some informal riverfront access. Other amenities include an entrance sign, irrigation system, benches, lawn areas, picnic tables, and trash receptacles. Four gravel parking areas and one paved parking area serve the park.

Santiam Travel Station

The Santiam Travel Station is a 1.36-acre special use area located at 750 3rd Street between Sherman and Grant Streets, adjacent to the railroad tracks. The Travel Station is a former train depot that has been renovated and is now used as a council chambers/ community center. The community center contains three meeting rooms, a kitchen, and restrooms.

Surrounding the Travel Station, other facilities include a paved parking lot and an informational kiosk. On-site amenities include lawn areas, an irrigation system, benches, and trash receptacles

A continuing issue for City staff is vandalism and damage caused by the use of the Santiam Travel Station as a skateboarding area. Damage is caused by the use of skateboards on wooden decks, handrails and railing.

Santiam School Park

Santiam School Park is a 5.37-acre neighborhood park located at 50 North 3rd Street between the railroad tracks and the Corvallis-Lebanon Highway (Highway 34).



River Park benches



Shelter at River Park



Informational kiosk at Santiam Travel Station

The Santiam School site is currently being used as a park and contains a baseball field with grass areas used as soccer fields. The future of the site is in question. A large skate park has been proposed, which may be the only park facility at this site. According to the *Lebanon Facilities Master Plan*, the rest of the site is proposed for Police Department building and other public facilities. If the other facilities are constructed the baseball diamond and grass areas will be removed. If the skate park is not constructed, that area may also be used for other public facilities.

Undeveloped Parks

The City of Lebanon owns five undeveloped sites that have been included in the inventory. Three of the sites (Carroll Park, Had Irvine Park, and Porter Street Park) are proposed for future improvement as parks or special use areas. The Santiam Riverfront is proposed to remain as a natural open spaces area that may provide limited passive recreation opportunities if improved. The Project Walden is proposed to be designated as a natural open space area with limited development including trails, fishing, and non-motorized boating opportunities.

Carroll Park

Carroll Park is a 0.42-acre undeveloped park located at 75 View Lane along Hill View Drive. The park is located south of Wagon Wheel Drive near the south City limits boundary. The park is in a fast-developing area of the City and is surrounded mostly by singlefamily residential homes. Due to the size of the site, the type and number of facilities that could be located here are limited. Considering the surrounding property is developed, there is little or no opportunity to expand this site.



Had Irvine Parks open space



Mark's Slough, adjacent to Had Irvine Park

Had Irvine Park

Had-Irvine Park is a 1.38-acre park located at 503 Wheeler Street adjacent to a canal and natural area. The park is mostly undeveloped although it includes a gravel access drive and parking area, two picnic tables, and a grass area. Pioneer School students, under the direction of a biology teacher, have installed some riparian plantings along the Mark's Slough and have conducted invasive species removal. Had Irvine Park is a key access point for the Lebanon trails system and can serve as trail head.

Prior to this planning process, the Santiam Watershed Council and Pioneer School students developed a preliminary conceptual plan for the site. A refined conceptual development plan, based on this plan, input from the public workshops, and communication with City staff is included in Chapter 7.

Porter Street Park

Porter Street Park is a 1.42-acre undeveloped park located at 2240 Porter Street between Russell Drive and Alder Street. The park site was recently acquired by the City and contains a remnant orchard, several mature trees, and grass areas. The park is predominately surrounded by

single-family residential lots. Some of the lots have been annexed and are inside the UGB and some remain under county jurisdiction. The currently unimproved streets surrounding the park are scheduled for improvement in the Transportation Plan. The park site in currently not served by water service. An existing well provides water to the site. A conceptual development plan for improvements to this park is included in Chapter 7.

Santiam Riverfront

The Santiam Riverfront is a 5.42-acre natural area located along the Santiam River beginning at Gill's Landing. The site contains a trail (Eagle Scout Trail) and provides fishing access and wildlife observation opportunities. Because of its limited development potential and sensitive location next to the Santiam River, the site is classified as an open space area.

Project Walden

Project Walden is a 153.85-acre site located east of the Santiam River in northeast Lebanon. The Project Walden was purchased by the City Wastewater Fund and is dedicated for use by a proposed wastewater effluent discharge site. Approximately 150-acres could be available for public use as a City park. The acreage provides potential opportunities for an RV park, non-motorized boating, fishing, water uses, wildlife observation, trails, access to more than ½ mile of Santiam River frontage, and other recreation activities.

Trails and Pathways

The Lebanon Trails Plan establishes 29 trail segments to be constructed within and surrounding Lebanon. When built, the trails would provide approximately 45-miles of trail length. Currently six trail segments have been partially constructed (some of the trails currently dead end and will be extended in the future to connect trail segments). The existing trail segments are described below. The Trails Plan and proposed trails are discussed in Chapter 7.

Eagle Scout Trail

The Eagle Scout Trail begins at Gill's Landing and extends north along the bank of the Santiam River to River Park. The trail is 0.30-miles in length.

Trail 1 (Reeves Parkway Trail)

Trail 1 (Reeves Parkway) extends from 5th Street to Highway 20 along the north side of Reeves Parkway for approximately 0.24miles. The trail is proposed to extend west from 5th Street to connect with the proposed North Boundary Trail.

Trail 2 Alt. B (Pioneer School Trail)

Trail 2 Alt. B (Pioneer School Trail) begins at Pioneer School, extends north along 5th Street, and then east along the south side of Reeves Parkway to Highway 20. Currently the trail is 0.53-miles in length. The trail is proposed to extend south along Highway 20 for a total length of 0.79-miles.

Trail 8 (7th Street Trail)

Trail 8 (7th Street Trail) begins at Kees St. and extends north along 7th Street for 0.47-miles to Cox Creek. The trail is proposed to connect with the proposed Burkhart Creek Trail to the south and the proposed Oak Street Pedway to the North. As proposed, the trail will be 1.08-miles in total length when finished.

Burkhart Creek Trail (Segment 6)

The proposed Burkhart Creek Trail begins off of Highway 34 near the crossing of the Burkhart Creek and extends south through some residential areas and connects with Cascade Elementary School and Bob Smith Memorial Park. Currently, Segment 6 of the trail has been constructed. Segment 6 extends from 12th. Street to one property short E Street and is approximately 607-feet in length. The segment located on the north and south sides of Burkhart Creek and includes a bridge crossing near the D Street access.

West River Trail (Segment 3)

The proposed West River Trail begins at the Project Walden area and extends south along the west bank of the Santiam River to River Drive. From this point the trail travels along the northern bank of Cheadle Lake to an intersection with the South Boundary Trail. Currently, Segment 3 of the trail has been constructed. Segment 3 is approximately 606-feet in length and parallels the Santiam River (at Mountain River Drive).

School District Facilities

Lebanon Community School District 9 operates eight school facilities, a Headstart facility (Queen Anne Park Facility), and owns a closed school facility (Crowfoot Elementary School). Six schools— Riverview School, Pioneer School, Green Acres School, Cascades Elementary School, Seven Oak Middle School, and Lebanon High School—are located within the Lebanon Urban Growth Boundary and are included in the inventory. The schools are close in proximity to each other, and share use of various facilities. Two schools, Hamilton Creek School and Lacomb School, are located outside the City and are not included in the inventory.

Elementary Schools

Cascades Elementary School

Cascades Elementary School is an 11-acre site located on 7th Street. The elementary school site includes the following facilities:

- Three youth baseball/softball fields
- One soccer field (not on-site; portable backstop; less than 300' in length)
- Three outdoor basketball courts (3 covered half courts, 1 full court)

- One asphalt walking track (4' wide)
- One gymnasium
- Two playgrounds
- One picnic area

Crowfoot Elementary School

Crowfoot Elementary school is a located on Crowfoot Road in southeast Lebanon. The school has been closed by School District. Formerly, the school site included: one youth baseball/softball field; one soccer field (portable goals); three outdoor basketball courts (1 half court, 1 full court); one gymnasium; and one playground. Currently, these facilities are not maintained by the school district and are not usable.

Green Acres School

Green Acres School is a 10-acre site located on 10th Street in northwest Lebanon. The site includes the following facilities:

- Four youth baseball/softball fields
- One soccer field
- Two outdoor basketball courts (half courts)
- One paved walking track (6' wide)
- One gymnasium
- One playground

Queen Anne School

Queen Anne School is located on Elmore Street near downtown Lebanon. Currently, the school is used for the Headstart program. The site includes the following facilities:

- One gymnasium
- One playground

The site also contains two youth baseball/softball field and four outdoor basketball courts which are not in usable condition.

Riverview School

Riverview School is a 12-acre site located on Mountain River Drive in southeast Lebanon. The site includes the following facilities:

- Three outdoor basketball courts (3 half courts, 2 covered)
- One gymnasium
- One playground
- One open play area (to be developed)

Middle Schools

Pioneer School

Pioneer School is a 12-acre site located on 5th Street in north Lebanon. The site includes the following facilities:

- Three baseball/softball fields
- One football/soccer field (with portable backstops)
- One gymnasium

Seven Oaks Middle School

Seven Oaks Middle School is a 50.2-acre site located on Cascade Drive in southeast Lebanon. The middle school site includes the following facilities:

- Two softball fields
- One youth baseball field
- One football field
- One soccer field
- Four outdoor basketball courts (4 half courts)
- One track (6 lane)
- One gymnasium

High Schools

Lebanon High School

Lebanon High School is a 41-acre site located on 5^{th} Street near downtown Lebanon. The high school site includes the following facilities:

- Two senior baseball fields (varsity & JV)
- Two softball fields (varsity & JV)
- One youth baseball/softball field
- Two soccer fields (portable backstops)
- One football Stadium
- Six tennis courts
- One indoor pool
- One track (7 lane)
- Two gymnasium

Private Parks and Miscellaneous Facilities

Private recreation providers provide recreation facilities and activities for the Lebanon community. Following is a summary of recreation providers and facilities.

Page 3-30

Boys and Girls Club

• Gymnasium (2), weightroom, game room, library, meeting rooms

Santiam Fitness

• Exercise area, weightroom

Lebanon Racquetball Club

• Racquetball courts (2), weightroom

Lebanon Skating Rink

• Roller skating rink

Linn Lanes

• Bowling lanes (18)

Park and Recreation Facilities in the Vicinity

Park and recreation facilities operated by county, state, and private entities in the vicinity of Lebanon, but outside the planning area, provide recreation opportunities to residents and should be considered in the parks planning process. Descriptions and location of facilities in the vicinity are included in Appendix C.

Recreation Providers

Currently, the City does not offer a sports or recreation programs for its local residents, with the exception of the Lebanon Senior Center. For the most part, sports and recreation programs are either offered by private organizations, other cities or simply not offered. A summary of the recreation providers in the Lebanon area is included in Appendix C.

Summary of Facilities

Table 3-2 displays a summary of City-owned park and recreation facilities. Table 3-3 displays a summary of school district-owned park and recreation facilities. Table 3-4 displays a summary of all park and recreation facilities in the Lebanon planning area.

Table 3-2. Summary of City Park and Recreation Facilities

Park Name	Academy Square	Bob Smith Memorial Park	Booth Park	Carrol Park	Century Park	Christopher Columbus Park	City Hall	Gill"s Landing	Had Irvine Park	Jaycee Park	Library Park	Mural Park	Pioneer Cemetery Park	Porter Street Park	Ralston Square Park	River Park	Santiam Riverfront	Santiam School Park	Santiam Travel Station	Walden Project	TOTALS
Acres	7.48	7.70	2.36	0.40	6.25	3.26	0.39	6.23	1.38	0.69	0.44	0.08	2.60	1.42	2.49	24.87	5.42	5.37	1.37	153.85	234.05
Developed Acres	7.48	7.70	2.20		6.25	3.26	0.39	6.23		0.64	0.44	0.08	2.60		2.49	22.40		5.37	0.06		67.59
Undeveloped Acres				0.40					1.38					1.42		2.47	5.00			153.85	164.52
Facilities																					
Ball Diamond		3	1		1	1										1		1			8
Basketball Court					2	1															3
Boat Ramp & Dock								1													1
Camp Sites								22													22
Community Center					1																1
Drinking Fountain	2	1	1		4	1		1		1	1				1	2					15
Horshoe Court																14					14
Picnic Shelter			1		1	1									1	4					8
Picnic Tables	4	5	10		10	6		1	2		1	3			14	87					143
Playground Area		1	1		2	1				1						1					7
Kiosk																			2		2
Restroom		2			2			2		2					2	2					12
Portable Restroom																2					2
Shower								2													2
Soccer Field					3													2			5
Tennis Court					3																3
Improvements																					
Irrigation	1	1	1		1	1	1	1			1				1	1		1	1		12
Backflow Device	2	1	1		1	1	2	3		1	2				4	2					20
Parking Lot Graveled			1						1							4		1			7
Parking Lot Paved	1	1					1	1			1				1	1			1		8
Road Gravel Feet																2741					2741
Road Paved Feet								548								1704					2252
Trail Paved Feet	1235				686			356		269	82					971					3599
Trail Unpaved Feet								1614					620		414						2648
Well		1			1									1							3
Year Developed (*pre 2000)			*2000								*2000	*2000	*2000	NA	*2000	*2000	NA	2003	2003	NA	

Source: City of Lebanon, Community Planning Workshop, 2005

Table 3-3. Summary of School District Park and RecreationFacilities

Facility Name	Cascades Elementary School	Green Acres School	Queen Anne Park School	Riverview School	Pioneer School	Seven Oak Middle School	Lebanon High School	TOTALS
Acres	11.0	10.0	n/a	12.0	12.0	50.2	41.0	115.2
Facilities			-		-	-	-	
Baseball Field							2	2
Softball Field						2	2	4
Youth Baseball/Softball Field	3	4			3	1	1	12
Soccer Field	1	1			1	1	2	6
Football Field					1	1	1	3
Tennis Court							6	6
Outdoor Basketball Court	3	2		3		4		12
Playground Area	2	1	1	1				5
Running Track	1	1				1	1	4
Gymnasium	1	1	1	1	1	1	2	8
Indoor Swimming Pool							1	1
Picnic Area	1							1

Notes: Basketball Courts refers to number of half-courts.

Source: City of Lebanon, Community Planning Workshop, 2005

Table 3-4. Summary of Park and Recreation Facilities

acilities	Comments
aseball Fields	
2 Lebanon High School	Varsity and JV fields
2 TOTAL (Baseball Fields)	
oftball Fields	
3 Bob Smith Memorial Park	outfields - 180', 200', and 250
1 Century Park	outfield - 275'
2 Lebanon High School	Varsity and JV fields
1 Seven Oaks Middle School	
7 TOTAL (Softball Fields)	
outh Baseball/Softball Fields	
1 Booth Park	outfield - 160'
3 Cascades Elementary School	poor condition
4 Green Acres Elementary School	
3 Pioneer School	
1 Lebanon High School	
1 River Park	poor condition
2 Santiam School Park	
2 Seven Oaks Middle School	
17 TOTAL (Youth/Baseball Softball Fields)	
occer Fields	
1 Cascades Elementary School	portable goals
1 Century Park	portable goals
1 Green Acres Elementary School	
2 Lebanon High School	portable goals
1 Pioneer School	portable goals
1 Sanitam School Park	portable goals
7 TOTAL (Soccer Fields)	
ootball Fields	
1 Pioneer School	
1 Lebanon High School	stadium
1 Seven Oaks Middle School	
3 TOTAL (Football Fields)	
ennis Courts	
3 Century Park	lighted
5 Lebanon High School	lighted
8 TOTAL (Tennis Courts)	
utdoor Basketball Courts	
2 Century Park	full court, lighted
1 Cascades Elementary School	full court
1 Christopher Columbus Park	full court
Green Acres Elementary School	2 half courts
1 Seven Oaks Middle School	full court
5 TOTAL (Full Size Basketball Courts)	
layground Areas	
1 Bob Smith Park	
1 Booth Park	
2 Cascades Elementary School	
2 Century Park	
1 Christopher Columbus Park	
1 Green Acres Elementary School	
1 Green Acres Elementary School 1 Jaycee Park	
1 Green Acres Elementary School 1 Jaycee Park 1 Pioneer School	
1 Green Acres Elementary School 1 Jaycee Park	

Table 3-4. Summary of Park a	nd Recreation Facilities (cont.)
Facilities	Comments

Facilities	Comments	
Running Path/Track		
1 Cascades Elementary School	4' wide, asphalt	
1 Fitness Now (private)	path	
1 Green Acres Elementary School	6' wide, paved	
1 Lebanon High School		
1 Seven Oaks Middle School		
5 TOTAL (Paths/Tracks)		
Gymnasiums		
2 Academy Square Park	currently closed	
1 Boys and Girls Club (private)		
2 Cascades Elementary School		
1 Green Acres Elementary School		
1 Lebanon High School		
1 Queen Anne Elementary School		
1 Seven Oaks Middle School		
9 TOTAL (Gymnasiums)		
Indoor Swimming Pools		
1 Lebanon High School		
1 TOTAL (Indoor Swimming Pools)		
Racquetball Courts		
2 Lebanon Racquet Club (private)		
2 TOTAL (Racquetball Courts)		
Weightroom/Exercise Facilities		
1 Boys and Girls Club (private)		
1 Santiam Fitness Center (private)		
1 Lebanon Racquet Club (private)		
3 TOTAL (Weightroom/Exercise Facilitie	es)	-

Source: City of Lebanon; Lebanon Community School District, 2005

Park Classifications

Park classifications serve as guidelines to evaluate the current park system and future needs. The Parks Master Plan used the National Recreation and Park's Association's (NRPA) classifications as a reference in creating a classification system that is specific to Lebanon's needs, resources, and facilities. The classification system categorizes developed parks based on the following characteristics: benefits, functions, size, service area, and amenities. In establishing these guidelines, the park function was considered a more important factor than park size. Table 3-5 provides details on each parks classification.

The ideal park system for a community is one made up of several different types or classifications of park areas. To address specific park system needs, the Plan identifies 10 distinct classifications of parks and facilities. Each classification provides a distinct type of recreational opportunity. Lebanon currently contains two parks classified as mini parks, three parks classified as neighborhood parks, two community parks, one regional park, one natural open space area, seven special use areas, and four undeveloped parks.

Mini Parks

Mini parks are small single purpose areas designated primarily for small children usage, passive use for adults, or day use for employees. Because of their size, the facilities are usually limited to a small open grass area, a children's playground, and a small picnic area. In 2005, Lebanon had two mini-parks:

- Jaycee Park (0.69-acres)
- Library Park (0.39-acres)

Neighborhood Parks

Neighborhood parks are a combination of playground and park areas designated primarily for non-supervised and non-organized recreation activities. They are generally small in size, about 1 to 10 acres, and serve an area of approximately 0.25 to 0.5 mile radius. Since these parks are located within walking or bicycling distance of most users, the activities they offer become a daily pastime for the neighborhood children. Typically, facilities include a children's playground, picnic areas, trails, and open grass areas for passive use, outdoor basketball and tennis courts, and multi-use sports fields. In 2005, Lebanon had three neighborhood parks:

- Booth Park (2.36-acres)
- Christopher Columbus Park (3.52-acres)
- Santiam School Park (5.37-acres)

Community Parks

Community parks primarily provide active and structured recreation opportunities. In general, community park facilities are designed for organized activities and sports, although individual and family activities are also encouraged. Community parks can provide indoor facilities to meet a wider range of recreation interests. Community parks serve a much larger area and offer more facilities. The service area is approximately 0.5 to 5 mile radius and they are usually between 5 to 25 acres in size. As a result of this larger size and service area, these parks often require more support facilities such as parking, restrooms, covered play areas, etc. In 2005, Lebanon had two community parks:

- Bob Smith Memorial Park (8.49-acres)
- Century Park (6.29-acres)

Regional Parks

Regional parks are large recreation areas that serve the entire region. They often attract visitors far beyond the boundaries of the City. They are usually large in size and may focus on one unique feature or offer a wide range of activities and facilities. Generally, they provide a wide variety of specialized facilities such as sports fields, indoor recreation areas, boating and fishing access, camping areas, and large picnic areas. They typically retain large areas in their natural state to provide opportunities for walking, riding, boating, and various types of passive recreation. Regional parks also typically serve as neighborhood and community parks for their service area, and often have portions that are part of the regional open space system. They usually exceed 25 acres in size and are designed to accommodate large numbers of people. In 2005, Lebanon had one regional park:

• River Park (24.87-acres)

Linear Parks

Linear parks are developed landscaped areas or other lands that follow linear corridors such as streams, abandoned railroad rightof-ways, power lines, and other linear features. They typically contain trails, landscaped areas, viewpoints, and seating areas. Linear Parks can provide a natural environment to walking, jogging, and bicycling. They provide a transportation corridor linking neighborhoods to parks, schools and shopping areas. They provide a variety of passive recreational opportunities all free or relatively free from automobile interference. Lebanon does not currently contain any linear parks.

Special Use Areas

Special use areas are miscellaneous public recreation areas or land occupied by a specialized facility. Some of the uses that fall into this classification include special purpose areas, waterfront parks, landscaped areas, community gardens, single purpose sites used for field sports or sites occupied by buildings. In 2005, Lebanon contained seven special use areas:

- Academy Square Park (7.48-acres)
- City Hall (0.29-acres)
- Gill's Landing (6.23-acres)
- Mural Park (0.09-acres)
- Pioneer Cemetery Park (2.64-acres)
- Ralston Square Park (2.49-acres)
- Santiam Travel Station (1.37-acres)

Trails and Pathways

Trails and Pathways are public access routes and trail-oriented recreational activities including sidewalks, bikeways, multi-use trails and paths. These emphasize safe travel for pedestrians to and from parks and around the community. Trails and Pathways provide opportunities for connections between park facilities and neighborhoods. They provide a variety of trail-oriented activities and can help reduce dependence on the automobile. Trails are described by their predominate activity, such as hiking, Nature/Interpretive, Historic, Multi use, Exercise, Bikeways. In 2005, Lebanon had six trails:

- Eagle Scout Trail
- Trail 1 (Reeves Parkway Trail)
- Trail 2 Alt. B (Pioneer School Trail)
- Trail 8 (7th Street Trail)
- Burkhart Creek Trail (Segment 6)
- West River Trail (Segment 3)

Natural Open Space

Natural open space is defined as undeveloped land primarily left in its natural environment with recreation uses as a secondary objective. It is usually owned or managed by a governmental agency and may or may not have public access. This type of land often includes wetlands, steep hillsides or other similar spaces. In some cases, environmentally sensitive areas are considered as open space and can include wildlife habitats, stream and creek corridors, or unique and/or endangered plant species. In 2005, Lebanon contained one open space area:

• Santiam Riverfront (5.42-acres)

Undeveloped Land

This is land that is undeveloped and has not been designated for a specific park use.

- Carroll Park (0.42-acres)
- Had Irvine Park (1.38-acres)
- Porter Street Park (1.42-acres)
- Project Walden (153.85-acres)

School District Facilities

School facilities are an important resource for recreation and open space. These facilities include athletic fields for baseball, softball and soccer and gymnasiums for volleyball and basketball. In 2005, Lebanon contained eight school district facilities:

- Cascades Elementary School
- Crowfoot Elementary School
- Green Acres School
- Lebanon High School
- Pioneer School
- Queen Anne Park School
- Riverview School

• Seven Oak Middle School

Table 3-5 summarizes park classifications for the City of Lebanon's park system. The classifications define the benefits, functions, size, service area, and amenities for each park.

Table 3-5. Classification System

				SERVICE		EXISTING PARKS O THIS TYPE	DF
TYPE OF FACILITY	DEFINITION	BENEFITS & FUNCTION	SIZE CRITERIA	AREA	DESIGN CRITERIA	NAME	ACRES
Mini Parks	Mini parks provide passive or limited active recreational opportunities. Mini parks may simply be open lots or may be more developed with a limited number of amenities. These should be accessible by sidewalks, trails, or low-traffic streets.	Mini parks provide a balance between open space and residential development. Mini parks add activity and character to neighborhoods and may be an appropriate space for neighborhood gatherings.	0.25 - 1.0 acres	1/4 mile or less	Mini parks may offer low-intensity facilities such as benches, picnic tables, multi- purpose paved trails, landscaping, and public art. If the mini-park also offers active recreation it may include children's play areas, community gardens, and a limited number of sports courts.	Jaycee Park Library Park	0.69 0.44
Neighborhood Parks	Neighborhood parks offer accessible recreation and social opportunities to nearby residents. These should accommodate the needs of a wide variety of age and user groups. These should be accessible by sidewalks, trails, low-traffic residential streets.	Neighborhood parks provide access to basic recreation activities for nearby residents of all ages. They contribute to neighborhood identity and create a sense of place.	1 - 10 acres	1/4 - 1/2 mile	Neighborhood parks should include both passive and active recreation opportunities such as children's play areas, sports courts and fields, picnic facilities, public art, open lawn areas, swimming pools, sitting areas, landscaping, community gardens, restrooms, and pathways. Security lighting and off-street parking may be provided if necessary.	Booth Park Christopher Columbus Park Santiam School Park	2.36 3.26 5.37
Community Parks	Community parks provide a variety of active and passive recreational opportunities for all age groups. These parks are larger in size and serve a wider base of residents than neighborhood parks. Community parks often include facilities for organized group activities, individual, and family activities.	Community parks provide recreation opportunities for all age groups. They provide educational opportunities, serve recreational needs of families, preserve open spaces and unique landscapes, and provide spaces for community activities and events. These parks can serve as a focal point for the community.	5 - 25 acres	1/2 - 5 miles	Community parks may offer sports facilities for large groups, group picnic areas, gardens, amphitheaters, event space, interpretive facilities, and community centers. High quality play areas may be provided to create a family play destination.	Bob Smith Memorial Park Century Park	7.70
Regional Parks	Regional parks provide a variety of active and passive recreation opportunities for all ages and serve to preserve open spaces and landscapes. These parks are larger than community parks and attract people from outside the community.	Regional parks offer recreational opportunities that benefit residents and attract visitors.	25+ acres	Determined by location, size, and amenities offered.	Regional parks should offer a variety of recreation opportunities such as benches, picnic tables, multi-purpose trails, landscaping, camping amenities, and natural areas. These parks may include sports and community facilities similar to a community park.	River Park	24.87
Linear Parks	Linear parks are usually developed around a natural resource such as creek, river of lakeshore.	Linear parks can provide a natural environment for walking, jogging, and bicycling. They provide a transit corridor linking neighborhoods to parks, schools and shopping areas.	none	none	Existing topography and other unique natural features often determine linear park widths. Linear parks of less than 50 "usable" feet should be avoided 100-foot corridor widths or wider are preferred and give greater design flexibility.	None	0.00

Source: Community Planning Workshop (CPW) 2005

Table 3-5. Classification System (cont.)

TYPE OF				SERVICE		EXISTING PARKS O THIS TYPE	F
FACILITY	DEFINITION	BENEFITS & FUNCTION	SIZE CRITERIA	AREA	DESIGN CRITERIA	NAME	ACRES
Special Use	Special use areas are	Special use areas provide	none	none	Special use areas should offer	Academy Square Park	7.48
Areas	miscellaneous public recreation	specialized recreation			specialized or special purpose	City Hall	0.39
	areas or land. These areas can	opportunities that benefit			facilities that are not common in	Gills Landing	6.23
	include special purpose areas,	residents and attract visitors.			park facilities but are unique and	Mural Park	0.08
	waterfront parks, landscaped				important to the park system.	Pioneer Cemetery Park	2.60
	areas, community gardens, and					Ralston Square Park Santiam Travel Station	2.49
	single purpose sites or sites occupied by buildings					Santiam Travel Station	1.37
Trails and	Trails and Pathways are public	Trails and Pathways provide	none	Determined	A variety of path and trail types	Eagle Scout Trail	0.30 miles
Pathways	access routes and trail-oriented	opportunities for connections		by location of	are needed to accommodate	Trail 1	0.24 miles
	recreational activities including	between park facilities and		trails and	activities such as walking,	Trail 2 Alt. B	0.53 miles
	sidewalks, bikeways, multi-use	neighborhoods. They provide a		park facilities.	running, biking, dog walking,	Trail 8	0.47 miles
	trails and paths. These emphasize safe travel for	variety of trail-oriented activities and can help reduce dependence			rollerblading, skateboarding, and horseback riding. Trails may be	Burkhart Creek Trail W est River Trail	0.11 miles 0.11 miles
	pedestrians to and from parks and				located within parks or be	west River Trail	0.11 miles
	around the community.	on the automobile.			designated as part of the citywide		
	around the community.				transportation system. Each type		
					of trail should be designed to		
					safely accommodate users and		
					meet recognized design		
					standards.		
Open Space	Natural open space is	Natural open space provide	none	none	This type of land often includes	Santiam Riverfront	5.42
	undeveloped land primarily left in its natural environment with	passive recreation, interpretive, and educational opportunities to			wetlands, steep hillsides or other similar spaces. In some cases,		
	recreation uses as a secondary	citizens. They also provide			environmentally sensitive areas		
		benefits to wildlife and preserve			are considered as open space		
	managed by a governmental	habitat.			and can include wildlife habitats,		
	agency and may or may not have	nabitat.			stream and creek corridors, or		
	public access.				unique and/or endangered plant		
					species.		
Undeveloped		Undeveloped land benefits the	none	none	The community should establish	Carroll Park	0.40
Land		expansion of the park system and			criteria for land acquisition and	Had Irvine Park	1.38
	use.	functions to provide future park			development.	Porter Street Park	1.42
		sites.				Walden Project	153.85
School District	School playgrounds and		Vary in size	Determined	Elementary and middle or junior	Riverview School	12.00
Facilities	recreational facilities provide a	the potential to utilize school	depending on	by location,	high schools may offer	Pioneer School	12.00
	variety of active and passive	district facilities for active and	the population	size, and	playgrounds and sports facilities.	Green Acres School	10.00
		passive uses during non-school		amenities	High schools tend to offer solely	Seven Oak Middle School	11.00
	to service a certain age group within the community.	hours.		offered.	sport facilities.	Cascades Elementary School	50.20
						Lebanon High School	41.00
						Crowfoot Elementary School	n/a
						Queen Anne Park School	n/a

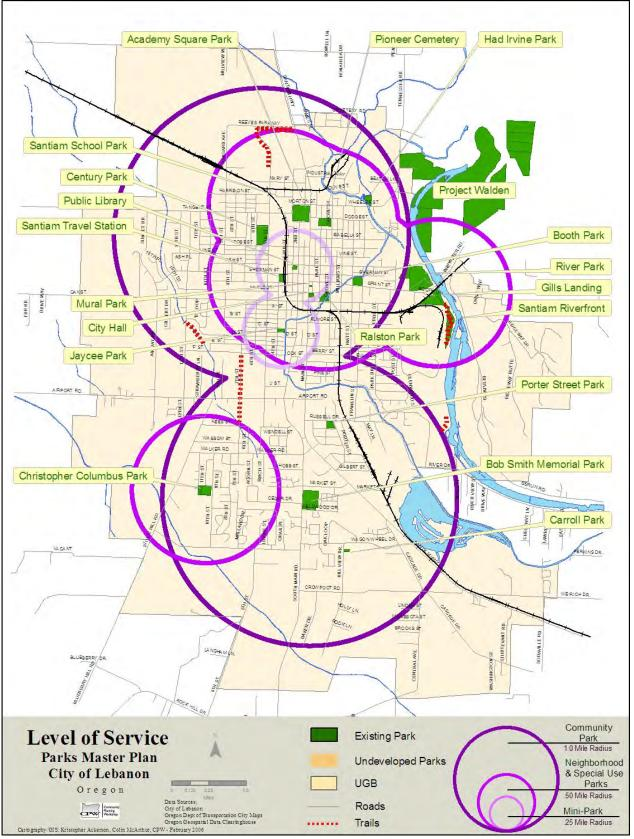
Source: Community Planning Workshop (CPW) 2005

Service Areas

Parks of different sizes and types are needed to serve a diverse population. Currently, Lebanon contains developed mini, neighborhood, community, and regional parks. Each park type has a different service area. In general, mini parks are designed to serve those within a 0 to 0.25 mile radius, neighborhood parks 0.25 to 0.5 mile radius, and community parks 0.5 to 1 mile radius (see classification system, Table 3-5).

Regional, linear, and school parks, as well as trails and connectors are designed to serve varying groups based on the park's amenities and location. When determining the need for, and possible location of, additional parks, it is important to consider these service areas and which areas are currently 'well-served' by parks. Map 3-2 displays park service areas. Each circle represents the service area for one park: the smaller are those of mini-parks and the larger, neighborhood parks.

Map 3-2. Park Service Areas



Source: Community Planning Workshop (CPW) 2006

Level of Service (LOS) Analysis

The Level of Service (LOS) analysis is based on existing park and recreation facilities and the 2004 population estimate for Lebanon. The LOS evaluation provides the basis for defining Lebanon's park needs and for subsequent capital improvements and parkland acquisition programs. The baseline LOS analysis provides guidelines, represented by a ratio expressed as developed acres per 1,000 residents, to help identify the minimum amount of parkland needed to meet present and future recreation demands. Table 3-6 shows the baseline LOS of service for each park classification based on the 2004 population estimate (13,550 people).

In 2005, the City of Lebanon owned and maintained 50.94-acres of developed parks.⁹ As shown in table 3-6, the LOS provided by developed parks is 3.76-acres per 1,000 residents.

		LEVEL OF SERVICE (LOS)
PARK CLASSIFICATION	ACRES	(acres per 1000 persons)*
Mini Parks		
Jaycee Park	0.69	0.05
Library Park	0.44	0.03
Mini Subtotal	1.13	0.08
Neighborhood Parks		
Booth Park	2.36	0.17
Christopher Coumbus Park	3.26	0.24
Santiam School Park	5.37	0.40
Neighborhood Subtotal	10.99	0.81
Community Parks		
Bob Smith Memorial Park	7.70	0.57
Century Park	6.25	0.46
Community Subtotal	13.95	1.03
Regional Parks		
River Park	24.87	1.84
Regional Subtotal	24.87	1.84
System Wide Total	50.94	3.76

Table 3-6. Lebanon Park Acreage Level of Service (LOS) - 2004

Note: * based on 2004 PSU Population Estimate - 13,550

To maintain this level of service into the future, when the population of Lebanon is expected to grow to 19,597 by the year 2025, Lebanon will need to develop additional parkland. Developing undeveloped lands that are currently owned by the city may meet some of the future demand. Up to 162-acres of undeveloped land that is already owned by the City could potentially be added to the system. However, most of this land is part of the Project Walden property. The City owns three additional sites that can be developed

⁹ Only developed acres for mini, neighborhood, community, regional, and linear parks was used in calculating LOS, according to standard NRPA LOS methodology.

as parks, Carroll Park (0.40-acres), Had Irvine Park (1.38-acres), and Porter Street Park (1.42-acres). Table 3-7 displays the LOS for the 2025 population with the assumption that all of these sites would be developed.

		LEVEL OF SERVICE (LOS)
PARK CLASSIFICATION	ACRES	(acres per 1000 persons)*
Mini Parks		
Carroll Park	0.40	0.02
Jaycee Park	0.69	0.04
Library Park	0.44	0.02
Mini Subtotal	1.53	0.08
Neighborhood Parks		
Booth Park	2.36	0.12
Christopher Coumbus Park	3.26	0.17
Had Irvine Park	1.38	0.07
Porter Street Park	1.42	0.07
Santiam School Park	5.37	0.27
Neighborhood Subtotal	13.79	0.70
Community Parks		
Bob Smith Memorial Park	7.70	0.39
Century Park	6.25	0.32
Community Subtotal	13.95	0.71
Regional Parks		
River Park	24.87	1.27
Regional Subtotal	24.87	1.27
System Wide Total	54.14	2.76

Table 3-7. Lebanon Park Acreage Level of Service (LOS) - 2025

Note: * based on 2025 PSU population projection - 19,597

Communities commonly adopt and strive to achieve level of service standards for parks. Table 3-8 displays a comparison between the current LOS provided by Lebanon parks with that of other communities in Oregon.

The City of Lebanon has chosen not to adopt a level of service standard, instead focusing on acquiring and developing neighborhood park sites in areas that are currently underserved and areas where service will be needed in the future.

	Developed Park	Year 2003	Dev.Parkland/ 1000
City	Acreage	Population	residents
Newport	20.0	9,740	2.1
Astoria	21.6	9,890	2.2
Canby	37.0	13,910	2.7
Lebanon	50.9	13,271	3.8
Sweet Home	76.4	8,330	9.2
Turner	13.7	1,480	9.3
Brookings	55.5	5,950	9.3
Lincoln City*	90.3	7,420	12.2
Brownsville	30.5	1,440	21.2

Table 3-8. Level of Service (LOS) Comparison

Notes: * It is unclear weather Lincoln City has adopted an Open Space standard

Source: Community Planning Workshop (CPW) 2005

Chapter 4 Needs Assessment

Identifying recreation demand and needs is an important part of the Comprehensive Parks Master Plan. It is also one of the most difficult tasks because so many different variables will influence public recreation participation and demand. What might be right for one community may not be right for another. The problem is compounded by the fact that underestimating needs can result in overuse of facilities, whereas overestimating the need can mean spending money for facilities that are not needed.

To plan for the development and improvement of Lebanon's park system, the City must understand the needs of the community. Social, physical, and economic factors play a complex role in determining these park needs. Key factors include:

- Demographic trends and characteristics (Chapter 2);
- Characteristics of the current park system (Chapter 3);
- National, state, and local trends in recreation and activity participation;
- Residents' current park use, perceptions of the park system, importance of current and desired park amenities. Related to this is willingness and ability of the community to support improvements, expansions, and maintenance of the system, as determined through public input.

This chapter focuses on the latter two factors. It reviews relevant national, state, and local recreational trends and assesses the park and recreational needs of the community based on household survey and community workshop results. By considering the needs and views of Lebanon residents and larger recreational trends, the City can better prioritize future park improvements and maintenance of existing park facilities. In summary, the needs analysis provides the basis for the future direction of Lebanon's parks system.

Outdoor Recreation Participation Trends

Identifying recreation and sports trends is relevant to parks planning because it allows a community to anticipate demand for facilities. Evaluating recreation trends can also help determine the best possible uses of parkland within the City of Lebanon. This section describes relevant outdoor recreation trends at the national, state, and local levels. Both the National Sporting Goods Association (NSGA) and the Oregon Parks and Recreation Department (OPRD) have compiled sports participation data, which show trends at the national, state, and regional level. An analysis of these trends establishes a context for evaluating Lebanon's park system.

National Participation Trends

The NSGA collects data on national level recreation trends for 42 sports, based on a mail survey sent to a sample of US households, representative of the entire population (294 million in July 2004).¹⁰ The data represent the number of people, in millions, over the age of seven that participated in an activity in 2003. Participation trends outlined in this data may be useful in determining need for certain recreation facilities in Lebanon. According to the 2003 NSGA survey data, the following sports have the highest level of participation nationwide:

- 1. Exercise walking 84.7 million participants nationwide (28.8% of total population)
- 2. Camping 55.3 million participants (18.8%)
- 3. Swimming 53.4 million participants (18.2%)
- Exercising with Equipment 52.2 million participants (17.8%)
- 5. Bowling 43.8 million participants (14.9%)
- 6. Fishing 41.2 million participants (14.0%)11
- 7. Bicycle Riding 40.3 million participants (13.7%)

(source: National Sporting Goods Association 2005)

All of these activities are well suited to existing natural and recreation facilities in Lebanon or could provide opportunity for extension of the park system.

Table 4-1 displays national trends in sports participation. The nationwide trends represent the average participation rates in the U.S. To evaluate park uses and activity participation within Oregon and Lebanon, trends at the state and regional level better illustrate area averages.

¹⁰ US Census Annual Estimates of the Population for the United States and States, and for Puerto Rico: April 1, 2000 to July 1, 2004 (NST-EST2004-01)

	4000	0004	Percent Change
Sport Total U.S.	1999 245.3	2004 258.5	(1999-2004) 5.40%
Snowboarding	245.5 3.3	236.5	98.30%
Paintball Games	5.1	9.4	84.70%
Skateboarding	5.1	10.3	48.60%
Target Shooting	13	19.2	47.70%
Workout at Club	24.1	31.8	32.00%
Hockey (ice)	1.9	2.4	28.90%
Mountain Biking (off road)	6.8	2.7	18.20%
Exercising with Equipment	45.2	52.2	15.40%
Backpack/Wilderness Camp	15.3	17.3	13.00%
Aerobic Exercising	26.2	29.5	12.20%
Camping (vacation/overnite)	50.1	55.3	10.30%
Running/Jogging	22.4	24.7	10.30%
Muzzleloading	3.5	3.8	9.40%
Archery (target)	4.9	5.3	7.60%
Billiards/Pool	32.1	34.2	6.50%
Hunting with Firearms	16.6	17.7	6.40%
Skiing (cross country)	2.2	2.4	5.30%
Bowling	41.6	43.8	5.30%
Exercise Walking	80.8	84.7	4.90%
Canoeing	7.3	7.5	1.90%
Hiking	28.1	28.3	0.90%
Soccer	13.2	13.3	0.50%
Baseball	16.3	15.9	-2.90%
Hunting with Bow & Arrow	6	5.8	-3.40%
Bicycle Riding	42.4	40.3	-4.90%
Football (tackle)	8.7	8.2	-5.80%
Basketball	29.6	27.8	-6.00%
Sailing	2.8	2.6	-6.10%
Boating, Motor/Power	24.4	22.8	-6.80%
Swimming	57.9	53.4	-7.70%
Volleyball	11.7	10.8	-7.90%
Martial Arts	5.1	4.7	-8.70%
Golf	27	24.5	-9.40%
Fishing	46.7	41.2	-11.80%
Tennis	10.9	9.6	-11.90%
Football (touch)	11.1	9.6	-14.10%
Softball	14.7	12.5	-15.00%
Skiing (alpine)	7.4	5.9	-20.30%
Kick Boxing	3.8	2.8	-26.80%
Water Skiing	6.6	4.7	-28.10%
In-Line Roller Skating	24.1	11.7	-51.50%

Notes: Participated more than once (in millions). Seven (7) years of age and older.

Source: National Sporting Goods Association (NSGA), <u>www.nsga.org</u>.

The NSGA also gathers data on youth participation in recreational activities. Table 4-2 summarizes key participation trends between 1999 and 2004. The data show that some activities such as baseball and basketball are experiencing modest or negative growth, while others, such as snowboarding and skateboarding have more than doubled.

Sport	Total 7-11	•	Total 12 [.] 17	Change vs 1994		Change vs 1994
Total U.S.	19,650	4.7%	24,988	15.8%	258,533	11.0%
Baseball	4,333	-15.2%	3,959	-4.6%	15,850	5.0%
Basketball	5,867	5.6%	7,175	-9.8%	27,847	-1.2%
Bicycle Riding	9,196	-19.4%	7,770	-17.0%	40,317	-19.1%
Fishing	3,583	-26.6%	4,103	-11.4%	36,265	-10.4%
Golf	1,027	53.3%	2,487	31.9%	24,479	-0.3%
Ice Hockey	292	-24.7%	544	33.3%	2,423	26.6%
In-line Skating	3,313	-52.7%	3,913	-25.8%	11,677	-40.0%
Skateboarding	3,439	82.4%	4,262	111.8%	10,388	111.0%
Skiing (alpine)	659	2.0%	979	-50.2%	5,903	-44.4%
Snowboarding	971	362.4%	2,356	176.2%	6,572	218.9%
Soccer	5,411	-1.5%	3,578	1.2%	13,287	6.2%

Table 4-2. Youth participation in selected recreational activities (in 1000s), 1994 and 2004

Source: National Sporting Goods Association 2005

State and Regional Participation Trends

Data for recreation trends at the state level were collected using two sources: The National Sporting Goods Association (NSGA Index 3) and the 2003-2007 Oregon Statewide Comprehensive Outdoor Recreation Plan (SCORP). Regional data is based on classifications determined by the state of Oregon within SCORP. Lebanon is located in Region Three, which includes Linn, Benton, and Lane Counties.

The NSGA 2003 State-by-State Index compares popularity of certain activities on a state and national level. On the Index, the national average for each sport equals 100. The index is created by dividing a state's percentage of participants in a particular activity by its percentage of the U.S. population.¹¹

The following is a list of activities with the highest participation rates in Oregon, as compared to the national level, based from the NSGA State-by-State Index:

Activities More Popular in Oregon than National Average

- 1. Skateboarding 257 (2.57 times greater in Oregon)
- 2. Snowboarding 219 (2.19 times greater in Oregon)
- 3. Scooter Riding 193 (1.93 times greater in Oregon)

¹¹ For example, Florida has 13.2% of the total participants in saltwater fishing and 5.4% of the U.S. population. This yields an index of 243, indicating Floridians are more than twice as likely (2.43 times) to participate in saltwater fishing as the national average. (from NSGA 2005)

- 4. Target Shooting 189 (1.89 times greater in Oregon)
- 5. In-line Roller Skating 183 (1.83 times greater in Oregon)

Though the NSGA statewide activities are representative of activities that require equipment use, activities such as skateboarding, scooter riding, and in-line skating are all applicable to Lebanon. The city could further accommodate these popular activities with the expansion of its trail system or the addition of a skate park.

The Oregon SCORP provides more complete data on regional recreation trends. Table 4-3 displays the percentage of the state and region's population that participated in a variety of sports in 2002. The activities noted in bold are particularly applicable to the Lebanon region, based on trends, available resources, and desired types of participation.

Recreation Acticity	Oregon R	egion 3
Picnicking, Sightseeing, and Touring Activities	_	
Picnicking	23.31	27.48
Sightseeing/driving for pleasure	42.13	41.46
Train or bus touring	2.94	4.06
Visiting cultural/historical sites	27.32	25.24
Non-motorized Snow Activities		
Downhill skiing/snowboarding/telemarking	8.04	8.1 <i>1</i>
Sledding or general snow play	9.04	9.46
Fishing Activities		
Fishing from a boat	15.84	18.9
Fishing from a bank or shore	18.85	17.5
Fishing from a dock or pier	4.36	3.6
Boating Activities		
Canoeing	3.81	2.7
Sea Kayaking	0.76	0.4
White-Water Kayaking	1.02	0.9
White-Water Rafting	2.88	3.1
Personal watercraft (jet ski, wave runner, etc.)	1.28	2.2
Power boating for pleasure (excludes fishing & water-skiing)	6.34	3.6
Sailing	0.61	1.3
Water-skiing or other towing sport	2.54	1.8
Windsurfing	0.71	0.0
lunting and Shooting Activities		
Big game hunting (rifle)	8.32	6.3
Big game hunting (bow)	1.18	1.8
Waterfowl hunting	1.82	0.9
Upland bird or small game	4.10	1.8
Trapping	0.18	0.4
Rifle/pistol target shooting	10.90	11.7
Skeet/trap/sporting clay shooting	2.48	3.6
Archery (target shooting)	3.04	3.1
lature Study Activities	0.04	0.1
Bird watching	20.84	19.8
Nature/wildlife observation	28.63	30.1
Outdoor photography	17.94	18.0
Tracking animal signs	5.80	7.2
Collecting (rocks, plants, mushrooms, berries, etc.)	16.78	19.8
Swimming and Beach Activities	10.70	19.0
Freshwater Beach Activities	11.08	13.8
Ocean Beach Activities	22.77	28.2
Swimming in an outdoor pool	9.45	20.2 9.8
SCUBA diving or snorkeling	3.45 1.14	
	1.14	0.4
Camping Activities	4.07	
Bicycle camping	1.27	0.9
Boat camping	2.85	3.1
Horseback camping	0.77	1.3
Camping on an ocean beach	3.15	4.9
RV/trailer camping	12.15	13.5
ATV camping	1.48	0.0
Car camping with a tent	13.50	15.7
Snow camping	0.31	0.0

Source: Oregon Statewide Comprehensive Outdoor Recreation Plan, Oregon State Parks Department, 2002

Recreation Acticity	Oregon	Region 3
Outdoor Sports and Games Activities		
Golf	16.14	14.33
Baseball	3.72	2.69
Football/rugby	4.23	7.61
Ultimate Frisbee	0.76	1.34
Frisbee golf	0.00	0.10
Hang gliding	0.05	0.00
Skydiving	0.39	0.45
Rock climbing	1.43	2.24
Outdoor court games (volleyball, badminton)	3.02	5.37
Outdoor basketball	6.95	3.58
Outdoor Tennis	3.78	3.58
Soccer	4.03	4.47
Softball	3.77	5.83
Using park playground equipment	17.60	11.20
Trail, Road, and Beach Activities		
Backpacking	3.74	4.06
Biking	16.84	21.18
Cross-country skiing/snowshoeing	2.51	2.26
Hiking	20.61	22.53
Orienteering	0.62	0.90
Horseback riding	3.70	3.61
In-line skating/ skateboarding	6.39	5.41
Running/walking for exercise	24.28	29.74
Walking for pleasure	33.03	31.09
All-terrain vehicle riding (3 & 4 wheeler, etc.)	5.65	5.85
Dune buggy riding	1.72	2.70
Four-wheel driving (jeeps, pickups, SUVs, etc.)	6.69	5.41
Motorcycling	3.21	3.61
Snowmobile	1.05	1.35
Other snow vehicle riding	0.12	0.00

Table 4-3. Sports Participation, by Percent of Population, 2002(cont.)

Source: Oregon Statewide Comprehensive Outdoor Recreation Plan, Oregon State Parks Department, 2002

Sports and activities with high participation rates that are applicable to the City include: sightseeing and driving for pleasure (42% participation within Region Three), walking for pleasure (31%), running/walking for exercise (30%), nature or wildlife observation (30%), picnicking (27%), visiting cultural or historical sites (26%), hiking (23%), biking (22%), bird watching (20%), fishing (19%), outdoor photography (18%), RV/Trailer camping (14%), golf (14%), and using playground equipment (11%).

The SCORP also identified activities with the most growth and biggest declines in regions 2 and 3 (Willamette Valley Counties) between 1987 and 2002. High growth activities include:

• Nature/Wildlife Observation: +6,150,751 user occasions; +254% growth in user occasions

- Golf: +4,332,266 user occasions; ++224% growth in user occasions
- Using Playground Equipment: +3,392,710 user occasions; +114% growth in user occasions
- Sightseeing/Driving for Pleasure: +2,485,198 user occasions; +69% growth in user occasions
- Baseball: +1,810,203 user occasions; +131% growth in user occasions

Activities that experienced the biggest declines in user occasions included:

- Swimming in an Outdoor Pool: -2,354,221 user occasions; 45% decline in user occasions
- Outdoor Tennis: -609,279 user occasions; -40% decline in user occasions
- Outdoor Volleyball/Badminton -438,394 user occasions; 38% decline in user occasions

All of these activities are available in or near Lebanon. Moreover, the relative increase or decline of a specific activity does not necessarily equate to a high priority need. For example, swimming in outdoor pools was the activity with the largest use decline in Regions 2 and 3 between 1987 and 2002. The SCORP, however, ranks outdoor pool facilities in Region 3 as 6th highest priority need statewide. The SCORP also identifies Region 3 facility shortages for the following activities (not listed in any priority order):

- Walking for pleasure on local community or backcountry trails (all surfaces)
- Running/ walking for exercise on unsurfaced local community or backcountry trails
- Hiking on local community or backcountry trails (all surfaces)
- Biking on surfaced local community and backcountry trails
- Using park playground equipment
- Outdoor Tennis
- Outdoor basketball
- Football/ rugby/ soccer
- Baseball/ softball
- Freshwater Beach Activities
- Total nonmotorized boat ramp use

- Fishing from a dock or pier
- Picnicking

All of the activities listed above can be provided by municipal parks systems. Moreover, many of the activities are primarily provided by municipal parks systems. Coordinating facility improvements with regional needs identified in the SCORP will not only provide Lebanon with a better park system, but will provide the region with needed facilities.

The SCORP also identified a set of funding priorities for Region 3 which includes Benton, Linn and non-coastal Lane Counties:

- 1. Funding priority for major rehabilitation of existing outdoor recreation facilities. Examples of major rehabilitation projects include irrigation systems, play equipment, lighting, picnic shelters, restrooms, retrofitting of facilities for ADA accessibility, and river access facilities.
- 2. Funding priority for recreational trail (non-motorized) connectivity. Provide more connectivity between parks, schools, and senior centers. Funding priority should be given to projects connecting communities, existing parks, and that better connect parks into the existing transportation network.
- 3. Funding priority for river corridor acquisition. Provide funding priority for projects providing river and water access.

This Plan includes several projects in each of these categories. The City should continue to monitor the funding priorities as identified by Oregon State Parks and apply for grant funds as appropriate.

Local Participation Trends

Identifying popular recreational activities among City residents is one method to determine park usage and assess the need for additional park facilities and amenities. To better understand local participation patterns, the planning process included a survey of Lebanon households.¹² Table 4-4 shows the top ten activities that Lebanon residents participate in at least once a week.

¹² Appendix B includes the full survey results.

Recreation Activity	Frequently 1 or more times/week
Walking/Hiking	33%
Dog Walking	25%
Bicycling	17%
Playground Use	12%
Wildlife Viewing	11%
Jogging	11%
Group Exercise Class	9%
Picnics/BBQs	8%
Fishing	8%
Basketball	8%

Table 4-4. Frequent Activities ofSurvey Respondents

Source: Community Planning Workshop, Lebanon Parks Survey, 2005

The top six recreational activities for survey respondents included: walking/hiking, nature enjoyment, bicycling, playground use, wildlife viewing, and jogging. These recreational activities require the development and maintenance of trails, contiguous sidewalks and protected crosswalks, playgrounds, and additional passive recreation amenities.

Park Use and Perceptions of the Lebanon Park System

The City of Lebanon Parks Survey was distributed to 1,200 randomly selected households in Lebanon (see Appendix B for complete survey methodology). A total of 284 households returned their completed surveys for a 24% response rate. The survey responses are an important means of gaining insight into the community's needs and desires. These ideas are incorporated into this Plan.

In addition to gauging local participation trends (as displayed in Table 4-4), the purpose of the survey was to discover residents' opinions about: the importance of parks; the features and amenities they would like in their parks; the frequency of park use, and; resident satisfaction of parks.

How important are parks?

Survey respondents indicate that they place a high value on park and recreation facilities in their community. The results of the community survey show that parks are an important part of Lebanon's quality of life. Over 85% of survey respondents indicate that parks are either "very important" or "somewhat important," while only 2% felt that parks were either "somewhat unimportant" or "very unimportant." These findings suggest that parks are important to residents and the City should consider parks to be a high priority.

What are important park characteristics?

Survey respondents were asked to indicate the level of importance regarding a variety of characteristics related to existing and/or new recreational facilities in Lebanon. This allows the City to better understand what the community values within their park system. The various characteristics were divided into five categories, as shown in Table 4-5: (1) general features, (2) facilities, (3) sports fields, (4) sports courts, and (5) park classifications.

Category	Very Important	Important	Neutral	Unimportant	Very Unimportant	Don't Know
Features						
Close to home or work	28%	35%	29%	4%	2%	2%
Facility is well-maintained	76%	16%	5%	0%	1%	2%
Not crowded	23%	39%	30%	5%	1%	2%
Convenient hours of operation	42%	39%	14%	2%	2%	2%
Safety	74%	16%	7%	0%	2%	2%
Facilities						
Activity Center	26%	27%	33%	6%	2%	5%
River Access	22%	35%	31%	8%	2%	3%
BMX Bike Park	15%	21%	39%	13%	6%	6%
Community Center	19%	39%	31%	6%	3%	3%
Community Gardens	19%	30%	35%	9%	4%	4%
Library	51%	25%	16%	16%	3%	2%
Paved Trails	28%	37%	19%	9%	3%	3%
Unpaved Trails	22%	35%	35%	6%	2%	3%
Playgrounds	22%	31%	35%	6%	2%	3%
Picnic Areas	56%	33%	7%	1%	1%	2%
Skatepark	55%	35%	6%	1%	1%	2%
Water Play Fountain	26%	26%	32%	7%	7%	3%
Boat Launch	21%	28%	35%	7%	4%	4%
Water Trail	21%	30%	37%	7%	2%	3%
Special Events Facilities	17%	26%	36%	10%	3%	8%
Sports Fields			_			
Baseball	29%	40%	19%	4%	3%	4%
Football	36%	36%	19%	3%	2%	4%
Soccer	27%	32%	29%	7%	2%	4%
Sports Courts			_			
Basketball	34%	35%	22%	4%	2%	4%
Racquetball	36%	36%	18%	3%	3%	4%
Tennis	18%	25%	36%	11%	4%	5%
Volleyball	29%	38%	23%	3%	3%	4%
Parks						
Mini parks	18%	36%	33%	5%	4%	3%
Neighborhood parks	46%	35%	14%	2%	2%	2%
Community parks	41%	34%	17%	3%	75%	3%
Dog Park	24%	24%	30%	10%	9%	3%
Open space (undeveloped)	23%	15%	39%	10%	8%	6%

Table 4-5	Importance	of Park	Characteristics
1 abie 4-5.	importance	UI Faik	Characteristics

Source: Community Planning Workshop, Lebanon Park Survey, 2005

As-highlighted in Table 4-5, survey respondents place high importance on well-maintained facilities, convenient hours of operation, and safety. Important facilities consisted of: activity center, community center, library, paved trails, picnic areas, skatepark, and waterplay fountain. Baseball, football, and soccer fields and basketball, racquetball, and volleyball courts are also important facilities. Neighborhood Parks and Community Parks are the most important park classifications.

In addition to the above features and facilities, lake recreation opportunities, such as boating and fishing, are also important to survey respondents. Over 49% of respondents indicated that the City should provide these opportunities. Of these, 81% (of survey respondents) wanted lake and pond fishing, 76% wanted small boat sailing or rowing, 65% wanted canoeing, and 41% wanted small boat motorized or flat water kayaking opportunities.

What and how often area parks used?

The frequency of city park use by survey respondents is shown in Table 4-6. The survey results indicate that most developed city parkland is "rarely" or "occasionally" used. River Park has the highest percentage of use with 9% of survey respondents using the park between one to seven times per week. Booth Park, Century Park, Gills Landing, Ralston Square, and Bob Smith Park (formerly Weldwood Park) also have a high percentage of use with at least 5% of survey respondents using the parks between one to seven times per week. Academy Square received the lowest percentage of usage by survey respondents with 89% indicating that they "never" or "rarely" used the park.

These results are not surprising considering that River Park, Booth Park, Century Park, Ralston Square, and Bob Smith Park are large facilities containing the highest concentration of recreational facilities and opportunities. The high percentage of use at Gills Landing is most likely attributed to use of the boat launch, which indicates that there is a demand for this type of facility. The use of Gills Landing is estimated to be higher than represented in the survey because the RV Park was under construction at the time of the survey.

Park Facility	Never	Rarely (1-3)	Occasionally (4-12)	Sometimes (2-3)	Often (1-3)	Daily (4-7)	Don't Know/Never
Academy Square Park	81%	times/year 8%	times/year 2%	times/month 2%	times/week	times/week	Use 7%
Booth Park	38%	36%	13%	8%	4%	1%	
						170	
Burkhart Creek Trail	83%	6%	1%	1%	1%		9%
Century Park	32%	29%	24%	8%	5%	2%	1%
Christopher Columbus Park	68%	13%	7%	5%	2%	0%	5%
City Hall	67%	17%	9%	2%	1%		4%
Eagle Scout Trail	85%	6%	1%	0%	0%	0%	7%
Gill's Landing	30%	29%	24%	10%	4%	2%	
Gill's Landing Campground	80%	13%	1%	1%	2%		0%
Had Irvine Park	85%	6%	0%	0%	0%		8%
Jaycee Park	84%	6%	3%	1%	0%		5%
Library Park	72%	12%	10%	2%	2%	0%	2%
Mural Park	82%	10%	5%	1%	1%		2%
Pioneer Cemetery Park	76%	13%	5%	2%	1%	1%	2%
Pioneer School Park	79%	11%	4%	2%	1%	0%	3%
Ralston Square Park	34%	26%	24%	9%	3%	2%	2%
River Park	16%	29%	32%	13%	5%	4%	1%
Santiam Travel Station	76%	14%	3%	2%			4%
Santiam Riverfront	62%	14%	11%	5%	1%	1%	6%
Santiam School Park	86%	5%	2%	2%	0%	0%	5%
Weldwood Park	58%	20%	13%	5%	5%	1%	2%

Table 4-6. Park Use Per Household in Lebanon

Source: Community Planning Workshop, Lebanon, Parks Survey, 2005

The survey respondents that indicated they "never" or "rarely" used park facilities for the following reasons: don't know where parks are (94%); inadequate facilities (49%), and; condition of facilities (49%).

How satisfied are residents with Lebanon's Parks?

In prioritizing improvements for citywide facilities and services, the City should consider the community's level of satisfaction with the park system. Figure 4-1 shows that nearly 39% of respondents are "very satisfied" or "satisfied." with Lebanon's park system. In contrast, 31% of respondents are "dissatisfied" or "very dissatisfied" with the park system. These findings suggest that some survey respondents are not completely satisfied with the current state of the park system.

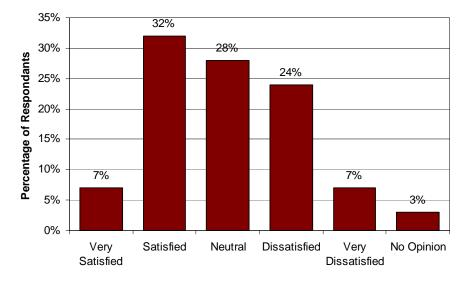


Figure 4-1. Satisfaction Level with Lebanon's Park System

Source: Community Planning Workshop, Lebanon Parks Survey, 2005

The survey also asked respondents how satisfied they were with the quality of individual parks in Lebanon. Table 4-7 shows the satisfaction rating for each park. Century Park, Gills Landing, Ralston Park, and River Park received the highest satisfaction from survey respondents. Over 38% of the respondents are either "very satisfied" or "satisfied" with these parks. Booth Park and River Park received the lowest satisfaction from survey respondents. Over 23% of the respondents are either "dissatisfied" or "very dissatisfied" with these parks. The contradictory satisfaction among survey respondents regarding River Park indicates that the park is providing some necessary facilities, but for the most part, is not meeting the needs of the community.

The overwhelming majority of responses affirm that residents "don't know" how satisfied they area with Lebanon's parks, which indicates that survey respondents were either unaware of these areas or do not frequent them enough to specify a satisfaction level.

	Very				Very	Don't
Facility	Satisfied	Satisfied	Neutral	Dissatisfied	Dissatisfied	know
Academy Square Park	2%	4%	13%	5%	3%	73%
Booth Park	6%	24%	26%	16%	7%	21%
Burkhart Creek Trail	1%	2%	11%	1%	2%	83%
Century Park	9%	29%	22%	10%	5%	25%
Christopher Columbus Park	3%	11%	17%	6%	6%	57%
City Hall	6%	6%	22%	5%	4%	57%
Eagle Scout Trail	2%	1%	9%	1%	2%	85%
Gills Landing	13%	28%	25%	8%	5%	21%
Gill's Landing Campground	12%	14%	20%	7%	4%	42%
Had Irvine Park	1%	1%	10%	1%	2%	84%
Jaycee Park	3%	3%	17%	4%	7%	66%
Library Park	6%	11%	25%	5%	3%	50%
Mural Park	5%	11%	23%	6%	5%	50%
Pioneer Cemetery Park	4%	6%	22%	6%	5%	57%
Pioneer School Park	3%	6%	21%	3%	2%	65%
Ralston Square Park	21%	18%	18%	8%	4%	31%
River Park	15%	26%	23%	14%	12%	11%
Santiam Riverfront	4%	10%	16%	3%	5%	62%
Santiam Travel Station	7%	10%	17%	3%	5%	58%
Santiam School Park	1%	5%	16%	4%	3%	71%
Weldwood Park	10%	16%	23%	6%	3%	40%

Table 4-7. Satisfaction Level by Park

Source: Community Planning Workshop, Lebanon Park Survey, 2005

Park System Needs

Parks and recreation facilities are important to communities and to the residents of Lebanon in particular. However, many residents see opportunities for improvement in the park system. Through the public involvement process, residents voiced suggestions, ideas, and concerns for Lebanon's park system. After reviewing recreation trends, survey results, and input from the community and youth workshops, several key park system needs emerge. Understanding these needs will help the balance and prioritize park improvements, park acquisition, and park maintenance. The following are the system-wide needs that surfaced:

- Increase community awareness
- Provide a range of park types
- Increase connectivity through pedestrian and bicycle trails
- Enhance park amenities
- Enhance park maintenance

- Provide park facilities for all age groups
- Enhance ADA accessibility
- Ensure adequate funding

These needs are described in detail in the following sections.

Increase Community Awareness

Survey data indicate that many Lebanon residents are not familiar with the City's park system. The data are clear that many respondents have not used many of the City's parks. Additionally, the survey data indicate that parks are important to most residents and that a significant percentage (over 30%) are dissatisfied with maintenance of the park system.

These findings point to a need for a community awareness campaign. The City has already taken some key steps in this direction. A parks brochure is available via the City's website.¹³ The City should explore additional strategies to make residents' aware of the City park system.

Beyond making residents aware of the existing park system, the City should take steps to increase awareness around the costs associated with maintaining the City park system.

Provide a Range of Park Types

A park system with a variety of parks provides the community with a wide range of active and passive recreational opportunities. As discussed in Chapter 3, Lebanon has 15 parks: two mini-parks; three neighborhood parks; two community parks, and one regional park. The City also has a number of other facilities.

Community input highlights the need for additional parks of varying sizes within the community, particularly in the southern areas. Residents also expressed desire for natural areas for preservation of open space, protection of visual aesthetics, and passive recreation.

- *Neighborhood Parks*. Three to five additional neighborhood parks are needed within the City by 2025. These parks should be easily accessible to the surrounding neighborhood and accommodate a wide variety of age and user groups.
- *Community Parks*. The Plan does not identify a need for additional community parks. However, the Plan recommends further development of Bob Smith Park.
- *Regional Parks*. The City has one outstanding regional park: River Park. River Park, however, is limited in the types of

¹³ http://www.ci.lebanon.or.us/files/active/0/ParksBrochure.pdf

activities it can support. The community has identified needs for additional ballfields, a desire for flatwater recreation, and other facilities that could be provided in a regional park. Moreover, the City has identified a potential site for a regional park at Cheadle Lake.

- *Open Space and Natural Areas.* The City currently contains limited amounts of open space. Open space areas could provide opportunities for passive recreation, protect wildlife habitat, and preserve visual aesthetics.
- Skatepark. The City currently does not have a skateboarding facility. The Plan identifies a need for such a facility. Moreover, there has been discussion of locating a skate park in Christopher Columbus Park and/or Santiam School Park. The community has discussed the development of a large skatepark (10,000 25,000+ square feet) at Santiam School Park and a small skatepark (+/- 2,000 square feet) at Christopher Columbus Park.

Increase Connectivity through Pedestrian and Bicycle Trails

Residents consistently expressed a desire for increased pedestrian and bicycle paths in the City, connecting parks, schools, and neighborhoods. In particular, residents supported a trail/sidewalk system linking parks and the Santiam River. These trails will enhance recreational opportunities and provide options for alternative transportation.

Enhance Park Amenities

Residents expressed a desire for increased park amenities in existing and future parks. The Plan identifies needs for the following facilities:

- *Community and Event Facilities*, including picnic, barbeque, and community gathering areas.
- *Team Sports Facilities* for football, soccer, baseball, softball, tennis, and volleyball.
- *Swimming or Water Play*, including a swimming area on the Santiam River.
- *Bicycle Facilities*, including bicycle racks in parks, as well as bike lanes and trails.
- *Dog Facilities*, including dog waste stations and small fenced areas in parks where dog waste is a problem and the possible creation of a dog park.

Enhance Park Maintenance

City residents had maintenance concerns. Most concerns focused on vandalism and condition of facilities. These problems can be addressed through increasing staffing levels for maintenance and facility improvements such as turf improvements, additional garbage cans, and increased enforcement of dog and littering laws. However, as the City develops and expands its park system, maintaining high-quality facilities will become more challenging. Establishing and using a maintenance tracking system will help the Parks Department prioritize and manage maintenance needs in the future.

Provide Park Facilities for All Age Groups

The accommodation of various age groups and activities is important to the success of a city's park system. A park system that provides facilities and amenities for a range of ages increases user participation and enhances quality of life in a community. The Plan identifies a need for park features for all ages, including:

- *Children*. Families with young children tend to use parks most often. To encourage park use and accommodate children, it is important to include age-appropriate, safe, and accessible play equipment.
- *Teenagers.* Residents indicated a need for proper park facilities for teens. Facilities or play equipment appropriate for teens may accommodate a greater level of physical activity compared to facilities for children. Such facilities may include a skatepark; basketball, tennis, and volleyball courts, and sports fields. Teens also indicated a desire for additional picnic locations near schools.
- *Adults and Seniors.* Many residents expressed the need for facilities and amenities to meet the recreational needs of adults. There was particular interest in increased pedestrian and bicycle trails, wildlife watching opportunities, and recreational classes.
- *All ages.* Park features like picnic areas, benches, field space, and trails can benefit all members of the community.

Enhance ADA Accessibility

Many residents expressed a need for improved accessibility to existing park and recreation facilities in Lebanon and a desire for additional accessible features in new parks. The facilities cited most often were ADA accessible trails and restrooms. The City has conducted an ADA assessment of park facilities and has made improvements to facilities in order to meet ADA standards.

Recreation facilities are required to be ADA accessible under Titles II and III of the Americans with Disabilities Act. All improved park

facilities have been built to Title II and III specifications and all proposed facilities will conform. Meeting ADA accessibility standards allows all of Lebanon's residents to use and enjoy the parks without restriction.

Ensure Adequate Funding

Sufficient funding is critical to a successful park system. The City will need to access a range of funding options, which are discussed in Chapter 8. Survey results show that residents are most supportive of donations, grants, partnerships, and volunteer arrangements for the development and operation of parks. These strategies should be encouraged and complement funding though tax revenue and SDCs.

Chapter 5 Park Design Guidelines

The following policies and design standards apply to the acquisition and/or development of parks, open space areas and trail systems. Once adopted by the City, they will provide direction to the Staff, Planning Committee and City Council regarding acquisition and development decisions.

General Design Elements

Park elements and facilities vary according to park classification, though certain design elements should be common to all parks:

- Meet and (where possible) exceed ADA guidelines for accessibility.
- Environmental sustainability and stewardship, including:
- Drought-tolerant native plantings with low water-use, including eco-turf (low water-use lawn)
- Energy-efficiency lighting (such as metal-halide and fluorescent), operated by timers and/or sensors (i.e. daylight sensors)
- Non-motorized transit access: bike racks, pedestrian and trail access, and public transit access
- Design for safety: high visibility, site lighting (park/path/parking), avoid hills or mounds that block sightlines;
- Slip-resistant paving;
- Playgrounds should be inspected by a National Playground Safety Inspector and conform to: (a) consumer Products Safety Commission, American Society of Test/Measurement; (b) Americans with Disabilities Act (ADA), and (c) International Play Equipment Manufacturers Association standards.
- Trash receptacles, especially near picnic, play, and activity areas and along trails.
- Benches, especially near transit access/play/activity areas and spaced evenly along paths.

Design Guidelines by Park Classification

Parks are classified as either Mini Parks, Neighborhood Parks, Community Parks, Regional Parks, Special Use Areas, Natural Open Space, or Trails and Connectors following NRPA standard methodology.

Mini-Parks

Mini-parks, tot lots or children's playground are all small single purpose playlots designed primarily for children. They are small and are often limited to a single residential lot. Usually they do not exceed one acre in size. Because of their size, facilities are usually limited to a small grass area, a children's play area and a bench or picnic table.

Policies and Development Criteria:

- 1. Parks of this type should not be developed unless there is no other option available for larger park sites.
- 2. There is no size requirement for mini-parks although they should be at least one half acre in size.
- 3. Appropriate facilities usually include:
 - a. Children's playground (with drinking fountains if park is plumbed)
 - b. Open grass play area
 - c. Picnic tables and/or benches
 - d. Fountain or water feature
- 4. Site selection criteria:
 - a. The site should be central to the area it serves and mostly flat in nature.
 - b. If possible, walking distance should not exceed onequarter mile for the area it serves.

Neighborhood Parks

Neighborhood parks are designed primarily for non-supervised, non-organized recreation activities. They are generally small in size (1-10 acres) and usually serve a radius of approximately one half mile. Since these parks are located within walking and bicycling distance of most users, their facilities welcome regular use by both adults and by neighborhood youth of all ages.

Policies and Development Criteria:

1. The site should be reasonably central to the neighborhood it serves.

- 2. If located separately from a school site, neighborhood parks should be in the 1-10 acre range with five acres being optimum. However, as a practical point, the City may be forced to accept smaller parcels for neighborhood parks in areas where little vacant land is left.
- 3. At least 50% of the site should be flat and usable and provide space for both active and passive uses.
- 4. League quality sport fields should be discouraged from neighborhood parks and encouraged in community parks or special complexes.
- 5. Appropriate facilities include:
 - a. Drinking fountains
 - b. Plumbed restrooms
 - c. Children's playground
 - d. Multi-use practice fields for baseball, softball, soccer, football, etc.
 - e. Paved multi- or single-use court surfaces (basketball, tennis, etc.)
 - f. Sand volleyball courts
 - g. Unstructured open play area (paved and/or sand)
 - h. Open lawn for play and picnics
 - i. Sheltered picnic areas
 - j. Internal pathway systems
 - k. Water features (such as interactive or decorative fountains)
 - 1. Community gardens
 - m. Native plant gardens
 - n. Off-leash dog areas
 - o. Art installations (as sculpture, within kiosks, as artistic site furniture, etc. Can be designed and built by community members/local youth.)
 - p. Skate areas
- 6. Parking requirements:
 - a. Minimum of 3 spaces per acre of active park area.

- b. If the site has adequate on-street parking that does not conflict with adjoining uses, then the parking ratio can be reduced.
- c. The design should encourage access by foot, bicycle, or other non-motorized transport.
- d. Public transit should be within easy walking distance.

Community Parks

A community park is primarily oriented towards active and structured recreation opportunities. In general, community parks are designed for organized sports and community-wide events. In some cases, community parks also provide indoor facilities or specialized facilities of a community-wide interest.

Where there are no neighborhood parks, the community park can also serve this function as well. Community parks serve a much larger area and offer more facilities. As a result, they require more in terms of support facilities such as parking, restrooms, play areas, etc. They usually exceed 10-15 acres in size and often have sport fields or similar facilities as the central focus of the park.

Policies and Development Criteria:

- 1. The minimum size should be 5 acres with the optimum being 15-20 acres.
- 2. Acquisition of community park sites should occur far in advance of its actual need.
- 3. At least ten acres of the site should be usable for active recreation use. Community parks should have drinking fountains and plumbed restrooms. Appropriate facilities include those of neighborhood parks, as well as:
 - a. Plumbed restrooms
 - b. Dedicated sports fields for league play (football, soccer, baseball, softball, etc.)
 - c. Regulation tennis courts
 - d. Both inter- and intra-park trail systems
 - e. Special landscaped areas:
 - i. Community gardens
 - ii. Native plant gardens
 - iii. Other interpretive/cultural areas (animals, cultural gardens, environmental sustainability, etc.)
 - f. Space for special outdoor events

- g. Amphitheater
- h. Open turf (may be combined with sports field)
- i. Water park/pool
- j. Specialized buildings:
 - i. Community centers (Youth/Adult)
 - ii. Libraries
 - iii. Shops (bookstore, café, etc.)
 - iv. Gym
- 4. Parking requirements:
 - a. Dependent upon park activities; a minimum of three (3) off street spaces per acre of active park area.
 - b. Bicycle and public transit should be encouraged through the use of bike racks, bike trails, and transit stops
- 5. Site selection criteria:
 - a. The site should be reasonably central to the area it serves.
 - b. The park should be located on an arterial or collector street.

If possible, the site should have a natural area or heavy landscaped setback to help buffer active uses from adjacent residential areas.

Regional Parks

Regional parks are large recreational areas that serve an entire region. Often they attract visitors far beyond the boundaries of the City. They are usually large in size and often include one specific use or feature that makes the park unique. Most these parks are limited to passive uses and can attract large numbers of people from a wide region.

Policies and Development Criteria:

- 1. Prior to the addition of a regional park, the City should prepare a detailed maintenance cost analysis to determine its impact upon the maintenance system.
- 2. The regional park should be designed to meet a wide range of activities and interests but should emphasize the features that make it unique.

- 3. If the site will attract large volumes of traffic, access should be via an arterial street, bicycle paths, and/or public transit access points.
- 4. Parking requirements will be dependent upon the activities offered and level of service provided.
- 5. Facilities in the park will be dependent upon its natural features and its intended use. Possible facilities could include those of community parks, as well as:
 - a. Viewpoints
 - b. Trail systems
 - c. Special or unique physical natural features (ponds, lakes, rivers, animal habitats, and other geological features)
 - d. Interpretative areas (native flora and fauna, geological features, indigenous cultural artifacts/elements, etc.)
- 6. These parks can contain heavily wooded or environmentally sensitive areas as long as they are protected from active visitor use and/or abuse.
- 7. Location criteria:
 - a. Location is most often determined by the features it offers (rivers, lakes, or other natural elements.)

Special Use Areas

Special use areas are miscellaneous public recreation areas or land occupied by a specialized facility. Some of the uses that fall into this classification include special purpose areas, waterfront parks, landscaped areas, community gardens, off-leash dog parks, single purpose sites used for field sports, or sites occupied by buildings.

Policies and Development Criteria:

Prior to the addition of any special use area, the City should prepare a detailed maintenance cost analysis to determine its impact upon the maintenance system.

Natural Open Space

Natural open space is defined as undeveloped land primarily left in its natural environment with recreation uses as a secondary objective. It is usually owned or managed by a governmental agency and may or may not have public access. This type of land often includes wetlands, steep hillsides or other similar spaces. In some cases, environmentally sensitive areas are considered as open space and can include wildlife habitats, stream and creek corridors, or unique and/or endangered plant species.

Policies and Development Criteria:

- 1. Prior to acquiring an open space site, a thorough site analysis (including a Level 1 environmental assessment) should be made to determine if unique qualities and conditions exist that warrant the open space designation.
- 2. Where feasible, public access into these areas should be encouraged, but environmentally sensitive areas protected from over-use. Encourage access via public transit (when feasible) and/or limit private automobile access, especially for environmentally sensitive areas.
- 3. Improvements should be kept to a minimum, with protection of the natural environment emphasized.
- 4. The City should place its emphasis on acquiring open space that is environmentally sensitive or otherwise valuable for outdoor recreation.

Trails and Pathways

Trails and Pathways are designed to provide walking, bicycling and other non-motorized means of linking various parts of the community. Trails can be designed for a single type of activity or be multi-purpose in nature. They should be more recreation-oriented in nature rather than emphasizing a transportation system. Both paved and unpaved trails are appropriate. Some of the possible recreation trail uses include: bicycle and mountain bike riding, walking, hiking, and nature walks.

Policies and Development Criteria:

- 1. The primary purpose of recreation trails is to provide a recreation experience. Transportation to other parts of the community should be the secondary objective. However, if trails connect to each other, the parks, and the urban infrastructure, they also promote park use, and can be a step in favor of non-motorized transport, resulting in healthier residents and a healthier, more sustainable environment.
- 2. Whenever possible, recreation trails should not be part of a street roadway.
- 3. Recreation trails should be interesting to the user and capitalize on scenery or other enjoyable sights. Trails that follow natural watercourses, traverse interesting scenery or cross areas of outstanding beauty should provide an interesting and enjoyable experience for the trail user.
- 4. Trails should be looped and interconnected to provide a variety of trail lengths and destinations.

- 5. Trail routes should take into account soil conditions, surface drainage and other physical limitations that could impact the area from over-use.
- 6. Where trail routes use existing streets, the pathway should be designed to minimize the conflicts between motorists and the user.
- 7. Some trails should be barrier-free and meet or exceed ADA requirements for accessibility.
- 8. The trail system should be designed to link various parts of the community as well as existing park sites.

ADA Design Requirements

In 1990, Congress passed the Americans with Disabilities Act (ADA), which is the most recent in a series of laws relating to handicap access. The intent of this law was to strengthen the accessibility requirements for all facilities used by the public. As it relates to park and recreation facilities, the law is intended to insure that a person with a disability has the same opportunity to achieve recreation goals as those without a disability.

Essential to the ADA is the belief that facilities shall be provided in the most integrated setting possible. A public agency is not obligated to guarantee participation but to only provide the opportunity. In addition, structural changes are not necessarily required if other methods will result in equal access.

The definition of disability varies widely and includes a variety of impairments and limitations. This includes people with mobility impairments, visual limitations, hearing impairments, mental retardation, learning impairments and emotional disabilities. In addition, it includes elderly citizens as well as people with temporary disabilities, such as a broken arm or leg. It is estimated that 57% of the population has some sort of disability or physical limitation.

Meeting ADA Requirements for Existing Facilities

The approach to meeting accessibility requirements for existing park and recreational facilities is based on the significance and/or relative level of development of the site. The more significant and intensively used a recreation area becomes, the greater the accessibility must become. Recreation areas that are highly developed such as neighborhood parks, community parks or special use areas require a high level of accessibility. These types of recreation areas should be accessible to people with all types of disabilities. In contrast, very passive areas, such as natural open space that has little development and seldom used, requires less accessibility. Where evaluation of existing facilities becomes difficult is when an accommodation would result in a substantial economic burden or would require a major change to the nature of service. Under these conditions, a park and recreation agency may refuse to make the accommodations. However, determining a substantial economic burden is difficult. Factors that should be considered include: the cost of change as it relates to the overall operating budget of the agency, the actual cost of the change, the number of individuals who would benefit and the availability of existing funds within the current operating budget.

Meeting ADA Requirements for New Facilities

Meeting ADA requirements for new development is easier and slightly different. The development of new parks and recreation facilities allows a greater flexibility in terms of design opportunities for disabled. Because the intent of ADA is to provide a disabled person with the opportunity to experience a full range of recreational opportunities, new park and recreation facilities should be designed to provide experiences for all ability levels. Individuals with disabilities who enjoy a challenge should be accommodated as well as those who prefer easier outdoor recreation experiences. Ideally, individual sites should provide a full range of opportunities for those disabilities.

However, due to size and physical characteristics of some sites, offering a variety of ability levels is not always possible. Due to their size, larger sites often have a greater opportunity for accommodating varying levels of development and as a result may require greater accessibility. In general, recreational facilities should provide the highest practical level of access to people with disabilities. Keep in mind, however, that access to facilities may be limited due to physical features of the site.

Parkland Acquisition Criteria

The City should assess the following criteria when examining the suitability of potential parkland:

- The topography, geology, access to, parcel size, and location of land available for dedication/purchase;
- Potential adverse/beneficial effects on environmentally sensitive areas;
- Compatibility with the Parks Plan at the time of dedication/purchase;
- Size and location relative to existing developed parks;
- Vehicular and pedestrian access to the site; and
- Parkland need based on providing a distributed LOS to all neighborhoods.

The following scoring matrix (Table 5-1) can be used to determine the suitability of land for dedication/purchase. The matrix rates the site for its environmental attributes and its compatibility with the goals of the Master Plan. Tax lots that receive a score of three or more should be further considered for acquisition.

Criteria	Meets Criteria (Yes=1, No=0, Partially=0.5)	Comments
Is it within an area not currently served by a neighborhood park? (refer to Service Areas Map – Map 3-2)		
Consisting of predominantly flat topography or containing a level area > 1 acre in size		
Is it compatible with the Parks Plan and Public Facilities Element of the Comprehensive Plan?		
Is it identified in the Parks Plan Acquisition Strategy or Capital Improvements Program?		
Is the site accessible by multiple transportation modes or can it be made accessible by multiple transportation modes? (refer to Trails and Pathways Map – Map 7-2)		
Are there potential benefits to the protection of environmentally sensitive areas (wetlands, floodplain, forest land, etc.) or natural, historic, or cultural resources or scenic views?		
TOTAL		

Table 5-1. Scoring Matrix for Parkland Donations and Acquisitions

Source: Community Planning Workshop (CPW) 2005

Chapter 6 Goals, Objectives, and Recommendations

This chapter contains goals and objectives that will guide the development and operation of the Lebanon park system. It also presents a set of specific recommendations for the acquisition, development, operation and management of the park system.

Goals

This section provides goals and objectives to guide the development and maintenance of parks and open space in the Lebanon planning area. The goals and objectives are intended to facilitate the full capacity of the Lebanon parks and recreation system; to set the stage for development of a high quality, equitable system of parks and recreation facilities and services. To be successful, the City will implement the goals and objectives identified through the Capital Improvement Program and the Parkland Acquisition Strategy.

Together, these goals and objectives provide a framework for the City to work toward effective implementation of the overall Lebanon Parks Master Plan. To succeed, specific tasks will need to be identified as individual projects. This plan defines goals and objectives as follows:

- **Goals** are intended to represent the general end toward which an organizational effort is directed. Goals identify how a community intends to achieve its mission and establish a vision for the future. The following goals are statements of the community's aspirations as they relate to park, recreation and open space lands and services.
- **Objectives** are measurable statements, which identify specific steps needed to achieve the stated goal. Often one goal will have a number of objectives.

Goal 1: Parks Planning

Establish a coordinated process for park planning, park acquisition and development that involves citizens and community groups.

Objective 1.1.	Engage stakeholder groups, community members, and other local regional recreation providers in the parks planning process.
Objective 1.2.	Update the Parks Master Plan every five years to ensure it continues to address the needs of the community.

Objective 1.3. Develop a trails acquisition and construction plan and implement it through the Capital Improvements Program.

Goal 2: Park Design

Provide an environment in all the City's park facilities that is conducive to user safety, health, enjoyment, and wellbeing, through design and management efforts.

Objective 2.1.	Develop new parks to be ADA accessible. Wherever appropriate and possible, upgrade existing park facilities to make them ADA compliant.
Objective 2.2.	Implement park design standards to ensure that existing and future parks meet these standards.
Objective 2.3.	Design new parks to be attractive, low- maintenance, energy efficient, environmentally sensitive, and cost-efficient.
Objective 2.4.	Promote the use of sustainable, locally available materials and native plant species in park layout and construction
Objective 2.5.	Engage stakeholders and community groups in park design and development.

Goal 3: Park Maintenance and Operation

Manage and operate all sites to maintain a safe and clean parks system.

Objective 3.1.	Upgrade and/or replace facilities or equipment that is in poor condition i.e. restrooms, playground equipment, picnic facilities, etc.
Objective 3.2.	Continue to repair acts of vandalism or other damage within 48 hours or as soon as possible.
Objective 3.3.	Continue to provide a continuous training program for permanent employees to enhance professional maintenance operations. Ensure that seasonal staff is adequately trained for the job duties assigned to them.
Objective 3.4.	Increase staffing for maintenance and operations.

Goal 4: Parkland Acquisition

Acquire additional parkland to ensure that all areas of the City are adequately served by park facilities.

Objective 4.1. Acquire land for neighborhood parks in areas within the UGB that are currently underserved by parks.

Objective 4.2.	Ensure that lands acquired through purchase or dedication meet the City's parkland acquisition standards.
Objective 4.3.	Prepare master plans for the development, maintenance, and operation of parklands as soon as possible after acquisition.
Objective 4.4.	Invest Park acquisition funds for those lands that meet the highest priority, identified needs within the planning area.

Goal 5: Natural Resources and Open Space

Acquire and preserve natural areas and open space with unique ecological and regional significance.

Objective 5.1.	Protect the Santiam River corridor, Ridgeway Butte, Santiam Wagon Trail, the Albany-Santiam Canal, Burkhart Creek, Oak Creek, Hospital Slough, Marks Slough, Cheadle Lake, and the ponds at Project Walden.
Objective 5.2.	Preserve areas of open space to protect habitat and corridors that connect to regional open spaces.
Objective 5.3.	Protect riverfront access ways and develop riverfront park sites through direct acquisition of property or cooperation with private developers and public agencies.

Goal 6: Trails and Pathways

Develop pedestrian paths and trails along street rights-of-way, utility corridors, greenways, rivers, and park access routes linking open spaces, residential neighborhoods, existing parklands, places of commerce, public facilities, civic buildings, and school sites.

Objective 6.1.	Work collaboratively with the Trails Committee to develop and implement the Trails Plan.
Objective 6.2.	Expand trails and connections utilizing areas within the floodplain, easements, and parklands to areas not currently served, including both developing and established areas of the city.
Objective 6.3.	Enhance trail signage and create trailheads and kiosks for educational and interpretative services.

Goal 7: Safety

Provide park facilities that are safe for the enjoyment of the entire community.

Objective 7.1. Enforce the operational hours of the parks (Sunrise to Dusk).

Objective 7.2.	Investigate the need for improved security that may include police patrol, citizen patrol, park hosts, and/or electronic surveillance.
Objective 7.3.	Strengthen crime prevention through environmental design strategies that increase visibility and perception of safety in current and future parks.
Objective 7.4.	Design all park facilities with park user safety as a top priority. Seek input from citizen and community groups to ensure safety and high quality park facilities.

Goal 8: Park Awareness

Develop and implement park awareness strategies to educate and inform residents and visitors about the park system.

Objective 8.1.	Develop a citywide park identification system, attractive "Lebanon" signage and directional signage for each park
Objective 8.2.	Establish a kiosk at Ralston Park and River Park that highlights the parks and their uses throughout the City, identifies areas of interest, and provides a detail park system brochure and map.

Recommendations

The recommendations that follow are intended to provide guidance to the Parks Committee/Tree Board as it implements the parks master plan. The recommendations are broad and longterm and provide a framework for system-level improvements. The capital improvements program and acquisition plan (Chapter 7) provide a more specific set of actions to implement the plan.

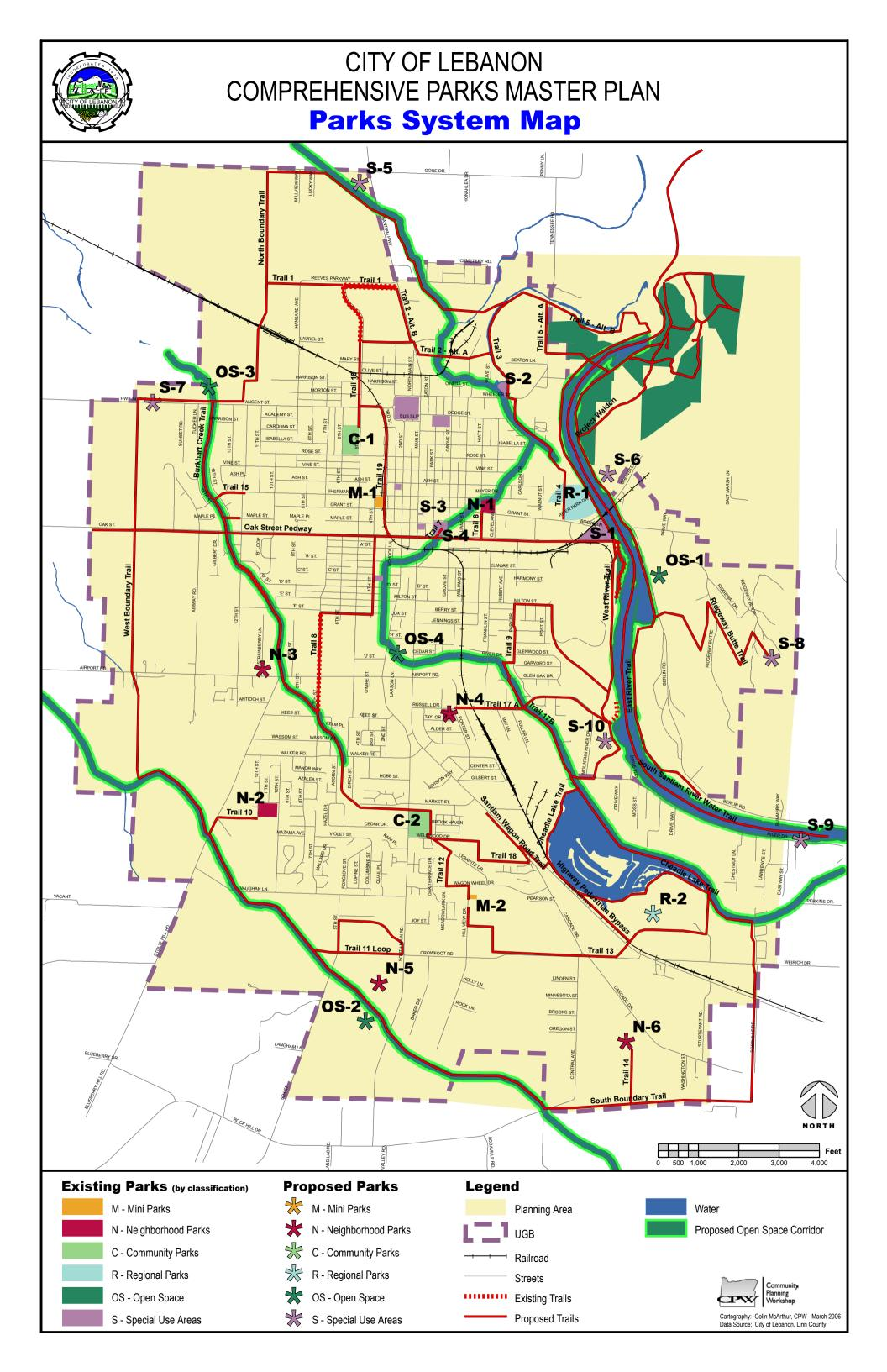
1. Park Facility Plan

The park facility plan is the physical layout of parks, open space, trail systems and other recreation areas. The "ideal park system" is one that consists of a hierarchy of several different types or classifications of parks, each offering different recreational opportunities. By recognizing that different types of parks serve different purposes, a park system can be developed that is easy to manage, more efficient to maintain, reduces conflicts between users and lessens the impact on surrounding neighborhoods.

The basic concept behind the development of the park facility plan in Lebanon is to assure that every neighborhood in the City is served by a neighborhood and/or community park. These types of parks will provide the core of the park system for Lebanon. Other types of parks are intended to compliment the neighborhood and community park system. To achieve this, it means the acquisition of new sites, the development of vacant park sites, modifying existing parks and using school grounds. The facility plan described in this report is organized as follows:

- Park Areas (Mini Park, Neighborhood Parks, Community Parks, Regional Parks, and Special Use Areas)
- Natural Open Space
- Trails and Pathways

The park facility plan covers the area within city limits as well as the unincorporated land in the Urban Growth Area which combine to make up the planning area. An (*) denotes that the park site is located outside or partially outside the city limits. The City does not have jurisdiction over these sites and coordination with Linn County will be necessary to acquire parkland.



Each site is identified by a number and a letter (ex. Site M-1). The number is for identification purposes only. Map 6-1 shows the location of each site. The letter indicates the type of park site coded as follows:

- M Mini-Park
- N Neighborhood Park
- C Community Park
- R Regional Park
- OS Open Space Area
- S Special Use Area
- * Denotes Proposed or Undeveloped Site

The intent of this plan is to show the general location of future park sites and open space areas. Exact size and location will be determined at the time of acquisition by ownership patterns and other factors. The location and arrangement of the park facility plan is designed to serve the City as growth continues.

Mini Parks

Mini parks are often expensive to maintain, provide limited facilities and predominantly serve only a small segment of the population located close to the park. Because of an overriding need for neighborhood and community facilities, the City should evaluate the acquisition and development of Mini Parks with a high level of scrutiny.

Recommendation 1-1	Evaluate future Mini Park acquisition and
	development on a case-by-case basis with a high level
	of scrutiny.

Currently, there are two existing mini-parks in the City, Jaycee Park and Library Park. Carroll Park is an undeveloped Mini Park owned by the City. Recommendations for each of these sites are discussed below.

Jaycee ParkSite M-10.69-acresThis existing park site is located off 4th Street adjacent to the
Santiam-Albany Canal. Currently, this park is undergoing
improvements. The park was initially developed by the Jaycee
organization. Rhodes Warden Insurance has developed a concept
redevelopment plan and is in the process of completing
construction of a restroom/picnic shelter facility, playground, and
walkways.

Recommendation 1-2. Provide support and continue to encourage continued participation by private businesses and individuals to maintain and improve Jaycee Park.

Carroll Park *

Site M-2 0.40-acres

This site is located off Hill View Drive and only contains a small open grass area. The property is too small for a neighborhood park and is bordered by residences on three sides. Because of the limited size and the lack of opportunities for further expansion the City should either consider trading or selling this site, or expand the size of the park site to accommodate a neighborhood park. If the City sells the site, revenue from the sale of this site should be used to acquire and develop a more suitable site to serve the residents of this area.

Recommendation 1-3.

Consider selling the property to fund the acquisition of a larger parcel suitable for a neighborhood park, or expand the park size to accommodate a neighborhood park.

Neighborhood Parks

Neighborhood parks are small in nature (1 to 10-acres in size) and provide primarily non-supervised and non-organized recreation activities for the local neighborhood. The intent of the park facility plan is to provide a neighborhood park within convenient walking distance of all Lebanon neighborhoods. To achieve this objective the City will need to both acquire new sites and upgrade existing sites.

Booth Park

Site N-1 2.36-acres

This park site is located off Grant Street between Hiatt Street and Cleveland Street. Although this park is somewhat smaller than is preferred, it is one of the few developed neighborhood park sites in the City. Facilities at the park include a children's playground, a youth baseball/softball field, an open play area and a picnic shelter. The local Lions Club is affiliated with this park and is a possible source of income for future park improvements.

Recommendation 1-4.	Improve and maintain the youth baseball/softball field as an active recreation use until a suitable replacement facility is provided elsewhere.
Recommendation 1-5.	Replace or relocate the existing backstop at the youth baseball/softball field.
Recommendation 1-6.	Plan for additional improvements including an internal pathway system, upgrading the children's playground, landscaping, on-street parking, and the wooden curbs around the play area should be replaced with standard rounded edge concrete curbs.

Christopher Columbus Park Site N-2 3.26-acres

This park is located off Lindsay Lane between 10th Avenue and 12th Avenue. Facilities at the site include a playground area, a softball/baseball field, a picnic shelter, a basketball court, an open play area and a paved pathway. The City has acquired five lots

directly west of the park that total approximately 0.75-acres. Currently, this area is not irrigated and the existing facilities are in need of improvement. A conceptual development plan for improvements to Christopher Columbus Park is included as Figure 7-2.

Recommendation 1-7. Plan for future improvements including a multi-use playfield (ball diamond and soccer field), a sand volleyball court, expanded irrigation and drainage system, mini-skatepark (2,000 square feet), play area, and sports courts (basketball and/or tennis).

Proposed Airport Road Park * Site N-3 5.00-acres

Currently, this neighborhood does not have any developed parks or recreational areas. The majority of the neighborhood is designated mixed density residential in the City's Comprehensive Plan. Since much of this area is already developed, there are limited options available for potential park sites. One option is to develop a neighborhood park in conjunction with a proposed storm water detention area.

Recommendation 1-8.	Acquire and develop a neighborhood park site in the
	vicinity of Airport Road/Strawberry Lane.

Proposed Porter Street Park * Site N-4 1.42-acres

This proposed park site is located off Russell Drive, just west of the Burlington Northern Railroad. The majority of this area is outside the existing City limits but is within the City's urban growth area. Currently, this neighborhood is underserved and does not have any developed parks. The Porter Street Park site was recently acquired by the City and contains a remnant orchard, several mature trees, and grass areas. A conceptual development plan for Porter Street Park is included as Figure 7-6.

Recommendation 1-9.	Develop Porter Street Park as a neighborhood park with facilities including a multi-use play area, a picnic area, paved internal pathway system, automatic irrigation system, landscaping and trees.
Recommendation 1-10	Explore opportunities to expand Porter Street Park through acquisition of neighboring lands if they become available.

Proposed Oak Creek Park * Site N-5 5.00-acres

This proposed park site is located in southern Lebanon adjacent to Oak Creek. This area is currently outside the existing City limits, but lies within the urban growth boundary. While this general area is currently undeveloped, it has been designated for mixed density residential development. This area is expected to experience rapid growth in the immediate future. The City should look to acquire a neighborhood park site in this area to serve this future neighborhood. If possible, the site should be located adjacent to Oak Creek to provide access to the proposed Lebanon Loop Trail.

Recommendation 1-11. Acquire and develop a neighborhood park site along Oak Creek to serve residents in the southern portion of the City.

Proposed Cascade Drive Park * Site N-6 5.00-acres

This proposed park site is located near Cascade Drive in southeast Lebanon. This area is currently outside the existing City limits but is within the urban growth boundary. The City should acquire a neighborhood park site in this area to serve the future neighborhood. A trail linkage should be provided to connect with the proposed Lebanon Loop Trail.

Recommendation 1-12.	Acquire and develop a neighborhood park site near
	Cascade Drive in southeast Lebanon to serve existing
	and future residents.

Community Parks

Community parks are larger than neighborhood parks and intended to provide a wider variety of uses and activities. They often provide athletic fields or offer other structured recreation activities. As a result, they draw users from a much larger area and require better access. Since traffic and noise can be a problem, this type of park requires a buffer or other separation to reduce the impact on surrounding neighborhoods.

The objective of the park facility plan is to maintain two community parks that will serve the entire Lebanon area. One site located in the northern portion of the City and another in the south. Currently, Century Park serves the northern part of the City and Bob Smith Memorial Park serves the southern part. Following are recommendations for maintaining and improving these facilities.

Century Park

Site C-1 6.25-acres

This existing park site is located just west of 5th Street, across from the Boys and Girls Club. This facility receives a lot of use due to its close proximity to the Boy's and Girls Club. Existing facilities include a softball field, a soccer field, playground area, three lighted tennis courts, two lighted basketball courts, and a picnic area. Although the site is smaller than what is normally preferred for a community park, it does provide many recreational opportunities. Currently, parking is provided by on-street parking surrounding the park. A park right-of-way abuts the park to the north that could be converted to a parking area. Improvements to this park should include a small parking area at this location. The design of the parking area needs to accommodate private residences along Carolina Street that utilize the right-of-way as primary access.

Recommendation 1-13.

Construct a small parking area in the right-of-way that abuts the north edge of the park.

Bob Smith Memorial Park Site C-2 7.70-acres

This existing park site is located on south Main, just south of Market Street. Facilities at the site include three youth baseball/softball fields, a restroom building and a large parking area. The City and the Boys and Girls Club have a joint maintenance agreement for maintenance of the ball diamond infield during softball season. While this park currently functions as a sport field complex, it could offer additional recreational opportunities if additional facilities were added. An undeveloped area of the park facility located north of Weldwood Drive could be developed to include parking, a playground, and picnic areas.

Recommendation 1-14.	Parking lot needs to be asphalted. It was built with recycled asphalt and never sealed. It is currently breaking up and needs to be slurry sealed or have 3 inches of asphalt added to preserve the parking lot. Construct a new or expanded parking area to provide for an additional 15 spaces.
Recommendation 1-15.	Construct a picnic area in the space between ballfields or behind the outfield fence on the south and provide a trail connection to the south.
Recommendation 1-16.	Plan for additional improvements including a multi- use open play area and multi-use paved court.

Regional Parks

Regional parks are intended to serve the entire region. In the case of Lebanon, this could include Albany, Sweet Home and Waterloo. The intent of the park facility plan is to develop a regional park facility that would serve these areas as well as capitalize on the tourists that pass through the city.

River ParkSite R-124.87 Acres

River Park is the largest of all the developed city parks. It is located off Grant Street, on the west bank of the Santiam River. Facilities include a restroom building, picnic shelter, children's playground, open multi-use play area and parking.

One of the problems with this site is the excessive network of roads that travel through the park. This creates a number of small separated areas that are removed from the main body of the park. Another problem with this park is that it has the parts of a neighborhood park, a community park and a regional park. Unfortunately, it does not meet the full needs of any of these types of parks. A conceptual development plan to address these issues and for additional improvements to River Park is included as Figure 7-4.

Recommendation 1-17. Open up more of the waterfront for viewing and access and develop fishing access points.

Recommendation 1-18.	Plan for improvements including a small group picnic area, medium-sized picnic shelters, new children's playground, parking and access, paved pathway system, large community shelter, riverfront trail system, and sports courts.
Recommendation 1-19	In addition to the proposed improvements there is a significant opportunity to expand the size of the park by acquiring the 2.58-acre property directly to the north which is currently owned by the City of Albany.

Proposed Cheadle Lake Regional Park * Site R-2 93-acres

A multi-use regional park attracting large groups of people could be developed in the Lebanon area. If developed, this park, because of its size, should be designed in a manner and have the facilities to generate substantial revenue. Potential activities in this type of park are numerous and include: large group picnics; a place for large group gatherings (ex. Strawberry festival); RV camping; boating and fishing; trails; reserved areas for hosting sporting events, music events, etc. A conceptual development plan, illustrating the site's potential as a multi-use regional park, has been prepared by the City and is included as Figure 7-7.

The Cheadle Lake site provides potential to accommodate many if not all of these facilities. The site is located east of Highway 20, adjacent to Cheadle Lake outside the City limits but within the urban growth boundary. It is designated for general industrial use in the City's Comprehensive Plan.

The Lebanon Community Foundation, a local nonprofit organization is actively pursuing the development of this site as a joint venture between the city and their organization. The Lebanon Community Foundation is interested in securing the site, garnering financial support, providing access to infrastructure, and developing park and festival facilities on the site. The organization has drawn up an eight phase implementation plan which began in 1997 and is scheduled for completion in 2011. The Lebanon Community Foundation's conceptual development plan for Cheadle Lake Park is included as Figure 7-8.

Recommendation 1-20.	Evaluate the feasibility and developing the Cheadle Lake Site as a multi-use regional park.
Recommendation 1-21.	Prepare an updated conceptual development plan for future development of the Cheadle Lake Site.

Special Use Areas

Special Use Areas are miscellaneous sites that do not fit into any of the other categories. These sites are discussed below.

Gill's Landing

Site S-1 6.23-acres

This park is located south of Grant Street, along the west bank of the Santiam River. The site contains a boat launch, RV park, campground, parking, and picnic areas. Currently, Gill's Landing is the only park in the Lebanon area that provides boating facilities and physical access to the Santiam River. Physical access to the river is limited. The City should develop a beach swimming area and create fishing access points between Gill's Landing and River Park to open up the waterfront for viewing and access. Gill's Landing is also a central access point to several proposed trails in the Trails Plan including the Project Walden, West River Parkway, and East River Parkway. The area can function as a trailhead if facilities are provided.

Recommendation 1-22.	Create a beach swimming area and develop fishing access points between Gill's Landing and River Park.
Recommendation 1-23.	Develop trailheads connecting to the Project Walden, West River Parkway, and East River Parkway trails.

Had Irvine ParkSite S-21.38-acres

This park site is located off Wheeler Street and is adjacent to the Albany-Santiam Canal. Currently the site is undeveloped and consists only of an open grass area. Pioneer School students, under the direction of a biology teacher, have installed some riparian plantings along the Mark's Slough and have conducted invasive species removal. Had Irvine Park is a key access point for the Lebanon trails system and can serve as trail head. The site also provides interpretive and educational opportunities associates with natural area restoration and enhancement. A conceptual development plan for improvements to Had Irvine Park is included as Figure 7-5.

Recommendation 1-24. Plan for improvements including a small parking area and trailhead, trails and pathways, natural interpretive and educational opportunities, benches, and bridge access across Mark's Slough.

Mural Park

Site S-3 0.08 Acres

Mural Park is a 0.08 acre park located in downtown Lebanon, adjacent to Main Street. It is approximately 92' deep by 38' wide. Facilities at the site include a landscaped plaza and seating area. The site is bordered to the north and south by existing building walls and to the east by a remnant wall, which is a potential safety concern. The plazas seating area is in need of hard surface pathways.

Recommendation 1-25. Plan for improvements including removing the east wall and constructing hard surface pathways in the plaza and seating area.

Ralston Square Park

Site S-4 2.49-acres

Ralston Square Park is located off Park Street, between Maple Street and Oak Street. Facilities at this site include a gazebo, a picnic area, open play area and some landscaped areas. The City recently acquired property housing a former service station in the southwest corner of the block. The park now includes this property and spans the entire block. A conceptual development plan for improvements to Ralston Square Park is included as Figure 7-3.

Recommendation 1-26.	Convert the former service station to a community gathering picnic shelter.
Recommendation 1-27.	Plan for additional improvements including a bridge crossing the Albany-Santiam Canal, viewing and seating areas along the canal, trails along the canal, lighting, a small gazebo, and landscaping and trees.
Recommendation 1-28	Explore opportunities to expand Ralston Square Park through acquisition of neighboring lands if they become available.

Proposed North Entrance Gateway * Site S-5 0.20 Acres

This proposed site is located in the northern entrance of the city, off Highway 20. The intent is to develop a gateway feature that would identify the entrance of the City and improve the appearance of the Lebanon area. This proposed site would function as a gateway into the City from the north. This site could also serve as a visitor information area for the motorists entering the City from the north. This area could also be linked with the proposed Lebanon Loop Trail.

Recommendation 1-29. Acquire and develop a North Entrance Gateway site off Highway 20 near the north entry to the City.

Proposed N. Santiam Day Use Area * Site S-6 5.00 Acres

This proposed park site is located off Brewster Road, adjacent to the abandoned landfill. The landfill is currently owned by the City of Lebanon and consists of 55.14 acres. In addition to the landfill site, the County owns some land to the north which could potentially provide some recreational opportunity or open space.

Currently, river access to the Santiam River is very limited. To increase the recreational opportunities on the South Santiam River, it is recommended that a day use park be developed downstream from Gill's Landing. This park would provide an additional access point for drift boats and rafts. To develop this site, it is recommended that the City work cooperatively with Linn County and other agencies to develop a boating facility in this area.

Recommendation 1-30. Coordinate with Linn County to acquire and develop a day-use park facility along the Santiam River downstream from Gill's Landing that includes a non-

motorized boat launch, restrooms, trails, and a parking area.

Proposed West Entrance Gateway * Site S-7 0.20 Acres

This proposed site is located at the west entrance to the city on Highway 34. Like the proposed north entrance gateway, the intent is to develop a gateway feature and wayside specifically oriented towards the motorist entering the City from the east. This site could also be linked with the proposed Lebanon Loop Trail.

Recommendation 1-31. Acquire and develop a West Entrance Gateway on Highway 34 near the west entrance to the City.

Proposed Ridgeway Butte Viewpoint Site S-8 2.00 Acres

This proposed site is located at the top of Ridgeway Butte, near the eastern edge of the planning area. This site is currently within the city limits. Because this site is a unique resource to the community and offers a panoramic view of the entire Lebanon area, it is recommended that a portion of this area be preserved and developed into a scenic overlook. When developed, the proposed Ridgeway Butte Trail in the Lebanon Trails Plan would provide a connection to the proposed viewpoint.

Recommendation 1-32.	Acquire and develop a scenic overlook at Ridgeway Butte to connect with the proposed trail system.
Recommendation 1-33	Connect to Linn County trail system when it becomes available.

Proposed S. Santiam Day Use Area * Site S-9 2.00-acres

This proposed park site is located off River Drive, just west of the Lebanon Dam. This site is outside the City's urban growth area. Currently, river access to the South Santiam River is very limited. To increase the recreational opportunities on the Santiam River, the City should strengthen the need to coordinate with the City of Albany, Linn County, and the State Marine Board to establish a boat access point upstream from Gill's Landing, near the Lebanon Dam. This area would provide an additional access point for drift boats and rafts.

Recommendation 1-34. Coordinate with Linn County, the City of Albany, and the State Marine Board to acquire and develop a boat access point upstream from Gill's Landing near the Lebanon Dam.

Proposed Mountain River Village Access Point * Site S-10 6.80-acres

The proposed Mountain River Village Access Point is unnamed and currently under construction. It is part of the South Santiam Greenway. Amenities include open space, trails, and parking.

Recommendation 1-35. When constructed, include the proposed Mountain River Village Access Point in parks system planning.

Natural Open Space

The value of natural open space is to preserve land in its natural state, protect wildlife habitat and provide separation between urban uses. In Lebanon, the most significant open space areas are the riparian corridors along the creeks and the South Santiam River.

Proposed Santiam River Corridor Site OS-1 150-acres

The Santiam River Corridor is an important natural feature and asset to the City of Lebanon. The corridor provides critical habitat for wildlife and passive recreation opportunities for residents. The corridor also functions as the backbone for key linkages between proposed and existing park facilities including Cheadle Lake, Ridgeway Butte, River Park, and the Walden Project. Acquisition and protection of the Santiam River Corridor is a critical element of the parks facility plan.

Recommendation 1-36. Acquire and designate for protection open space sites along the Santiam River Corridor. Develop passive recreation opportunities where appropriate.

Proposed Oak Creek Corridor Site OS-2 40-acres

The Oak Creek Corridor is located in the southeast portion of the City. The riparian corridor along Oak Creek provides valuable habitat for wildlife and passive recreation opportunities for residents in connection with the development of the Lebanon Trails Plan.

Recommendation 1-37. Acquire and designate for protection open space sites along the Oak Creek Corridor. Develop passive recreation opportunities where appropriate.

Proposed Burkhart Creek Corridor Site OS-3 XX-acres

The Burkhart Creed corridor is located in the western portion of the City. Similar to Oak Creek, the riparian corridor along Burkhart Creek provides valuable habitat for wildlife and passive recreation opportunities for residents in connection with the development of the Lebanon Trails Plan.

Recommendation 1-38. Acquire and designate for protection open space sites along the Burkhart Creek Corridor. Develop passive recreation opportunities where appropriate.

Proposed Albany-Santiam Canal Corridor OS-4 XX-acres

The Albany-Santiam Canal bisects the City and provides a physical connection to several park facilities including Cheadle Lake, Jaycee Park, Ralston Square Park, Booth Park, and Had Irvine Park. Currently, the canal is owned by the City of Albany and its use is restricted. In the future, the City should explore the feasibility of partnering with the City of Albany to establishing passive recreation uses, such as trails and pathways and canoeing, along its length. These proposed trails and pathways could also be used for maintenance access for service vehicles.

Recommendation 1-39. Explore the feasibility of partnering with the City of Albany to provide passive recreation opportunities along the Albany-Santiam Canal.

		Existing	Proposed	Total
No.	Site	Acreage	Acreage	Acreage
Mini P	arks			
M-1	Jaycee Park	0.69		0.69
M-2	Carroll Park	0.40		0.40
	Subtotal	1.09		1.09
Neigh	borhood Parks			
N-1	Booth Park	2.36		2.36
N-2	Christopher Columbus Park	3.26		3.26
N-3	Proposed Airport Road Park		5.00	5.00
N-4	Proposed Porter Street Park	1.42		1.42
N-5	Proposed Oak Creek Park		5.00	5.00
N-6	Proposed Cascade Drive Park		5.00	5.00
	Subtotal	7.04	15.00	22.04
Comm	unity Parks			
C-1	Century Park	6.25		6.25
C-2	Bob Smith Memorial Park	7.70		7.70
	Subtotal	13.95		13.95
Regio	nal Parks			
R-1	River Park	24.87	2.58	27.45
R-2	Proposed Regional Park		93.00	93.00
	Subtotal	24.87	95.58	120.45
Specia	al Use Areas			
S-1	Gill's Landing	6.23		6.23
S-2	Had Irvine Park	1.38		1.38
S-3	Mural Park	0.08		0.08
S-4	Ralston Square Park	1.49		1.49
S-5	Proposed North Entrance Gateway		0.20	0.20
S-6	Proposed North Santiam Day-use Area		5.00	5.00
S-7	Proposed West Entrance Gateway		0.20	0.20
S-8	Proposed Ridgeway Butte Viewpoint		2.00	2.00
S-9	Proposed South Santiam Day-use Area		2.00	2.00
	Subtotal	9.18	9.40	18.58
Natura	I Open Space			
OS-1	Proposed Santiam River Corridor		150.00	150.00
OS-2	Proposed Oak Creek Corridor		40.00	40.00
OS-3	Proposed Burkhart Creek Corridor		40.00	40.00
OS-4	Proposed Albany-Santiam Canal Corridor		40.00	40.00
	Subtotal		230.00	270.00
	TOTAL	56.13	349.98	446.11

Table 6-1. Summary of Land Requirements

Notes: Existing acreage references City-owned property. Proposed acreage references property for land acquisition.

Proposed acreage does not include potential expansions of Ralston Square and Porter Street Parks.

Source: City of Lebanon, Community Planning Workshop (CPW), 2006

Trails and Pathways

The intent of the trails plan is to provide a system of off-street recreation trails to serve the City. In addition to the off-street trail system, the City currently also has an existing bikeway master plan. This plan identifies a number of routes for on-street bicycle lanes. Some of the routes are identical to those identified in the proposed off-street trails plan.

Although the Comprehensive Parks Master Plan did not identify specific routes for on-street bike lanes, it is important to coordinate the two plans to ensure that both the recreational and transportation needs are met. Outlined below are the recommendations for the recreational trail system in Lebanon. Refer to Map 7-1 for the location of trails in the trails plan.

Recommendation 1-40.	Continue to plan, implement, and construct the trails and pathways in the Trails Plan as needed funding and land are secured.
Recommendation 1-41.	Coordinate the Trails Plan with the Comprehensive Plan off-street trail system.

2. Specialized Recreation Areas and Facilities

Sports Complex

As the City continues to grow the need for sports fields will increase. This need can be met by scattering the fields throughout the City or by developing a sports field complex. Combining fields into one complex has several advantages including lower maintenance costs and easier management of league and tournament play.

Recommendation 2-1.	Explore the feasibility of acquiring and developing a sports field complex that contains a minimum of two softball fields and two senior baseball fields at the regional park site (see Site R-2)
Recommendation 2-2.	Prepare a detailed feasibility study and conceptual development plan prior to acquisition and development to assess the financial implications of the development.

Festival Grounds

The intent of the festival grounds is to develop an area that could capitalize on the City's location and the tourism industry. This area could be used to host the annual Strawberry Festival as well as several other special events. The festival grounds may be integrated with the Cheadle Lake Regional Park in the future.

Recommendation 2-3. Consider developing a large multi-use recreational area for holding special events and festivals.

Recommendation 2-4.	Prepare a detailed feasibility study prior to the
	development of the festival ground to assess the
	financial impacts of the development.

Lebanon Pioneer Cemetery

This site has been designated by the state as a pioneer cemetery. The cemetery provides an informal open area for the citizens of Lebanon and as well as a place of historic significance. The City made improvements to the cemetery in 2003 that included HRC approved trails, lights, sidewalks, along the north street with a short retaining wall, and installation of a historic cemetery monument. Because of the historical significance of the site, the City should continue to renovate and repair the facility as funds become available.

Recommendation 2-5.	Continue to renovate and repair the Pioneer Cemetery
	as funds become available.

Riverfront Access

The South Santiam riverfront and adjoining riparian area are unique natural resources that offer numerous recreational opportunities. Currently, these resources are under-utilized and provide limited riverfront access.

Recommendation 2-6.	Expand riverfront access opportunities along the South Santiam River. See recommendation 1-31.
Recommendation 2-7.	Develop a riverfront management plan to address issues such as: types of recreation uses; management of the riparian areas; safety and use; signage, educational and interpretive issues; development and vegetation setbacks.

3. Administration and Management

Marketing and Advertising

To promote more interest and awareness in parks, the City should aggressively promote and market its park and open space system. The City has developed and distributes a park brochure. The City also conducts marketing through advertising at the Gill's Landing RV Park, phone book web pages, and the City website.

Recommendation 3-1.	Continue to promote and market the park and open space system.
Recommendation 3-2	Market special recreational areas, particularly those

areas that could potentially produce revenues.

Offer Recreation Services

The City can consider providing limited recreation programs in sports and other services. In order to offer recreation services the City would need to hire or designate staff to administer programs and charge user fees to pay for administrative costs, maintenance, and utility charges. Additional staff would establish adult sports leagues, search for volunteers to offer recreation classes and promote and manage community events.

Recommendation 3-3. Explore opportunities for providing limited recreation programs in sports and other services.

4. Park Maintenance Operations

Parks Maintenance Management Plan

A Parks Maintenance Management Plan establishes maintenance and time standards, identifies priorities, and prepares year work schedules. By approaching park and facility maintenance on a systematic basis, planning can be reduced and maintenance tasks spread out more evenly over the year. The maintenance department is constrained by a need for additional personnel to complete yearly maintenance responsibilities. The development an implementation of a management plan needs to be complemented by increases in staffing levels for maintenance.

Recommendation 4-1	Increase Parks Maintenance personnel.
Recommendation 4-2.	Develop and implement a Parks Maintenance Management Plan.

Park Maintenance Funding

Due to a need for additional personal and a lack of funding resources the City's parks are currently maintained at a minimum level. As the City continues to grow, it is expected that the City's resources and park maintenance personnel will also increase. To help manage the system more effectively the City should explore alternative funding strategies such as a park utility fee.

Recommendation 4-3. Explore alternative funding strategies such as a park utility fee for park maintenance.

5. Miscellaneous Operations

As-Built Drawings

Currently, there are limited records of what exists in the existing parks. To help maintain records of its facilities the City should have drawings prepared of all park sites.

Recommendation 5-1.	Hire additional parks personnel or a consultant to prepare and record as-built drawings for all existing park sites.
Recommendation 5-2.	Ensure that as-built drawings are prepared by contractors for all future developed park sites.

Consistency of Design and Materials

Currently, there is little consistency of design or site furnishings between the various parks. The City should establish design standards and a comprehensive list of site furnishings, materials and equipment in order to bring consistency to the park system.

Recommendation 5-3.	Establish design standards and a comprehensive list of site furnishings, materials and equipment.
Recommendation 5-4.	Implement design standards in all park improvement projects and the development of future park facilities.

City Beautification

A Street Tree Plan for the City was completed in 2003 and is currently in use. No park specific trees are specified in the plan and all trees that are not prohibited in the plan can be used in parks.

Recommendation 5-5.	Ensure that all proposed tree species, placement of trees, and standards for tree planting and maintenance are consistent with the Lebanon Street Tree Plan.
Recommendation 5-6.	Protect important and historic trees designated for protection by the Park Committee Tree Board.

Summary of Recommendations

Table 6-2 presents a summary of the recommendation discussed in the previous sections. The recommendations are coded (ex. 1-5) and sorted by category and facility/purpose. The first number in the code references the categories as follows: (1) Park Facility Plan; (2) Specialized Recreation Areas and Facilities; (3) Administration and Management; (4) Park Maintenance Operations; and (5) Miscellaneous Operations. The second number in the code refers to the number of recommendations in that specific category.

Table 6-2. Summary of Recommendation	าร
--------------------------------------	----

Park Facility Plan Recommenda		Description lefter
Facility/Purpose	Code	Recommendation
Mini Parks		
General	1-1	Evaluate future Mini Park acquisition and development on a case-by-case basis with a high level of scrutiny.
Jaycee Park	1-2	Provide support and continue to encourage the volunteer efforts to maintain and improve Jaycee Park.
Carroll Park	1-3	Consider selling the property to fund the acquisition of a larger parcel suitable for a neighborhood park, or expand the park size to accommodate a neighborhood park.
Neighborhood Parks		
Booth Park	1-4	Improve and maintain the youth baseball/softball field as an active recreation use until a suitable replacement facility is provided elsewhere.
	1-5	Replace or relocate the existing backstop at the youth baseball/softball field.
	1-6	Plan for additional improvements including an internal pathway system, upgrading the children's playground, landscaping, and on-street parking.
Christopher Columbus Park	1-7	Plan for future improvements including a multi-use playfield, expanded irrigation and drainage system, mini-skatepark (2,000 square feet), play area, and sports courts.
Proposed Airport Road Park	1-8	Acquire and develop a neighborhood park site in the vicinity of Airport Road/Strawberry Lane.
Proposed Porter Street Park	1-9	Develop Porter Street Park as a neighborhood park with facilities including a multi-use play area, a picnic area, paved internal pathway system, automatic irrigation system, landscaping and trees.
Proposed Porter Street Park	1-10	Pursue opportunities to expand park through acquisition of adjacent lands if they become available
Proposed Oak Creek Park	1-11	Acquire and develop a neighborhood park site along Oak Creek to serve residents in the southern portion of the City.
Proposed Cascade Drive Park	1-12	Acquire and develop a neighborhood park site near Cascade Drive in southeast Lebanon to serve existing and future residents.
Community Parks		č
Century Park	1-13	Construct a small parking area in the right-of-way that abuts the north edge of the park.
Bob Smith Memorial Park	1-14	Construct a new or expanded parking area to provide for an additional 15 spaces.
	1-15	Construct a picnic area in the space between ballfields or behind the outfield fence on the south and provide a trail connection to the south.
	1-16	Plan for additional improvements including a multi-use open play area and multi- use paved court.
Regional Parks		
River Park	1-17	Open up more of the waterfront for viewing and access and develop fishing access points.
	1-18	Plan for improvements including a small group picnic area, medium-sized picnic shelters, new children's playground, parking and access, paved pathway system, large community shelter, riverfront trail system, and sports courts.
	1-19	In addition to the proposed improvements there is a significant opportunity to expand the size of the park by acquiring the 2.58-acre property directly to the north which is currently owned by the City of Albany.
Proposed Regional Park (Cheadle Lake Site)	1-20	Evaluate the feasibility and developing the Cheadle Lake Site as a multi-use regional park.
、,	1-21	Prepare an updated conceptual development plan for future development of the Cheadle Lake Site.

Park Facility Plan Recommenda		
Facility/Purpose	Code	Recommendation
Special Use Areas		
Gill's Landing	1-22	Create a beach swimming area and develop fishing access points between Gill's Landing and River Park.
	1-23	Develop trailheads connecting to the Project Walden, West River Parkway, and
		East River Parkway trails.
Had Irvine Park	1-24	Plan for improvements including a small parking area and trailhead, trails and pathways, natural interpretive and educational opportunities, and bridge access across Mark's Slough.
Mural Park	1-25	Plan for improvements including removing the east wall and constructing hard surface pathways in the plaza and seating area.
Ralston Square Park	1-26	Convert the former service station to a community picnic shelter.
	1-27	Plan for additional improvements including a bridge crossing the Albany- Santiam Canal, viewing and seating areas along the canal, trails along the
	1-28	Pursue opportunities to expand park through acquisition of adjacent lands if they become available
Proposed North Entrance Gateway	1-29	Acquire and develop a North Entrance Gateway site off Highway 20 near the north entry to the City.
Proposed North Santiam Day-	1-30	Encourage and coordinate with Linn County to acquire and develop a day-use
use Area	1 00	park facility along the Santiam River downstream from Gill's Landing that includes a non-motorized boat launch, restrooms, trails, and a parking area.
Proposed West Entrance Gateway	1-31	Acquire and develop a West Entrance Gateway on Highway 34 near the west entrance to the City.
Proposed Ridgeway Butte Viewpoint	1-32	Acquire and develop a scenic overlook at Ridgeway Butte to connect with the proposed trail system.
	1-33	Connect to Linn County trail system when it becomes available.
Proposed South Santiam Day- use Area	1-34	Strenghten the need to coordinate with Linn County, the City of Albany, and the State Marine Board to acquire and develop a boat access point upstream from Gill's Landing near the Lebanon Dam.
Proposed Mountain River Village Access Point	1-35	When constructed, include the proposed Mountain River Village Access Point in parks system planning.
Natural Open Space		
Proposed Santiam River Corridor	1-36	Acquire and designate for protection open space sites along the Santiam River Corridor. Develop passive recreation opportunities where appropriate.
Proposed Oak Creek Corridor	1-37	Acquire and designate for protection open space sites along the Oak Creek Corridor. Develop passive recreation opportunities where appropriate.
Proposed Burhart Creek Corridor	1-38	Acquire and designate for protection open space sites along the Burkhart Creek Corridor. Develop passive recreation opportunities where appropriate.
Comuoi	4.00	Explore the feasibility of partnering with the City of Albany to provide passive
Proposed Albany-Santiam Canal Corridor	1-39	recreation opportunities along the Albany-Santiam Canal.
Proposed Albany-Santiam Canal Corridor	1-39	
Proposed Albany-Santiam	1-39 1-40	

Specialized Recreation Areas ar Facility/Purpose	Code	Recommendation
Sports Complex	2-1	Explore the feasibility acquiring and developing a sports field complex that
Sports Complex	2-1	contains a minimum of two softball fields and two senior baseball fields at the
	0.0	regional park site (see Site R-2)
	2-2	Prepare a detailed feasibility study and conceptual development plan prior to
		acquisition and development to assess the financial implications of the
		development.
Festival Grounds	2-3	Consider developing a large multi-use recreational area for holding special
		events and festivals.
	2-4	Prepare a detailed feasibility study prior to the development of the festival
		ground to assess the financial impacts of the development.
Lebanon Pioneer Cemetery	2-5	Continue to renovate and repair the Pioneer Cemetery as funds become
		available.
Rivefront Access	2-6	Expand riverfront access opportunities along the South Santiam River.
	2-7	Develop a riverfront management plan to address issues such as: types of
		recreation uses; management of the riparian areas; safety and use; signage,
		educational and interpretive issues; development and vegetation setbacks.
Administration and Managaman	4 Decen	amon detion o
Administration and Managemer		
Facility/Purpose	Code	Recommendation
Marketing and Advertising	3-1	Continue to promote and market the park and open space system.
	3-2	Market special recreational areas, particularly those areas that could potentially
		produce revenues.
Offer Recreation Services	3-3	Explore opportunities for providing limited recreation programs in sports and
		other services.
Parks Maintenance Operations		
Facility/Purpose	Code	Recommendation
Parks Maintenance Management	4-1	Increase Parks Maintenance personnel.
Plan	4-2	Develop and implement a Parks Maintenance Management Plan.
Park Maintenance Funding	4-3	Explore alternative funding strategies such as a park utility fee for park
		maintenance.
Miscellaneous Operations Reco	mmenda	ations
Facility/Purpose	Code	Recommendation
	5-1	Hire additional parks personnel or a consultant to prepare and record as-built
	5-1	Hire additional parks personnel or a consultant to prepare and record as-built drawings for all existing park sites.
	5-1 5-2	drawings for all existing park sites.
	-	drawings for all existing park sites. Ensure that as-built drawings are prepared by contractors for all future
As-Built Drawings	5-2	drawings for all existing park sites. Ensure that as-built drawings are prepared by contractors for all future developed park sites.
As-Built Drawings Consistency of Design and	-	drawings for all existing park sites. Ensure that as-built drawings are prepared by contractors for all future developed park sites. Establish design standards and a comprehensive list of site furnishings,
As-Built Drawings Consistency of Design and	5-2 5-3	drawings for all existing park sites. Ensure that as-built drawings are prepared by contractors for all future developed park sites. Establish design standards and a comprehensive list of site furnishings, materials and equipment.
As-Built Drawings Consistency of Design and	5-2	drawings for all existing park sites. Ensure that as-built drawings are prepared by contractors for all future developed park sites. Establish design standards and a comprehensive list of site furnishings, materials and equipment. Implement design standards in all park improvement projects and the
As-Built Drawings Consistency of Design and Materials	5-2 5-3 5-4	drawings for all existing park sites. Ensure that as-built drawings are prepared by contractors for all future developed park sites. Establish design standards and a comprehensive list of site furnishings, materials and equipment. Implement design standards in all park improvement projects and the development of future park facilities.
As-Built Drawings Consistency of Design and Materials	5-2 5-3	drawings for all existing park sites. Ensure that as-built drawings are prepared by contractors for all future developed park sites. Establish design standards and a comprehensive list of site furnishings, materials and equipment. Implement design standards in all park improvement projects and the development of future park facilities. Ensure that all proposed tree species, placement of trees, and standards for tree
As-Built Drawings Consistency of Design and Materials City Beautification	5-2 5-3 5-4	drawings for all existing park sites. Ensure that as-built drawings are prepared by contractors for all future developed park sites. Establish design standards and a comprehensive list of site furnishings, materials and equipment. Implement design standards in all park improvement projects and the development of future park facilities.
As-Built Drawings Consistency of Design and Materials	5-2 5-3 5-4 5-5	drawings for all existing park sites. Ensure that as-built drawings are prepared by contractors for all future developed park sites. Establish design standards and a comprehensive list of site furnishings, materials and equipment. Implement design standards in all park improvement projects and the development of future park facilities. Ensure that all proposed tree species, placement of trees, and standards for tree planting and maintenance are consistent with the Lebanon Street Tree Plan.
As-Built Drawings Consistency of Design and Materials	5-2 5-3 5-4	drawings for all existing park sites. Ensure that as-built drawings are prepared by contractors for all future developed park sites. Establish design standards and a comprehensive list of site furnishings, materials and equipment. Implement design standards in all park improvement projects and the development of future park facilities. Ensure that all proposed tree species, placement of trees, and standards for tree

Table 6-2. Summary of Recommendations (Cont.)

Source: City of Lebanon, Community Planning Workshop (CPW), 2006

Chapter 7 Park System Improvements

This chapter provides a framework for improvements to and maintenance of existing parks and the development of new parks through 2026. It includes a discussion of system improvements, conceptual plans for new and existing park development, trail and pathway development, and park specific capital improvement projects. The improvements proposed in this chapter were developed through community participation, assistance of the Lebanon Parks Committee/Tree Board, and input from City staff.

System Improvements

The system improvements component of the Park Plan provides recommendations for future development of the Lebanon park system, based on needs identified in Chapter 4. Input from City residents, the Parks Committee/Tree Board, and City staff suggested necessary park improvements including development of new parks, redevelopment of existing parks, and trail and pathway development.

Park Development

As discussed in Chapter 3, the City owns several park facilities that are in need of major upgrades to meet the needs and expectation of residents. In addition, the City owns several undeveloped park sites that if developed would provide much needed facilities to augment the park system. This section discusses the conceptual redevelopment of Academy Square Park, Christopher Columbus Park, Ralston Square Park, and River Park and the development of Had Irvine Park, Porter Street Park, and Cheadle Lake Park. The conceptual development plans for theses facilities are included as Figures 7-1 through 7-7.

Academy Square Park

Academy Square Park is a 7.48-acre special use area. The west side of the park is bordered by the Lebanon Senior Center and a proposed site for a new City of Lebanon civic building, which The *Lebanon Facilities Master Plan* shows as being a City Hall and Library building. The park contains some improvements including paved paths, benches, a monument, trees, and lawn areas. The southern portion of the park contains a grove of historic Oregon White Oaks.

The conceptual development plan for Academy Square Park, as shown in Figure 7-1, proposes a modified circulation system and several new amenities. The proposed design is based on the concept of creating a campus setting in the heart of downtown Lebanon that

connects and related to various public facilities (Library, Senior Center, and proposed new civic buildings), Main Street, and public open space. The design features an open plaza adjacent to the proposed site of a new City civic building, an interactive water feature, and a labyrinth. The design essentially divides the site into two quads with the water feature and labyrinth forming the center. A central walk runs down the center of the site accessing the open plaza and an existing monument, which is to be enhanced and featured prominently. Secondary walks crisscross the quads providing connection to the buildings and walkways surrounding the site. Other components of the design include seating, plant and flower beds, and campus-like lawn areas. Parking is provided onstreet and in the lots surrounding the site. The oak grove along the southern edge of the site is retained and protected from encroachment. The project will create an attractive civic space that provides for passive recreation uses and includes complementary features that will draw visitors and residents to the site.

Christopher Columbus Park

Christopher Columbus Park is a 3.26-acre neighborhood park. Currently the park contains a basketball court, playground, softball/baseball field, shelter, benches, lawn areas, picnic tables, entrance sign, and trash receptacles. The park was constructed with approximately 6 foot high perimeter mounds along the north and east sides. The mounds are a security concern because they impede visibility from the street though the park.

Christopher Columbus Park is currently the only neighborhood park in the southern portion of Lebanon. Therefore, it has the potential to be highly used and should provide a variety of active recreation uses. The design, as shown in Figure 7-2, is based on creating an active neighborhood park that serves residents of all ages. The concept includes an improved softball/baseball field with seating, a new 2000-sf skatepark, an updated play area, a new sand volleyball court, a new community shelter, improved restrooms, and a relocated improved basketball court. The elements are connected by a path and walkway system that also functions as a jogging trail around the site. The perimeter mounds are lowered to a height of approximately 18-inches with the intent to retain as many existing trees as possible along the mounds. New trees are proposed in the center of the site as a visual and shade buffer between the softball/baseball field and the play area. Surrounding the active area are lawn and accent plant beds. The project will create a highly-usable active space that will provide for a variety of recreation activities and facilities that are in large demand in this area of the City.

Ralston Square Park

Ralston Square Park is a 2.49-acre special use area. The Santiam-Albany canal bisects the site. The City recently acquired property housing a former service station in the southwest corner of the block. The park is primarily a passive use area with seating and picnic areas. Facilities include a gazebo, open play area, a rose garden, restrooms, trails and walkways.

The conceptual development plan for Ralston Square Park, as shown in Figure 7-3, focuses on retaining the existing amenities and uses while enhancing various features of the park, including the canal banks and public access, and incorporating the former service station as a community element. Two new pathways are proposed adjacent to the canal providing access though the site. Between the pathways and the canal the banks will be reinforced to prevent further erosion and several seating and viewing areas are proposed to provide visitors with opportunities to be near water. A bridge crossing the canal will provide east-west access though the site. A new small gazebo and accent plantings are proposed in the southeast corner.

The former service station will be partially deconstructed and the remaining structure will be adapted for use as a community picnic shelter. The asphalt parking area around the shelter will be retained on the north, west, and south sides and converted to public parking. In the future, the east side of the shelter bordering the canal will be converted to lawn and terraces providing outdoor seating and leisure activities. The park will be lighted to address safety and access concerns. The overall concept for Ralston Square retains the sites ability to function as a community gathering space but enhances or provides new features that are intended to complement this use, such as the shelter, access, and the gazebo.

River Park

River Park is a 24.87-acre regional park. Currently, the park is essentially divided into three components. The first component consists of a former campground area. The second component consists of a more active use area containing 14 horseshoe courts, a playground area known as "Fort Stanley", a short bicycle path and a multi-use playfield. The third component is composed of a passive use area located along the river. Facilities consist of a picnic area, a picnic shelter/restroom building and some informal riverfront access. Other amenities include an entrance sign, irrigation system, horseshoe pits, benches, lawn areas, picnic tables, and trash receptacles. Four gravel parking areas and one paved parking area serve the park.

The conceptual development plan for River Park, as shown in Figure 7-4, retains all of the existing components and provides for new elements which are intended to reestablish the park as a large community open space providing active and passive recreation options, special event facilities, and educational opportunities. The design improves the existing ballfield and provides a shelter and open area adjacent to it for picnicking and barbeques. The former playground is relocated to the north where a new playground is proposed and utilized as an open space for overflow parking. The

existing shelter is retained and a sand volleyball court is located between it and the new playground. Three of the horseshoe pits are retained and two new basketball courts are located adjacent two them. The former tent-camping area is converted to a day-use picnic and gathering area. A community gathering shelter is proposed north of the playground and two medium-sized shelters are proposed along trails in other locations. Along the river a new pathway with river access points and overlooks provides a connection between the park and the river. The former dead-end roads are connected forming a looped access route through the parks that enhances circulation. A network of trails and sidewalks provides pedestrian and bicycle connection though the park, as well as interpretive and educational opportunities where the trail moves through natural areas. The overall design for River Park focuses on improving the park as a Regional Park with the ability to accommodate large events while providing for day-to-day active as passive recreation activities.

In addition to the proposed improvements, there is a significant opportunity to expand the size of the park by acquiring the property directly to the north, which is currently owned by the City of Albany. The Master Plan recommends purchase of the City of Albany Property 2.58 acres north of River Park. The property is predominantly a forested natural area that could provide passive and limited active recreation opportunities and additional waterfront access. The City of Albany owned property is a proposed site for River Bank filtration wells for the drinking water system. This use can be used in conjunction with park use. The acquisition would complement the proposed facilities at River Park.

Had Irvine Park

Had-Irvine Park is a 1.38-acre park. The park is mostly undeveloped although it includes a gravel access drive and parking area, two picnic tables, and a grass area. Pioneer School students, under the direction of a biology teacher, have installed some riparian plantings along the Mark's Slough and have conducted invasive species removal. Prior to this planning process, the Santiam Watershed Council and Pioneer School students developed a preliminary conceptual plan for the site.

The conceptual development plan for Had Irvine Park, as shown in Figure 7-5 is based on the concept plan that was developed by the Pioneer School Students. Had Irvine Park is a key-access point for the proposed Lebanon Trail System once fully constructed. It is also bordered by riparian areas on two sides. The focus of the concept plan is to provide trailheads for accessing the trail system and to promote the ideas of natural system restoration as community education and partnership opportunities. A small parking area will be provided off of Wheeler Street. The parking area will access trail routes that extend off-site and nature trails that bisect the site. Small picnic and gathering area will be provided adjacent to the parking area. Two nature trails will parallel both the Albany-Santiam Canal and Mark's Slough. The trails will provide interpretive and educational opportunities to residents and students. Surrounding the trails will be both riparian and woodland restoration areas. Two nature shelters will provide interpretive materials that discuss the restoration activities that are ongoing and benefits to plants and wildlife. The overall concept for Had Irvine Park focuses on creating a park that functions as a natural area that provides educational opportunities about habitat restoration, opportunities for limited passive recreation, and a trailhead for the future trail system.

Porter Street Park

Porter Street Park is a 1.42-acre undeveloped park. The park site was recently acquired by the City and contains a remnant orchard, several mature trees, and grass areas.

The conceptual redevelopment plan for Porter Street Park, as shown in Figure 7-6, focuses on creating a small neighborhood park that provides for both passive and active recreation activities. The park design includes a community shelter, playground, picnic areas, pathways, and lawn areas.

Cheadle Lake Recreation Area

The City of Lebanon has prepared a conceptual development plan for a festival and events center at Cheadle Lake (Figure 7-7) and the Lebanon Community Foundation has prepared a conceptual development plan for a park at Cheadle Lake (Figure 7-8). The proposed Cheadle Lake Recreation Area, located off Highway 20, is approximately 93 acres. Highway 20, which is a primary tourist route between the Willamette Valley and the Cascades, offers excellent visibility and access to the site. Cheadle Lake, which is located adjacent to the site, offers additional recreational opportunities such as boating and fishing.

The basic concept for the site consists of three components; each designed to complement the other two. The first component consists of an RV park/camping area, future Parks and Recreation offices, and other amenities – including, but not limited to a store, tackle shop, boat rental, and non-motorized boat storage building.

The second component is the development of festival grounds and event center complex. This component is currently being developed and used by the Lebanon Community Foundation as the home of the Strawberry Festival and Star Spangled Celebration. The full development plans for this component call for a festival events site, amphitheater, exhibition hall/event center, and group picnic/event site.

The third component consists of the development of a sport field complex including softball/baseball fields, soccer/football fields, a pavilion, and extensive parking. In addition to good viability and access to Highway 20, the site is located in an industrial area. Because of the adjacent uses, noise and lighting impacts will be minimal. With the development of a RV camping area and group picnic site, these facilities could complement each other during tournaments.

Because of the unique recreational opportunities provided at the Cheadle Lake site, any future conceptual plans for development should include revenue generation opportunities for the City as a key element. These opportunities could consist of an RV park, boat use and rentals, and boating events.

Figure 7-1. Academy Square Park Concept Plan


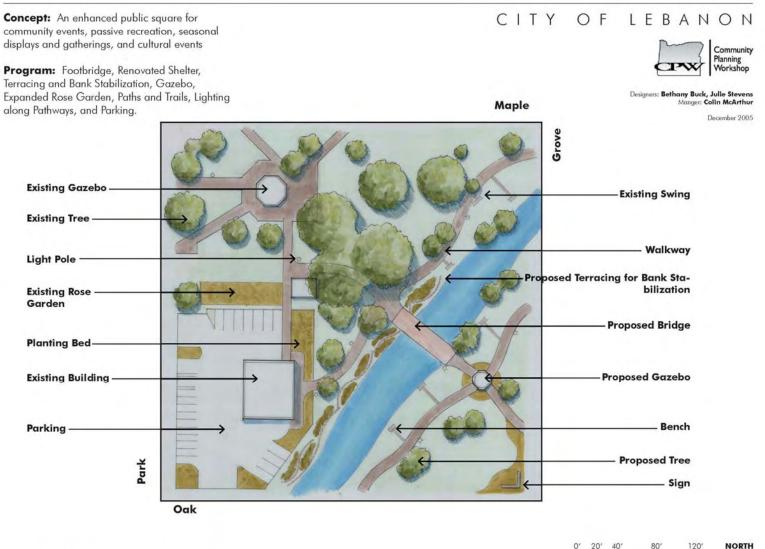


Figure 7-2. Christopher Columbus Park Concept Plan

Concept: An active, highly used, community park CITY OF LEBANON serving groups of all ages. Community Program: Downsized Grass Mounds, Mini Planning Workshop Skatepark, Sand Volleyball or Tennis Court, Basketball Court, Playground, Paths with Trail Designers: Bethany Buck, Julie Stevens Connections, Restrooms. Colin McArthur February 2006 **Planting Bed** Sign **Existing Berms to be Lowered and Existing Trees to Remain** Restroom **Beginners' Skate Park Proposed Play Area** Lawn **Existing Shelter** Youth Baseball/ **Softball Field** Entrance **Lighted Tennis or** Sand Volleyball Court Walkway **Lighted Basketball Court** Bleachers 10th 12th **Right of Way Lindsay Lane**



Figure 7-3. Ralston Square Park Concept Plan



Raiston Square Park



Figure 7-4. River Park Concept Plan

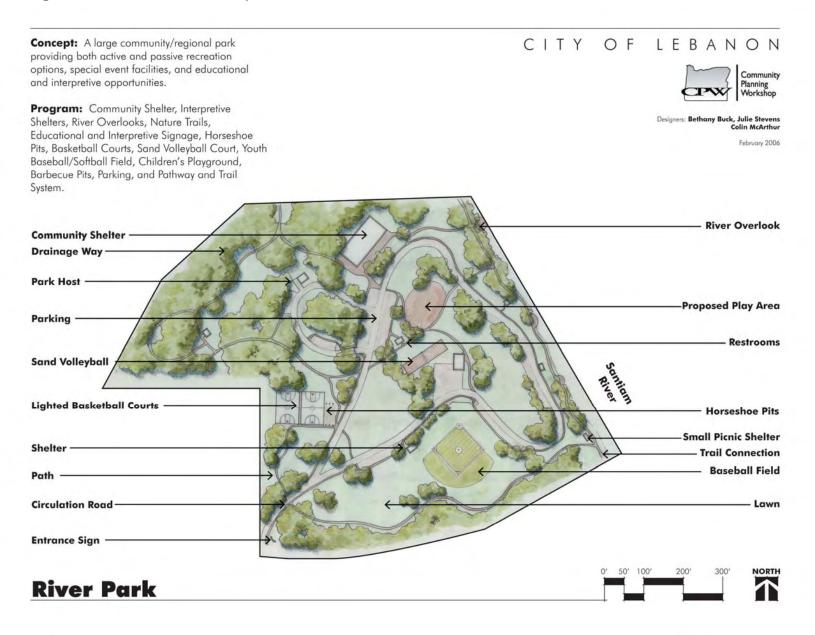


Figure 7-5. Had Irvine Park Concept Plan

Shelter

Parking -

Trail Connection -

Concept: A key trailhead for the trails system and connectivity. Also features important natural systems. The park focus is based on community education opportunities and partnerships related to restoration.

Program: Trailheads to River Park, Walden Project, and Pioneer School Park, Restoration of Natural Features, Viewing and Observation Shelters, Educational and Interpretive Signage, Picnic Facilities, and Parking.

CITY OF LEBANON Community Planning Workshop Designers: Bethany Buck, Julie Stevens Colin McArthur February 2006 Mark's slough Trail to Weir -**Native Vegetation** Santiam Canal **Education Station** Planting Area Picnic Area -

Had Irvine Park

20' 40'

801

0'

NORTH

Figure 7-6. Porter Street Park Concept Plan

Concept: A community gathering space providing passive recreation opportunities, picnic areas, and a children's playground.

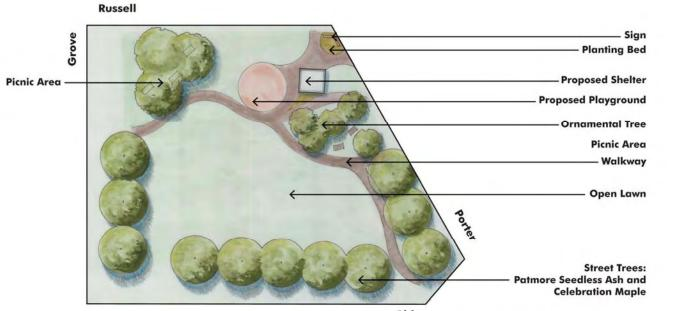
Program: Playground, Picnic Areas, Pathways, Open Lawn Areas, and a Shelter.

CITY OF LEBANON



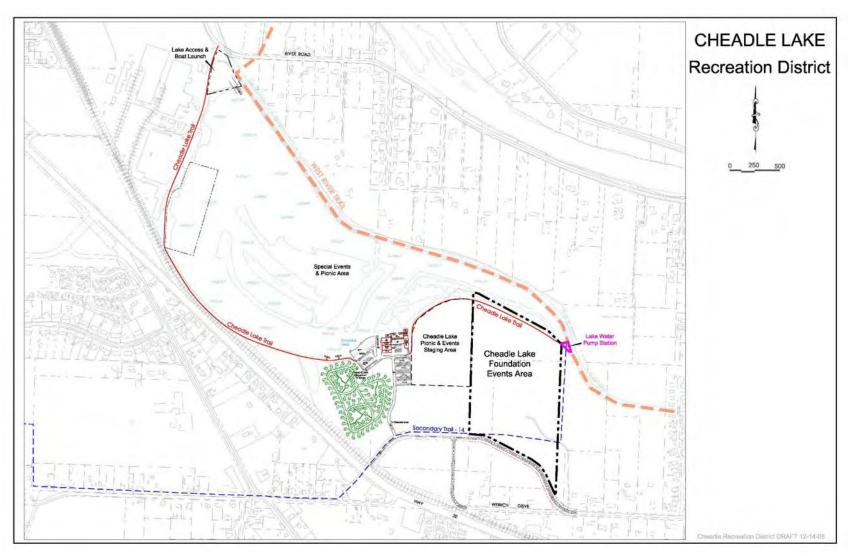
Designers: Bethany Buck, Julie Stevens Colin McArthur

February 2006



Alder

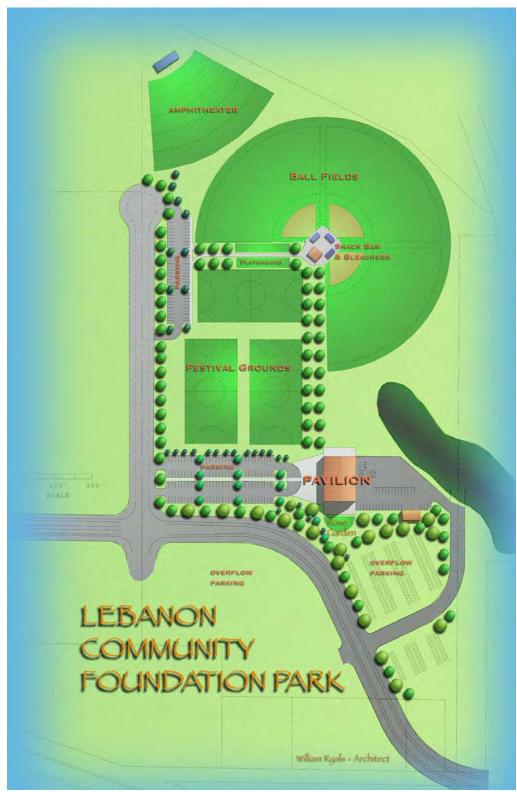






Source: City of Lebanon, 2005





Source: Lebanon Community Foundation (LCF), 2006

Trail and Pathway Development

Trails and pathways are an important component of the park system. Connecting different sites via greenways, trails, and pathways leads to more usable, accessible, and visible parkland. The park and open space system becomes better integrated, connecting neighborhoods, commercial areas, parks, schools, and other points of activity.

Trails and pathways include sidewalks, bike paths, and multi-use trails. These emphasize safe pedestrian travel to and from parks, residential areas, and activity centers around the community. Trails and connectors provide opportunities for connections between park facilities and neighborhoods and reduce reliance upon automobiles for travel. Citywide trails and park specific trails will also create recreational opportunities.

The intent of the Lebanon Trail Plan is to provide a system of offstreet recreation trails to serve the City. The trail system includes a total of approximately 45-miles of proposed trails. Currently, six trail segments have been constructed. The following section provides a discussion of the trails in the trails plan. A map of proposed trails is included as Map 7-1.

Several major trails serve as the backbone of the trail system and provide connection routes around and through the City and to natural features surrounding the City. These consist of Burkhart Creek Trail, East River Trail, West River Trail, North Boundary Trail, South Boundary Trail, Oak Street Pedway, Ridgeway Butte Trail, South Santiam Water Trail, and Project Walden Trail. Additional trails extend from major trails to access certain facilities or neighborhoods, or to provide connection between trails. The trails in the trails plan are discussed in the following section.

Burkhart Creek Trail

2.75-miles

The Burkhart Creek Trail begins off of Highway 34 near the crossing of the Burkhart Creek. From this point, the trail extends south through some residential areas until reaching Oak Street. From Oak Street, the trail continues along the drainage corridor, crosses Airport Road, and connects with Cascade Elementary School and Bob Smith Memorial Park.

East River Trail

2.94-miles

The East River Trail begins at the Project Walden area and extends south along the east bank of the Santiam River to the edge of the City limits near Berlin Road. The East River Trail connects to the Ridgeway Butte Trail.

West River Trail

3.23-miles

The West River Trail also begins at the Project Walden area and extends south along the west bank of the Santiam River to River Drive. From this point the trail travels along the northern bank of Cheadle Lake to an intersection with the South Boundary Trail.

North Boundary Trail

The North Boundary Trail begins at the intersection of the northern terminus of the West Boundary Trail and Reeves Parkway. It extends north to Gore Drive, then east along Gore Drive, and then southeast along the Albany-Santiam Canal.

South Boundary Trail

This proposed trail corridor generally follows the course of Oak Creek and the southern urban growth area boundary. The trail begins south of Airport Road at the southern terminus of the West Boundary Trail. From this point, the trail extends southeast along Oak Creek to Rock Hill Drive, then east to Sodaville Road, and then north along Sodaville Road to a connection with the West River Trail.

Oak Street Pedway

The Oak Street Pedway begins at the western edge of the urban growth boundary and extends east along Oak Street to Gill's Landing and the Santiam River.

Ridgeway Butte Trail

This proposed trail would begin at the base of Ridgeway Butte, just off Berlin Road. From this point, the trail would meander up the side of the Butte. Because of the topography, the trail alignment would traverse the hillside and offer numerous views of the surrounding landscape. Once reaching the top, the trail would connect with the proposed Ridgeway Butte Overlook.

South Santiam River Water Trail 10.76-miles

This proposed trail corridor would essentially follow along the waterway of the South Santiam River. The trail would begin at a point north of the old City landfill on some undeveloped County owned parkland. River access would be at the undeveloped Linn County property, at River Village, and at Gills Landing. The water trail could continue upstream to Sweet Home and downstream connecting Lebanon to Jefferson and eventually connect to the Willamette River trail system.

Project Walden Trail

2.45-miles

The Project Walden Trail includes 2.45 miles of trails that access various features and amenities at Walden Pond.

Additional Trails

The **Eagle Scout Trail** begins north of Gill's Landing and extends north along the westbank of the Santiam River. The trail is 0.30miles in length and surfaced with gravel and dirt. A paved trail connects Gill's Landing north to River Park.

The **Historic Santiam Wagon Trail** served as a livestock, freight, and stage route over Santiam Pass in the 1800s. New in 2005 was the addition of a section of the multi-jurisdictional Santiam Wagon

2.20-miles

4.49-miles

2.45-miles

1.18-miles

Trail to the Lebanon trail system. The trail head includes an informational kiosk that directs visitors from Lebanon to additional US Forest Service trail heads that lead into eastern Oregon. In 1998, the Governor established the Oregon Historic Trails Advisory Council (OHTAC) to oversee and provide advice on Oregon's 16 historic trails.

Trail 1 begins at the intersection of the North Boundary Trail and Reeves Parkway and extends east along the parkway for 0.60-miles.

Trail 2 begins at Pioneer School, extends north along 5th Street, then west along Reeves Parkway, and south along Highway 20 to Industrial Way.

Trail 3 begins at the North Boundary Trail along Mark's Slough and extends south for 0.51-miles where it connects with Had Irvine Park and Trail 4.

Trail 4 extends From Had Irvine Park south for 0.72 miles to River Park.

Trail 5 begins at the Walden Pond area and then extends west along Mark's Slough for 0.79-miles (Alternate B) or west and then north along Tennessee Road for 0.57-miles (Alternate A), to an intersection with the North Boundary Trail.

Trail 6 is a 0.14-mile trail connecting the Oak Street Pedway to Booth Park.

Trail 7 is a 0.06-mile trail connecting the Oak Street Pedway to Ralston Square Park.

Trail 8 utilizes 7th Street, F Street, and 4th Street to provide a connection between Burkhart Creek Trail and the Oak Street Pedway. Trail 8 is 1.08-miles in length.

Trail 9 is a loop trail that begins at the West River trail and extends north and west for 1.26-miles to connect with Trail 17.

Trail 10 begins at the South Boundary Trail and extends east to provide a connection to Christopher Columbus Park and the surrounding neighborhood. Trail 10 is 0.42-miles in length.

Trail 11 is a loop trail that extends east from the South Boundary Trail, near the intersection of Oak Creek and South 5th Street, along Crowfoot Road and then loops back to South 5th Street. Trail 11 is 0.96 miles in length. Trail #11 connects to the west boundary trial and loops via a paved trail that runs along the storm water collection ditch that runs through Heather Estates.

Trail 12 extends south from Bob Smith Memorial Park for 0.44miles to provide a connection to Trail 13, and then the West River Trail. **Trail 13** begins south of Carroll park and extends west along Crowfoot Road for 1.60-miles to connect with the West River Trail.

Trail 14 extends north from the South Boundary Trail between Central Avenue and Washington Avenue for 0.26-miles to the proposed Cascade Drive Park.

Trail 15 begins at the intersection of Burkhart Creek and Maple Street and extends east for 0.15-miles to Green Acres School.

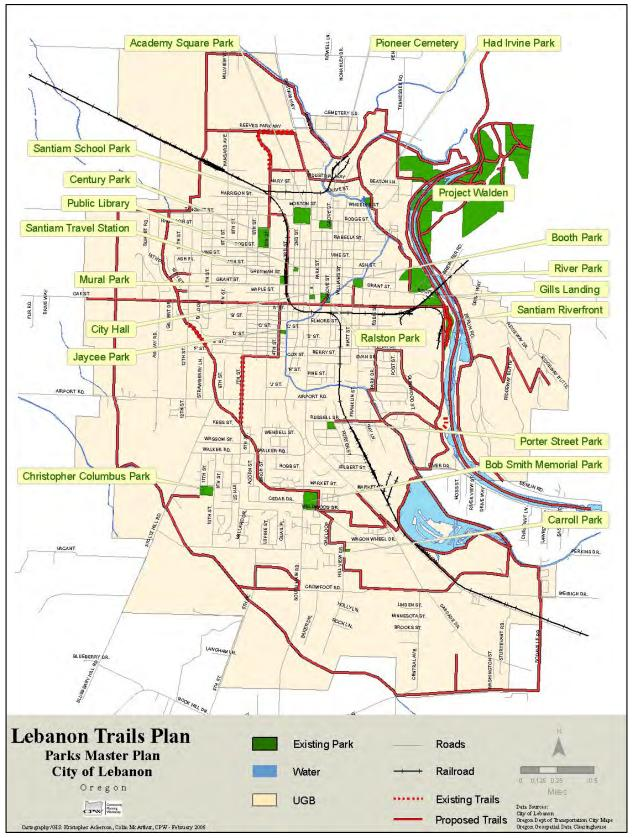
Trail 16 begins at Pioneer School and extends south along 5th Street for 0.40-miles to Santiam School Park.

Trail 17 begins at the proposed Porter Street Park and loops south along the Albany-Santiam Canal to connect with the West River Trail and then extends west back to the park. Trail 17 is 1.19-miles in length.

Trail 18 begins at Bob Smith Memorial Park and extends east to connect with the Cheadle Lake Trail. Trail 18 is 0.55-miles in length. The trail connects Bob Smith Memorial Park with the Santiam Wagon Road and the Cheadle Lake loop trail.

Trail 19 begins at Oak Street Pedway and follows the east side of the RXR right-of-way and 3rd Street north to Tangent, then to Santiam School Park and connects to Trail 16 at Tangent and 5th Street. Trail 19 is 0.72-miles in length.

Map 7-1. Lebanon Trail Plan



Source: Community Planning Workshop (CPW) 2006

Capital Improvements Plan (CIP)

Capital Improvement Programs (CIP) are often used as internal planning tools to identify proposed development projects and estimated costs for park development. The purpose of the CIP is to provide specific details for proposed improvements at the park level. Implementing these park projects will help the City of Lebanon fulfill its park system goals and objectives for the next twenty years. The CIP assists in the decision–making process and helps guide the City towards increased operational efficiencies. The CIP provides a strategy to enhance the City's ability to provide safe, healthy, and attractive recreation facilities and open space resources for its residents.

The 2006-2016 CIP is presented in a separate Parks CIP document. The Parks CIP reflects the input from three sources: (1) residents of Lebanon, gained through the community workshop, the youth workshop, and the household survey; (2) an inventory of existing parks and facilities, as well as discussions with public works staff; and (3) the Parks Committee/Tree Board, who provided feedback and refinement during two work sessions.

The CIP projects list are an extension of the recommended park improvements for existing facilities discussed in Chapter 3 and the park facility plan recommendations discussed in this chapter. The CIP provides a description of each project, estimated costs, and timeline for completion. The CIP focuses on improvement of parks based on meeting existing standards, developing facilities of high importance to residents, and improving connectivity within the City and park system.

Systemwide Priorities

The following criteria are recommended for prioritizing projects in the capital improvement plan.

High priority

- Recreation facilities upgrade and maintenance projects should have the highest priority, since they will have an immediate impact.
- Trail development should be a high priority considering the lack of facilities and the high interest in trail related activities.
- Wherever possible, the joint use of public facilities should be encouraged.
- Facilities that generate economic return should be a high priority.

Medium priority

- The acquisition of future park sites should have a medium to high priority because it is critical to preserve land while it is still available.
- New park development should have a medium priority. Those areas that do not have access to park and recreation facilities should be given the first priority.
- Preservation of open space should have a medium priority because of the minimal cost associated with acquisition and maintenance.
- Increasing riverfront opportunities should be given priority.

Low priority

• The development of a regional park should be given a low to medium priority because of the positive influence of tourism on the local economy.

Parkland Acquisition

Communities need parks of different sizes and types to adequately serve diverse populations. Lebanon needs to acquire and develop new parkland to meet the needs of the current and future population over the next 20 years. Based on this Plans evaluation of the current park system, discussions with City staff, and input received from the community, acquiring new parkland is critical in developing and maintaining the park system.

Existing Park System

The City of Lebanon currently owns and maintains 50.94-acres of developed parks. The developed parkland includes two mini parks, three neighborhood parks, two community parks, and one regional park. Developed parkland does not include special use areas and open space. Lebanon's current population is 13,500 residents¹⁴, resulting in a current level of service (LOS) of 3.76-acres per 1,000 residents.

Lebanon has not established an adopted LOS standard. Instead, the City intends to provide a sufficient LOS to each neighborhood based on an evaluation of the facility need for each neighborhood. The objective of the Lebanon park system is to provide a neighborhood or community park within walking distance (1/2 mile) of every residence. This strategy was developed based on direction from the Parks Committee/Tree Board and conversations with City staff.

¹⁴ Based on Portland State University (PSU) population estimates, 2004

The current park system contains multiple deficiencies in that large areas of the City are not currently served by parks. The focus of City land acquisition efforts is directed towards addressing these deficiencies.

Projected Parkland Needs

In 2025, additional parkland will be needed to serve the population, which is forecasted to grow to approximately 19,500 residents.¹⁵ To maintain the current LOS of 3.76-acres per 1,000 residents provided by the system, with the anticipated population increase, the City will need to provide approximately 74-acres of developed parkland. Table 7-3 displays the cumulative amount of developed parkland needed to maintain the current LOS standard for every five-year period through 2025 (assuming immediate development of all existing land). This could be achieved through the development of all existing undeveloped parkland and the acquisition of an additional 20-acres of new parkland.

2005	2010	2015	2020	2025
13,787	15,035	16,396	17,881	19,500
3.76	3.76	3.76	3.76	3.76
50.94				
2.80				
53.74				
51.84	56.53	61.65	67.23	73.32
1.90	(2.79)	(7.91)	(13.49)	(19.58)
	13,787 3.76 50.94 2.80 53.74 51.84	13,787 15,035 3.76 3.76 50.94 2.80 53.74 51.84	13,787 15,035 16,396 3.76 3.76 3.76 50.94 - - 2.80 - - 53.74 - - 51.84 56.53 61.65	13,787 15,035 16,396 17,881 3.76 3.76 3.76 3.76 50.94 2.80 53.74 51.84 56.53 61.65 67.23

Table 7-3. Projected Parkland Acquisition Needs

Notes: Undeveloped Parkland does not include the 150.85-acre Walden Pond site and the 0.40-acre Carroll Park site.

Source: Community Planning Workshop (CPW), 2005

Table 7-3 illustrates the importance of land acquisition. By 2010 the City's existing supply of undeveloped parkland will not be sufficient to maintain the current LOS standard without the acquisition and development of additional parkland.

The acquisition and development of four 5-acre neighborhood park facilities by 2025 would provide the City with a sufficient amount of developed parkland acreage based on current growth and population projections. Strategically locating neighborhood parks in areas currently underserved by parks would address the system deficiencies discussed in the previous section.

Parkland Acquisition Areas

The primary objective of the Parks Master Plan is to provide a neighborhood park within walking distance (1/2-mile) of all residential areas. Considering the service areas for parks and

¹⁵ Based on Portland State University (PSU) population projections, 2004.

expected growth areas, several current and future residential areas are not currently served by neighborhood parks. The service areas represent the area from which most of the users come to use the park (see Map 3-2). As shown on the map, the following areas are not currently served by parks:

- West area (from Burkhart Creek to the UGB)
- Central area (along Airport Road)
- Southern area (from Stoltz Hill Road to Sodaville Road)
- East/Central area (from the Albany/Santiam canal to the Santiam River)

Additional considerations are physical barriers, which may limit service in areas that appear served. For example, Highway 20, Highway 34, Burkhart Creek, and the Albany Santiam Canal exist as access barriers. Based on current service areas and the existence of physical barriers CPW identified priority locations for neighborhood or community park acquisition and development. These areas are displayed on Map 6-1.

Recommendations 1-8 though 1-11 discuss the need for neighborhood parks in locations that correspond to the areas listed above and displayed on Map 6-1. In addition, the future development of Porter Street Park as a neighborhood park will address an area with identified park need.

Parkland Acquisition Costs

Lebanon currently acquires parkland primarily through dedication and direct purchase. Estimating the cost of parkland acquisition is challenging. Each property is unique and its value is influenced by a unique set of factors. Location is among the most important of those factors, but not the only one that will influence value. From the perspective of vacant land in developing areas, land that is serviced will have a higher value than land that is not serviced. Subdivided land will be more expensive than tract land.

A cursory analysis of data from the City's buildable lands inventory indicates that tract land (parcels of 1 acre or larger) within the Lebanon are valued between \$1,500 and \$100,000 per acre. The average value of the land included in the sample was about \$22,000 per acre. It is likely that these figures underestimate land values given current market conditions. Thus, per acre assumptions between \$30,000 and \$60,000 were used to calculate parkland acquisition costs. Based on these assumptions and the need for 19.58 acres of additional parkland, the city can expect to spend between \$587,400 and \$1,174,800 on land acquisition in the next 20 years.

Park System Improvements Summary

The City can expect to spend approximately \$13,000,000 for trail development, maintenance, park acquisition, and development in the next 20 years. This value is based upon the maintenance costs of \$1000 per year per acre, land acquisition costs at an average cost of \$45,000 per acre for the 20 needed acres, \$100,000 per acre for new park development, and 35 miles of new trails. It does not include the costs of capital improvements that are identified in the CIP. Those costs are presented in the separate Parks CIP document.

Table 7.4: Estimated Costs for Park SystemImprovements

Years	2006-2010	2011-2015	2016-2020	2021-2025	Total
Estimated Cost of Park Maintenance*	\$295,000	\$320,000	\$345,000	\$370,000	\$1,330,000
Estimated Cost of Land Acquisition, Low Value	\$150,000	\$150,000	\$150,000	\$150,000	\$600,000
Estimated Cost of Land Acquisition, High Value	\$300,000	\$300,000	\$300,000	\$300,000	\$1,200,000
Estimated Cost of New Park Development**	\$500,000	\$500,000	\$500,000	\$500,000	\$2,000,000
Estimated Cost of New Trail Construction	\$2,209,581	\$2,209,581	\$2,209,581	\$2,209,581	\$8,838,324
Total Estimated Costs, Using Average Land Price	\$3,229,581	\$3,254,581	\$3,279,581	\$3,304,581	\$13,068,324

Source: Community Planning Workshop (CPW), 2006

Notes: * Assuming maintenance costs \$1,000 per developed acre consistent with Lebanon is currently spending. ** Assuming average development cost of \$100,000 per acre. Estimate based on City of Lebanon SDC Ordinance development estimates and average development cost estimates from the City of Eugene and Oregon Parks and Recreation.

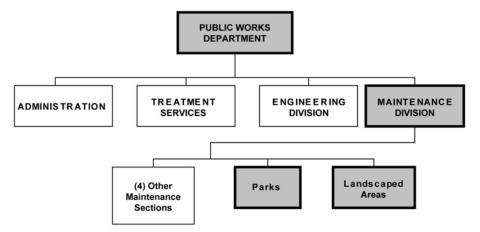
Chapter 8 Funding Strategy

This chapter recommends funding and support strategies to implement the capital improvement and acquisition priorities identified in this plan. The funding strategy includes an evaluation of public (federal, state, local) and private (foundations, corporations, individuals) funding sources. The funding strategy also addresses nonmonetary support in the form of partnerships and volunteerism. Some of the funding sources are new to the City whereas others have been utilized in the past.

Current Operations and Budget

Unlike most communities, the Public Works Department has the responsibility of managing and operating the park system in Lebanon. Parks reside under the Maintenance Division of the Public Works Department. The department uses both full-time and parttime employees to maintain the park system. Total employment levels are broken down in Table 8-1.

Figure 8-1. Department Operations



Source: City of Lebanon

Table 8-1. Employment Levels for Park and Recreation Services,2005-2006

	Full-Time	Part-Time	
Division	Employees	(FTE)	Total (FTE)
Administration	0.66		0.66
Parks Maintenance	2.34	0.40	2.74
TOTAL	3.00	0.40	3.40

Notes: FTE = Full time equivalent (2,050 annual hours)

Source: City of Lebanon

Operating Budget

The cost of parks maintenance operations has varied over the last six years. For most communities, the average is roughly 10-12% of the total General Fund expenditures.

	Total City General	Parks Maintenance	0/ - (T - (-)
Year	Fund Expenditures	Expenditures	% of Total
1999-00	\$4,218,342	\$163,258	3.9%
2000-01	\$4,041,838	\$191,494	4.7%
2001-02	\$4,430,552	\$186,852	4.2%
2002-03	\$4,951,418	\$389,174	7.9%
2003-04	\$4,380,137	\$342,081	7.8%
2004-05	\$4,253,841	\$382,457	9.0%
2005-06	\$5,260,507	\$499,307	9.5%

Table 8-2. Comparison of Park Maintenance Expenditures to Total City General Fund Expenditures

Source: City of Lebanon

NOTE: The increase in the percent of total is directly associated with increased grant funding during these periods and does not truly represent the funds that were available as a percentage of the overall general fund budget.

Current Budget and Future Funding Needs

The desired park system for the City of Lebanon will cost approximately \$13,000,000—not including capital improvement projects identified in the CIP—in the next 20 years. To meet this goal, the City must acquire additional funding for the development and operation of Lebanon's park system.

The City currently funds the majority of capital expenses through system development charges and grants. System Development Charges (SDCs) are fees imposed on new development to help fund off-site project impacts on the City's infrastructure. The City's SDC Ordinance assesses fees for both residential and commercial development. Table 8-3 provides a projection of park SDC revenues based on housing and employment forecasts presented in the 2004 *Lebanon Urbanization Study* (ECONorthwest, June 2004).

The analysis indicates that Lebanon's park SDC will generate approximately \$1.66 million over the 2005-2025 period.¹⁶ The majority of SDC revenues will come from residential development.

¹⁶ In 2005 dollars.

	2005	2010		2015		2020		2025	Tota	al 2005-2025
Residential										
Forecast										
Population	13,961	15,19	6	16,540		18,004		19,597		
Population										
Change, 5 year										
period		1,23	5	1,344		1,464		1,593		5,636
Expected										
Increase in										
Dwelling Units, 5										
year period*										
Single-family		44	1	480		523		569		2,013
Multifamily		13	9	152		165		180		636
SDC per dwelling										
unit										
Single-family		\$ 588.41	\$	588.41	\$	588.41	\$	588.41		
Multifamily		\$ 480.20) \$	480.20	\$	480.20	\$	480.20		
Residential SDC										
Revenue		\$ 326,472	2 \$	355,286	\$	387,008	\$	421,110	\$	1,489,877
Commercial										
Forecast										
Employment	7,849	8,66	0	9,471		10,282		11,093		
Employment										
Change, 5 year										
period		81	1	811		811		811		3,244
SDC per										
employee		\$ 52.28	3 \$	52.28	\$	52.28	\$	52.28		
Commercial SDC										
Revenue		\$ 42,404	l \$	42,404	\$	42,404	\$	42,404	\$	169,615
Total SDC										
Revenue		• • • • •			•	100 11-	•		•	4 959 451
Generated		\$ 368,876	6\$	397,690	\$	429,412	\$	463,513	\$	1,659,491

Table 8.3. Projected park SDC revenue, 2005-2025

Source: Base data from the *Lebanon Urbanization Report* (ECONorthwest, June 2004); SDC rates from the City of Lebanon; estimates by Community Planning Workshop Note: estimates are in 2005 dollars

Table 8-4 compares the estimated costs associated with park acquisition, development, and operations to the estimated SDC revenue. Note that some costs, such as maintenance and operations cannot be paid for with SDC funds.

Years	2006-2010	2011-2015	2016-2020	2021-2025	Tota
Costs					
Estimated Cost of Park Maintenance*	\$295,000	\$320,000	\$345,000	\$370,000	\$1,330,000
Estimated Cost of Land Acquisition, Low					
Value*	\$150,000	\$150,000	\$150,000	\$150,000	\$600,000
Estimated Cost of Land Acquisition, High					
Value*	\$300,000	\$300,000	\$300,000	\$300,000	\$1,200,000
Estimated Cost of Park Development*	\$500,000	\$500,000	\$500,000	\$500,000	\$2,000,00
Estimated Cost of New Trail Construction	\$2,209,581	\$2,209,581	\$2,209,581	\$2,209,581	\$8,838,32
Total Estimated Costs, Using Average					
Land Price	\$3,229,581	\$3,254,581	\$3,279,581	\$3,304,581	\$13,068,32
Revenues					
Estimated SDC Revenue	\$368,875	\$397,690	\$429,412	\$463,513	\$1,659,49
General Fund Maintenance Contribution	\$500,000	\$500,000	\$500,000	\$500,000	\$500,00
Total Revenues	\$868,875	\$897,690	\$929,412	\$963,513	\$2,159,49
Potential Deficit	(\$2,360,706)	(\$2,356,891)	(\$2,350,169)	(\$2,341,068)	(\$10,908,834
Average Annual Deficit	(\$472,141)	(\$471,378)	(\$470,034)	(\$468,214)	(\$545,442

Table 8-4. Comparison of Estimated Costs and SDC Revenues

Based upon this analysis, the City will face a deficit of about \$470,000 annually during the twenty-year period if the City continues to rely on SDC revenues and general fund contributions at the current rate. In order to meet the fiscal demands of an expanding park system, the City will need to pursue alternative funding strategies to meet this deficit. The following section discusses a variety of recommended funding options; additional information and sources can be found in Appendix E.

Recommended Funding Strategies

Lebanon will need to obtain funding from diverse sources to maintain and expand its park system. Table 8-5 summarizes the range of funding and support strategies available to Lebanon. Currently, the City is using a variety of strategies, including donations, grants, partnerships, and SDCs, in addition to general fund revenue. The City, however, has many options to expand both short and long-term parks funding.

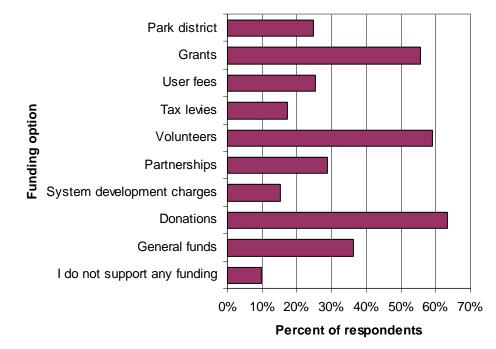
Funding Source	Implementation Time	Duration	Level of Current Use	Pros	Cons	
Partnerships	Short-Term	Varies	Yes	Builds cooperation	Requires ongoing coordination	
				Increases ability to pursue projects through sharing of resources	No guarantee of success	
Donations	Short-Term	Ongoing	Yes	Can be a win-win situation		
				May include land, financial, or materials	Requires continuous time and effort	
Grants	Short-Term	Varies and limited	Yes	Good track record with grants often leads to more grants	Requires staff time for applications (with no guarantee) and ongoing reporting	
				Often support new, one-time expenditures	Often short-term and only for specific projects (not usually including staff time)	
					Often require matching funds	
Parks and	Long-Term	Ongoing	No	Provides ongoing source of funds	Long-time to form	
Recreation District				All area park users (not only City residents) would pay for services	Some citizens may oppose	
				Fund source would directly and only benefit parks	Could mean loss of revenue (control) for City	
Land Trusts	Long-Term	Ongoing	No	Good way of working with landowners	Often have very specific projects in mind	
					Lengthy process	
					Land trusts may have limited resources	
Bonds	Long-Term	Limited	No	Distributes cost over life of project	Debt burden must not be excessive	
				Can generate substantial capital	May require voter approval	
Levies	Long-Term	Limited	No	Can generate reduced-interest funding	Intergenerational inequity (levies are carried by current users, although future users will benefit.)	
				Can provide substantial funding for short- term (under 10 year) projects	Requires voter approval (double majority)	
System Development Charge	Short-Term	Ongoing	Yes	Development helps pay for the capital improvements, which will be necessary to provide residents with adequate park services.	Can only be used for capital improvements, not for deferred or ongoing maintenance needs.	
				Ordinance in place		
Park Maintenance Fee	Long-Term	Ongoing	No	Would provide a stable stream of funding for maintenance Addresses identified maintenance funding issue Serveral Oregon cities have adopted	Requires passage by City Council Some citizens and busineses may oppose	

Table 8-5. Potential Park System Funding and Support Strategies

Figure 8-2 shows residents would be most likely to support the use of donations, grants, and volunteers as funding sources. Fewer than half of respondents supported the use of general funds, park districts, partnerships, user fees, SDCs, and tax levies. Moreover, nearly 10% of respondents felt that parks should receive no funding.

fees

Figure 8-2: Preferred Funding Options



Potential Funding Sources

The following list provides brief descriptions of sources for funding park improvements. The list includes both monetary and nonmonetary sources such as volunteerism and partnerships with community groups.

1. City General Fund

This source comes from the City's annual operating budget. In the past, park development and minor improvements has not been a high priority of the City.

2. Capital Improvement Fund

Some cities create a long term capital development program and allocate money each year for major projects. Currently, Lebanon does have such a program.

3. Special Serial Levy

This is a property tax assessed for the construction and/or operation of park facilities. This type of levy is established for a given rate for 3-5 years. This type of levy requires a simple majority of voter approval. The advantage of this type of levy is that there are no interest charges. However, because of Measure 5, this type of levy has become unpopular because it affects the overall tax limitation of the taxing agencies in the area.

4. General Obligation Bond

These are voter approved bonds with the assessment placed on real property. The money can only be used for capital improvements and not maintenance. This property tax is levied for a specified period of time (usually 20-30 years). Passage requires a majority approval by the voters. This type of property tax does not affect the overall tax limitation. One disadvantage of this type of levy is the high interest costs.

5. Revenue Bonds

These bonds are sold and paid from the revenue produced from the operation of a facility. This approach does not require voter approval unless required by local ordinance.

6. HUD Block Grants

Grants from the Federal Department of Housing and Urban Development are available for a wide variety of projects. Most are distributed in the lower income areas of the community. Grants can be up to a 100%. This is a program that would be applicable to Lebanon.

7. Systems Development Charges

These are development fees imposed on new development. The money can only be used for park land acquisition and/or development. Lebanon has this type of fee for funding new park acquisition and development. SDCs could be raised to recover more of the cost for capital improvements and land acquisition.

8. State Bicycle Funds

This is revenue from state gas taxes that are distributed to each county based on size. For Lebanon, the amount averages about \$2,500 a year.

9. State Marine Board Grants

Grants are available for the development and operation of marine related facilities. Such items as restrooms, docks, boat ramps, parking areas, etc. are eligible. Money is also available for education, safety training and maintenance of facilities. Grants up to 100% are available. Gill's Landing was developed with funds from this program.

10. Land and Water Conservation Fund

This is a federal grant program for the acquisition and development of parks and open space. At one time this was a significant funding source but over the years the amount has been significantly reduced. This program requires a 50% local match. Oregon Department of Parks and Recreation administers this program. Century Park tennis/basketball rehab and Weldwood Parking lot construction were improved with funds from this program.

11. Certificates of Participation

This is a lease-purchase approach in which the City sells Certificates of Participations (COP's) to a lending institution. The City then pays the loan off from revenue produced by the facility or from its general operating budget. The lending institution holds title to the property until the COP's are repaid. This procedure does not require a vote of the public. The City currently has a COP for water system improvements. This mechanism historically has a higher interest rate.

12. Donations

Donations of labor, land or cash. Several park facilities in Lebanon have been partially developed from labor and funds received from local service groups.

13. Public Land Trusts

Private land trusts such as the Oregon Parks Foundation Inc. and the Nature Conservancy of Oregon acquire and hold land for eventual acquisition by a public agency. Being a private organization, this type of trust has certain advantages over a city.

14. Lifetime Estates

This is an agreement between a land owner and the city that gives the owner the right to live on the site after it is sold.

15. Exchange of Property

An exchange of property is between a private land owner and the city. For example, the city could exchange an unneeded water reservoir site for a potential park site currently under private ownership.

16. Joint Public/Private Partnership

This concept is relatively new to park and recreation agencies. The basic approach is for a public agency to enter into a working agreement with a private corporation to help fund, build and/or operate a public facility. Generally, the three primary incentives that a public agency can offer is free land to place a facility (usually a park or other piece of public land), certain tax advantages and access to the facility. While the public agency may have to give up certain responsibilities or control, it is one way of obtaining public facilities at a lower cost.

17. Private Grants and Foundations

Private grants and foundations provide money for a wide range of projects. They are sometimes difficult to find and equally difficult to secure because of the open competition. They usually fund unique projects or ones of extreme need.

18. Urban Forestry Grants

There are two funding grant programs in the area of urban forestry. The first is funded by the U.S. Small Business Administration and provides grants to purchase and plant trees. Urban street tree planting programs are sometimes funded by this method.

19. Transportation Equity Act for the 21st Century (TEA21)

Oregon will receive considerable revenue from TEA21 for transportation enhancement activities and facilities. Some of the eligible projects related to recreation include trail development, acquisition of scenic easements, landscape and other scenic beautification projects and mitigation of water pollution due to highway runoff. This program is administered by the Oregon Department of Transportation (ODOT).

20. U.S. Forest Service Cooperative Forestry Programs

There are two funding grant programs in the area. One is for Economic Diversification Studies and the other is for Economic Recovery. These types of grants are awarded to timber-dependent communities. In 1993, the appropriation was 542,000 for studies and 765,000 for development.

21. Forest Plan Program

The details of this program are still unavailable. However, it is anticipated that this program will be a major source of revenue for projects in the Lebanon area.

22. Park Utility Fees

Similar to a water bill, park utility fees allow the community to pay for ongoing park improvement and maintenance costs. The City determines the fee amount, which may change to reflect costs. Each developed parcel pays the utility fee, which begins upon connection to the water system. Other determinants include household occupancy and/or use of improvements. The fee is then included as a line item of the utility bill. The ordinance also allows the City to change the fee based upon revised estimates. The City of Medford established a park utility fee ordinance. The ordinance imposes a per unit/monthly fee that is billed via the City water bill. If the City of Lebanon enacted a \$1.00 fee per household, it could expect to receive approximately \$66,000 in 2006 (5,500 households x \$1/mo x 12 months) and \$92,000 in 2025.

23. Park and Recreation District

Many cities utilize a parks and recreation district to fulfill park development and management needs. ORS Chapter 266 enables the formation of a park and recreation district. According to statute, there are several initial steps required to form a park and recreation district.

Formation of a parks and recreation district should involve all interested citizens within the area proposed to be served by the district. The City and interested residents should consider the following:

• The area to be served (rough boundaries should be established, specific boundaries will be required with the formal proposal)

- The assessed valuation of the area to be served
- Sources of potential revenue, such as taxes, user fees, grants, etc.
- The anticipated level of services to be provided
- The cost to provide these services
- One aspect associated with forming a park and recreation district is that city staff would give all or partial control of parks and recreation to another organization. This could be viewed as a drawback as the City loses control over park acquisition and maintenance or a benefit as the City's parks facilities would be maintained and paid for through a separate source.
- A benefit of a park and recreation district is the potential formation of a permanent tax base from property tax assessments specifically for parks. Upon formation of a district, the chief petitioners must complete an economic feasibility statement for the proposed district. That statement forms the basis for any proposed permanent tax rate. The assessment must include:
- A description of the services and functions to be performed or provided by the proposed district
- An analysis of the relationships between those services and functions and other existing or needed government services
- A proposed first year line item operating budget and a projected third year line item operating budget for the new district that demonstrates its economic feasibility

Based on this analysis, the chief petitioners can determine the permanent tax rate for the district. If there is a formation election held, the permanent tax rate, if any, must be included in that election.

Park and recreation districts require a commitment from residents and staff. Outreach and surveying are two important aspects of delivering needed services. If residents are interested in pursuing a park and recreation district, they should also consider who would make up the board and what other funding mechanisms would be pursued—such as a park and recreation foundation.

24. Cheadle Lake Urban Renewal District (URD)

Lebanon adopted the Cheadle Lake Urban Renewal Plan in August 2000. The Plan creates the Cheadle Lake Urban Renewal District (URD). The purpose of the Plan is to (1) encourage rehabilitation and redevelopment consistent with the City's comprehensive plan and zoning regulations, (2) provide the infrastructure necessary for redevelopment of the area, and (3) stimulate economic development.

Park improvements could be paid for with money financed through the urban renewal district.

Appendix A Facilities by Park

S	2
ç	J
£	V
c	J
τ	כ
¢	D
<u>د</u> .	2
2	2
-	ç
Δ	<u>_</u>

Ľ

		· · · · ·						·																								
	Eacility Soccer						ო							\square					Ц									2		\square		5
	Portable Restro																								2							2
	Community Cen	_						-																						_		1 1
	Backflow devic	2		٢			٢		-	2	С		1		2								4		7					$ \rightarrow$		20
uis	Drinking Founts	2	١	٦			ო	-	~		-		1	-	1		-				-		٦		2							17
	IIəW		1	_			-				Ŧ											-										3
	* pre 2000	2003	*2000	*2000	AN	ΑN	2000	AN	*2000	ΝA	01&04	NA	003	AΝ	*2000	*2000		٨A	ΝA	*2000	2004		*2000		*2000	2004	ΝA	2003	003	AN	AN	٨A
p;	Year Develope	2	*	*			*		*`		ò		2		*	*									*	2		2	2			
ţ99	Trail Unpaved Fo																			620	2255		414				1614					4903
ţə	Trail Paved Fee	1235					686				356		269		82										971							3599
	Trail head																										١					٢
:	Tennis Court						С																									3
	Shower	L									2																					2
ţ9:	Road Paved Fe										548														1704							2252
ţə:	Road Gravel Fe																								2741							2741
	Restroom		2				2	2			2		2						Щ				2		2							14
	Kiosk																												2			2
БЭ	Playground Are		٢	٢			2		Ţ				1								-				~							8
9	Picnic Tables	4	5	10				10	9		-	2			٢	3					4		14		87							147
r	Picnic Shelter			-			-		~														٦	-	4							6
pə/	Varking Lot Pav	1	1							-	٢			2	1						1			-	-				٦			11
pəjə	Parking Lot Grave			-								1													9				1			6
	Open Space are	-																									1			_	-	1
-	ioA əosq2 nəqO																										5.42					5.42
БЭ	aqsəsbnsJ					-								8				2	-												-	13
69	Special use are									٢																						٢
	Irrigation	1	١	-			-		-	-	-				٦						-		٢		~			٦				12
ţ,	Horshoe Cour																								14							14
	sətiS qmsD										22																					22
sə	Downtown Tree													16																	48	64
	Boat Ramp & Do										-																					١
	Basketball Cou		3	-			2		-												2									\rightarrow		03
-		8				2	50	NA	22	50	23		34	4	44	60		17	23	24			34	4	、 #	t7		37 1	37		2	72.9 10
	Developed Acr	7.48	8.49	2.36	0.42	0.17	6.29	Z	3.5	0.29	6.23	.38	0.64	0.14	0.44	0.09		0.17	0.5?	2.64	7.26	1.42	1.84	0.64	####	2.47	5.42	5.37	1.3			
	oA beqolevebnU				ō							1.										-					.5			150.00	_	5 158.6
	Developed Par	1	٢	٢			٦	Ц	-		-		1		1	1				-	1		٦		-			1	1	\dashv		15
ark	sq bəqoləvəbnU		_		-							1			_	-						~			-		-			1	.	2
	Acres	7.48	8.49	2.36	0.42	0.17	6.29	NA	3.52	0.29	6.23	1.38	0.69	0.14	0.39	0.09		0.17	0.5?	2.64	7.26	1.42	1.84	0.64	15.00	2.47	5.42	5.37	1.37	150.00	0.02	232
Amenity	Park Name	Academy Square	Bob Smith Memorial Park	Booth Park	Carrol Park	Cedar Walkway	Century Park	Century Pk Com Ctr	Christopher Columbus Park	City Hall	Gill's Landing and RV Park	Had Irvine Park	Jaycee Park	-andscape Areas	Library	Mural Park	Mountain River Village	North and South Entry Signs	West and East Entry Signs	Pioneer Cemetery	Pioneer School Park	2240 Porter	Ralston Park	Ralston park addition 2005	River Park	River Park West	Santiam Frontage	Santiam School Property	Santiam Travel Station		Downtown Projec	TOTALS

Appendix B Lebanon Parks Survey Results

Survey Methodology

In June, 2005, a written survey was distributed to a random sample of 1500 Lebanon residents. A survey is an important tool in assessing community needs and a common component of Park and Recreation Facilities Plans. CPW has developed a systematic approach to survey design and analysis. The following tasks illustrate the CPW approach for mail surveys:

Content Development

CPW developed survey questions based upon previous park needs surveys, conversations with City staff, and the Lebanon Parks Committee/Tree Board. CPW expanded upon those discussions and developed questions and responses in a format appropriate to the type of information to be gathered. The survey included demographic questions to allow analysis of responses by demographic characteristics.

Distribution

A total of 1500 surveys were distributed by mail, which is an adequate sample size given the project scope. The random household sample was selected from voter records. The survey mailings consisted of a cover letter that describes the nature and importance of the survey along with the confidential nature of the research, a copy of the survey, and a postage-paid return envelope. For those who did not respond after the first survey, a second survey was mailed approximately one week later, containing a cover letter, a second copy of the survey, and a postage-paid return envelope.

Survey Analysis

The survey responses were tabulated and analyzed using Statistical Package for the Social Sciences (SPSS) software. SPSS allows for extensive statistical analysis and cross-tabulation of survey responses.

City of Lebanon Parks Survey

The following is a copy of the distributed survey and includes the responses to each question. Written comments received from the survey are listed afterwards.

Lebanon Parks Survey

Instructions: Your household has been randomly selected to participate in this survey about parks in the Lebanon area. This questionnaire should be filled out by an adult in the household, someone 18 years of age or older. Please answer the questions on behalf of all members of the household. To be entered in the drawing, please return the survey in the enclosed postage-paid envelope by **June 30**. All responses will be kept confidential.

Your participation is voluntary. If you have any questions regarding the survey, please contact Robert Parker at the University of Oregon (541-346-3801) or Rod Sell with the City of Lebanon (541) 258-4281. If you have questions regarding your rights as a research participant, please contact the Office of Human Subjects Compliance, University of Oregon, 5219, Eugene, OR 97403, or call (541) 346-2510. Please mail completed survey in the enclosed business reply envelope.

First, we would like to ask you some general park and recreation questions.

- Q-1 In your opinion, how important are parks to Lebanon's quality of life?
 - □ Very important 69%
 - □ Somewhat important 26%
 - □ Neither important nor unimportant 2%
 - □ Somewhat unimportant 1%
 - □ Very unimportant 1%
 - \Box No opinion 1%
- **Q-2** How satisfied are you with the overall quality of the parks and recreation system in the City of Lebanon?
 - □ Very satisfied 7%
 - □ Satisfied 32%
 - □ Neither satisfied nor dissatisfied 28%
 - □ Dissatisfied 24%
 - □ Very dissatisfied 7%
 - \Box No opinion 3%
- **Q-3** How do you most frequently get to parks in Lebanon?
 - □ Walk 37%
 - \Box Drive 60%
 - □ Bike 13%
 - \Box Other, please explain 4%_
 - \Box Do not use parks 10%

Q-4 Approximately how often do you or members of your household use the following park and recreation facilities? (Please check the appropriate box for each facility.)

Park	Never	Rarely (1-3 times/ year)	Occasionally (4-12 times/ year)	Sometimes (2-3 times/ month)	Often (1- 3 times/ week)	Daily (4-7 times/ week)	Don't know
Academy Square Park	81%	8%	2%	2%			7%
Booth Park	38%	36%	13%	8%	4%	1%	
Burkhart Creek Trail	83%	6%	1%	1%	1%		9%
Century Park	32%	29%	24%	8%	5%	2%	1%
Christopher Columbus Park	68%	13%	7%	5%	2%	0%	5%
City Hall	67%	17%	9%	2%	1%		4%
Eagle Scout Trail	85%	6%	1%	0%	0%	0%	7%
Gill's Landing	30%	29%	24%	10%	4%	2%	
Gill's Landing Campground	80%	13%	1%	1%	2%		0%
Had Irvine Park	85%	6%	0%	0%	0%		8%
Jaycee Park	84%	6%	3%	1%	0%		5%
Library Park	72%	12%	10%	2%	2%	0%	2%
Mural Park	82%	10%	5%	1%	1%		2%
Pioneer Cemetery Park	76%	13%	5%	2%	1%	1%	2%
Pioneer School Park	79%	11%	4%	2%	1%	0%	3%
Ralston Square Park	34%	26%	24%	9%	3%	2%	2%
River Park	16%	29%	32%	13%	5%	4%	1%
Santiam Travel Station	76%	14%	3%	2%			4%
Santiam Riverfront	62%	14%	11%	5%	1%	1%	6%
Santiam School Park	86%	5%	2%	2%	0%	0%	5%
Weldwood Park	58%	20%	13%	5%	5%	1%	2%

Q-5 If you "never" or "rarely" use the parks in Lebanon, what are the main reasons? (Check all that apply.)

- □ Inadequate facilities 49%
- □ Condition of facilities 49%
- □ Feel unsafe 31%
- \Box Don't know where parks are 94%
- □ Too far away 21%
- □ Too crowded 3%
- \Box Don't have time 47%
- □ Would rather do something else 28%
- □ Other (Explain) 26%_____

Q-6 How often do you or someone in your household participate in the following activities locally or elsewhere? Please check the appropriate response for each activity.

Recreation Activity	Do Not Participate	Infrequently (1-11 times/ year)	Moderately (1-3 times/month)	Frequently (1 or more times/week)
Basketball	63%	23%	6%	8%
Bicycling	34%	24%	25%	17%
Boating/Rafting/ Kayaking	48%	38%	9%	5%
Camping	32%	52%	13%	4%
Disc Golf	84%	11%	3%	1%
Dog Walking	52%	12%	11%	25%
Festivals/Special Events	12%	67%	14%	6%
Fishing	41%	40%	11%	8%
Golf	72%	16%	6%	5%
Group Exercise Class	76%	10%	5%	9%
Horseshoes	78%	20%	2%	1%
Jogging	70%	13%	6%	11%
Picnics/BBQs	13%	54%	24%	8%
Playground Use	45%	26%	17%	12%
Skateboarding	82%	6%	6%	6%
Soccer	78%	12%	6%	4%
Softball	68%	20%	8%	4%
Tennis	79%	15%	4%	2%
Volleyball	80%	17%	2%	1%
Walking/Hiking	57%	23%	25%	33%
Watching Sports Live	46%	33%	13%	7%
Wildlife Viewing	36%	32%	20%	11%

- **Q-7** Do you think the City's Parks program should provide organized activities? (examples: sports leagues, nature walks, ceramics, youth camps)
 - □ Yes 69%
 - □ No 17%
 - \Box It depends (please explain) 14%

Q-8 Should the City provide for lake recreation opportunities, such as boating and fishing?

Yes 49%

No 28%

No opinion 18%

explain) 5%

It depends (please

- as Q-8a If your answer in Q-8 was yes, what kind of opportunities would you want?
 Small Boat Sailing/Row 76%
 Small Boat Motorized 41%
 - \Box Canoeing 65%
 - □ Flat Water Kayaking 41%
 - □ Lake and Pond Fishing 81%
 - Other (Explain) 13%

Next, we would like to ask you some questions about your satisfaction with Lebanon Parks.

Q-9 The City would like to know what residents think about the condition of Lebanon parks and what would improve them. The following table lists area parks and provides a column to rank the individual facilities. In the ranking column circle the number that represents your level of satisfaction with these facilities. In the following column you can provide comments about how these facilities can be improved.

1= Very Satisfied 2= Somewhat Satisfied 3= Neutral 4= Somewhat Dissatisfied 5= Very Dissatisfied DK= Don't Know Park

Facility		General Satisfaction Ranking Comments and Concerns (Consider Landscaping, Safety, Maintenance, etc.)							
	1	2	3	4	5	6			
Academy Square Park	2%	4%	13%	5%	3%	73%			
Booth Park	6%	24%	26%	16%	7%	21%			
Burkhart Creek Trail	1%	2%	11%	1%	2%	83%			
Century Park	9%	29%	22%	10%	5%	25%			
Christopher Columbus Park	3%	11%	17%	6%	6%	57%			
City Hall	6%	6%	22%	5%	4%	57%			
Eagle Scout Trail	2%	1%	9%	1%	2%	85%			
Gills Landing	13%	28%	25%	8%	5%	21%			
Gill's Landing Campground	12%	14%	20%	7%	4%	42%			
Had Irvine Park	1%	1%	10%	1%	2%	84%			
Jaycee Park	3%	3%	17%	4%	7%	66%			
Library Park	6%	11%	25%	5%	3%	50%			
Mural Park	5%	11%	23%	6%	5%	50%			
Pioneer Cemetery Park	4%	6%	22%	6%	5%	57%			
Pioneer School Park	3%	6%	21%	3%	2%	65%			
Ralston Square Park	21%	18%	18%	8%	4%	31%			
River Park	15%	26%	23%	14%	12%	11%			
Santiam Riverfront	4%	10%	16%	3%	5%	62%			
Santiam Travel Station	7%	10%	17%	3%	5%	58%			
Santiam School Park	1%	5%	16%	4%	3%	71%			
Weldwood Park	10%	16%	23%	6%	3%	40%			

Next, we would like to ask how important various park, facility, and program characteristics are to you and your household.

Q-10 Please circle the number that best indicates the level of importance for each of the following categories of parks and recreation service for existing and/or new facilities and services in the Lebanon region. (Circle one response for each item.)

Category	Very Important	Important	Neutral	Unimportant	Very Unimportant	Don't Know
Population Served					-	
Children (0-12)	69%	18%	6%	2%	2%	4%
Teenagers (13-19)	46%	36%	10%	2%	2%	4%
Adults (20-64)	31%	43%	19%	2%	2%	3%
Senior Citizens (65+)	35%	35%	19%	4%	2%	4%
Families	62%	26%	5%	1%	1%	5%
Low-income	40%	29%	15%	4%	4%	8%
Disabled	43%	32%	15%	2%	2%	6%
Features						
Close to home or work	28%	35%	29%	4%	2%	2%
Facility is well-maintained	76%	16%	5%	0%	1%	2%
Not crowded	23%	39%	30%	5%	1%	2%
Convenient hours of operation	42%	39%	14%	2%	2%	2%
Safety	74%	16%	7%	0%	2%	2%
Facilities						
Activity Center	26%	27%	33%	6%	2%	5%
River Access	22%	35%	31%	8%	2%	3%
BMX Bike Park	15%	21%	39%	13%	6%	6%
Community Center	19%	39%	31%	6%	3%	3%
Community Gardens	19%	30%	35%	9%	4%	4%
Library	51%	25%	16%	16%	3%	2%
Paved Trails	28%	37%	19%	9%	3%	3%
Unpaved Trails	22%	35%	35%	6%	2%	3%
Playgrounds	22%	31%	35%	6%	2%	3%
Picnic Areas	56%	33%	7%	1%	1%	2%
Skatepark	55%	35%	6%	1%	1%	2%
Water Play Fountain	26%	26%	32%	7%	7%	3%
Boat Launch	21%	28%	35%	7%	4%	4%
Water Trail	21%	30%	37%	7%	2%	3%
Special Events Facilities	17%	26%	36%	10%	3%	8%
Sports Fields						
Baseball	29%	40%	19%	4%	3%	4%
Football	36%	36%	19%	3%	2%	4%
Soccer	27%	32%	29%	7%	2%	4%
Sports Courts	0.407	050/	000	10/	00/	404
Basketball	34%	35%	22%	4%	2%	4%
Racquetball	36%	36%	18%	3%	3%	4%
Tennis	18%	25%	36%	11%	4%	5%
Volleyball	29%	38%	23%	3%	3%	4%
Parks	400/	000/	000/	F 0/	407	00/
Mini parks (2,500 ft ² to 1 acre)	18%	36%	33%	5%	4%	3%
Neighborhood parks	46%	35%	14%	2%	2%	2%
(1.1 acres to 10 acres)		A 1A 1	4	00/		
Community parks	41%	34%	17%	3%	75%	3%
(10.1 acres to 50 acres) Dog Park	24%	24%	30%	10%	9%	3%
Open space (undeveloped)	23%	15%	39%	10%	8%	6%
ebanon Parks Master Plan		February				070

- Q-11 Do you think the Lebanon region and the City of Lebanon need, or don't need, additional parks? (Check all that apply)
 - The Lebanon region *needs* additional parks 38%
 - The Lebanon region *does not need* additional parks 32%
 - The City of Lebanon *needs* additional parks 32%
 - The City of Lebanon *does not need* additional parks 15%
 - Don't know 17%
- Q-12 If you think the Lebanon region or the City of Lebanon need additional parks, please indicate what kind of parks and the type of facilities you would like.

Q-13 How do you believe the City should direct its efforts and resources? Please circle the number that best indicates the level of importance for each of the following categories.

Activity	Very Important	Important	Neutral	Unimportant	Very Unimportant	Don't Know
Maintain the existing park system as it now exists	45%	30%	15%	3%	3%	3%
Upgrade or renovate existing park areas	49%	32%	9%	3%	2%	4%
Acquire and develop more parks, trails and open space	27%	15%	24%	12%	14%	7%
Abandon some existing park areas and focus efforts and resources on remaining parks	14%	15%	35%	8%	13%	15%

Next, some questions about funding parks in the Lebanon area

Q-14 Would you be willing to pay more for new parks, open space, facilities, and recreation programs?

Yes 41% No 42% It depends (please explain): 16%	Q-14a If your answer in Q-14 was <i>no</i> , would you be more willing to give money if you were sure it would go to a specific project you wanted?
	 Yes, What projects would you support? 40% No 48% It depends (please explain): 11%
	Now skip to Q-16

- **Q-15** If you answered yes or it depends in Q-14, how much **more** on an **annual basis** would you be willing to pay for a higher level of service?
 - □ Less than \$25 25%
 - □ \$25-49 32%
 - □ \$50-74 14%

- □ \$75-\$99 **12%**
- \$100-149 11%
- □ \$150 or more 6%
- **Q-16** If you had \$100.00 to spend on parks in Lebanon, how would you divide it among the following categories? (You can put it all in one or in any combination of categories.)

Activities/facilities	Dollar Amount		
Additional mini parks (2,500 sq. ft. to 1 acre)	\$	2.18	
Additional neighborhood parks (1.1 acres – 10 acres)	\$	8.21	
Additional community parks (10.1 – 50 acres)	\$	6.41	
Additional natural areas	\$	4.99	
Additional trails	\$	9.29	
Additional sports facilities/fields	\$	12.32	
Maintenance and improvements to existing facilities	\$	49.47	
Other (specify)	\$	7.12	
TOTAL	\$	100.00	

Q-17 Which of the following funding options would you support to fund parks? (Check all that apply.)

- □ I do not support any funding 10%
- □ General funds 36%
- Donations 63%
- □ System development charges 15%
- □ Partnerships 29%

- □ Volunteers 59%
- \Box Tax levies 17%
- User fees 25%
- □ Grants 56%
 - □ Park district 25%

Finally, some questions about your household.

Q-18 How long have you lived in the Lebanon area? ______ years

0-1 year	3%
2-5 years	12%
6-10 years	13%
11-15 years	10%
16-20 years	9%
21 or more	
years	53%
Total	100%

Q-19 Do you own or rent your home?

- □ Own 82.4%
- □ Rent 14.3%
- □ Other 3.3%

Q-20 Please estimate your *total household income, before taxes,* in 2004?

- □ Less than \$10,000 8%
- □ \$10,000 to 19,999 9%
- □ \$20,000 to 29,000 10%
- □ \$30,000 to 39,000 13%
- □ \$40,000 to 49,000 16%

- □ \$50,000 to 59,000 13%
- □ \$60,000 to 74,999 15%
- □ 75,000 to 99,999 10%
- □ \$100,000 to 149,999 6%
- □ \$150,000 or more 1%

Q-21 What is your age? _____ years

Age	
Group	Percent
18-24	7%
25-34	13%
35-44	15%
45-54	21%
55-64	23%
65-74	10%
75 or	
older	11%
Total	100%

Gender? □ Male 34% □ Female 66%

Q-22 How many people live in your household? (Write a number in each blank; enter 0 if none.)

 Under 18 years

 18-64 years

 65 years and over

 TOTAL

Average household size: 2.77 persons

Q-23 Please provide any additional comments or suggestions related to parks in Lebanon in the space provided below.

Thank you for your assistance!

Written Responses

Q-3 How do you most frequently get to parks in Lebanon? Other please explain...

- Used to walk all the time, until city changed park from multi-use to baseball only. Now have to drive, if go. All are too far away.
- Skateboard
- Depends on which park distance
- Never use
- Have to depend on others to get us to any park
- Entertainment & picnicking
- What parks are you speaking of?
- There are no nice parks besides Waterloo
- Meet friends
- Car

Q-5 If you "never" or "rarely" use the parks in Lebanon, what are the main reasons? Other explain....

- Rest rooms <u>filthy</u>
- Bike to Waterloo
- Spend time in backyard park-like setting
- I use parks only when involved in a social or group activity.
- Work out of home & don't have children that take part in sporting events, etc. Would take grandchildren, but would like parks on S.E. side of town, perhaps near new school.
- Too busy
- New to the area
- Prefer other parks
- Simply not inviting
- Never heard of them not sure if we've been there or not. An address next to the name would be helpful because I'm sure we've been to all of these just don't know what's what.
- Lots of work to do
- I travel to Albany or Corvallis for <u>nicer</u> parks
- River Park restrooms too far away for campers, overnighters are mostly homeless living there do not recommend camping at River Park. We use Ralston for concerts enjoy it very much!
- When I have my great grandchildren I take them
- I go when I have grandchildren, also go with a friend
- Other people who use parks, too much drug use
- Busy senior who just has not used parks, but glad to know they are there
- When we do go to a park we go to Waterloo Park as there are things for small children to do and bathrooms close and usually have a roof over the tables when we have a big group like a family reunion. And have a beautiful setting besides all those trees
- Some are cemeteries, not parks
- No real reason to go there
- Health reasons
- The smaller parks are not maintained i.e. baseball diamonds. We need wading pools!! We need parks & rec summer employment that has activities planned activities. We need a skateboarding park.

- Looking for a place to safely exercise myself & dog
- Recently moved here from Indiana
- Live 2.5 miles outside city
- Mobility impairment
- No bike paths
- Parks are allowed to dry up and brown in the summer
- Don't have children
- Do not have a reason to use
- Ability to access park through alt. forms of transportation: bike, walk, etc. No bike paths. Some "parks" are too small for use
- Age & health have slowed us down.
- I don't enjoy going places by myself & would far rather do something mentally stimulating!
- Don't have small children
- Play @ elem school play structures & other not aware of facilities @ most parks
- These are not parks, I've never even heard of them
- Check out Drake Park in Bend, Oregon. That's a park!
- Is Gills Landing CG open yet?
- Use mostly for "special occasions" never to "relax"
- The grounds could be kept up better
- Feel unsafe, esp. River Park
- Re Mural park & the others I enjoy driving by them. I'm glad they are there.
- I go with church gatherings
- My husband is in a wheelchair
- Limited mobility due to age and physical impairment
- Most park hosts are <u>rude</u>! Campground at Gills Landing
- Because of my age I don't get around that much
- I have lived in Lebanon for over 30 years and am unaware of several of these parks where are they?

Q-7 Do you think the City's Parks program should provide organized activities? It depends explain.....

- There is nothing for kids over 12 yrs old to do in this town.
- Sometimes for fun
- If sports fees are not too high
- If they fund themselves
- They can be offered, but also paid for by people using
- Depends on other such activities available in community
- If there is genuine interest in an activity, then a program should be provided. Programs must be dropped as soon as participation wanes.
- Scope of budget obviously restricts, programs to targeted audiences. I believe the elderly & the youth should have priority.
- How well the event is advertised putting signs up & in the Lebanon Express doesn't work.
- If it is for the better good of the park
- Allow organizations to use without charge
- If they are self-supporting
- Leave it to Boys/Girls Club to plant & operate organized activities
- Scope of budget obviously restricts programs to targeted audiences. I believe the elderly & the youth should have priority.
- We would <u>LOVE</u> organized activities.
- I don't know if you would find the support in the community for such programs.
- <u>Please</u>, we need this in our community

- Right now, I don't think they have the money to support would be good if they could swing it
- Do not need another paid government employee
- A recreation program would be nice for local people
- Would be nice to see these activities provided for our youth if people knew about the activities
- Anything to get people together
- These are offered through LBCC
- If reliable volunteers could be encouraged to donate time & skills
- If it's going to cost us anything
- Adult leagues (softball, volleyball, basketball) & youth activities not provided by the Boys & Girls Club would be great, but should be financially self-supporting.
- Something that everyone could enjoy large park with running paths & biking (long paths). Maybe skateboard areas for skateboarders so they stay off streets
- If could be done and at a reasonable cost and thought out in earnest before jumping in
- Would be nice but not high in budget priority
- Something for kids, especially during the summer
- Soccer, softball, youth camps
- Only if participant pays to cover direct costs
- Not routinely for special events funding is a problem for city
- If the business community &/or various fraternal &/or other organizations carry most of the financial load as well as volunteer staff
- Should not be in conflict with Boys & Girls Club
- It would be nice, although more expense for us
- B & G Club could use support from city to expand programs & facilities
- <u>No</u> it would cost \$ for <u>employees</u> Boys & Girls Club does a good job
- Already provided by Boys & Girls Club
- If enough people would be interested
- Would like to see if there is enough response
- Sports programs are provided by other organizations. The other things can be sponsored by the city with the cooperation of youth organizations and city groups and, dare I say it, churches.
- If there is proper funding to make the activities worthwhile
- That would be awesome
- If you bring Oregon Symphony to town, I'll go
- Nature walks
- Definitely!
- I think with the right exposure it could be fun
- It would be nice, but funding being limited I think money needs to be spent on keeping the parks nice
- Maybe sports leagues or youth camps
- Rather have more/better facilities than organized activities. If any activities, would prefer nature walks.
- If there are enough participants/interest
- Should concentrate on providing better facilities for a large cross-section rather than certain specific groups
- If there is enough participation and \$ is sufficient
- Particularly for the youth
- Need more for the kids. They're not going to have a skating rink much longer & they're hanging out on Main St next to a bar & across from a bar. They could be in danger from drunks, fights, etc.
- We already have sports directed at children. More activities for us who work from 6-6pm week & can't do a lot of these now.

• I think Lebanon can use all the programs it can get to keep the young people busy or involved in the community. There just isn't enough for the younger teens (9-15) to do.

Q-8 Should the City provide for lake recreation opportunities such as boating and fishing? It depends explain....

- If there is money, but taxpayers would need it
- Concerns over liability & only w/parental supervision. A lakeside ramp would be nice.
- Make sure we can water ski!
- I'm concerned about safety and liability with river activities a lake would be safer
- Where would this happen? River is not that large
- No lake in Lebanon
- If current assets could be incorporated don't want to build from scratch or buy
- Not the creation of any ponds or lakes, but better access to the river for canoeing & kayaking. Foster Lake is there for boaters.
- Small day sailing
- Our taxes should be used to pave the unpaved roads in the city
- Where is the lake?
- If there is lake or river access on city property
- We already have the river
- Will it be with donations and mostly volunteer help?
- It depends on the lake
- What lake?
- Yes, I think I will help commerce. Lebanon needs all the help it can get.
- Provide the place and opportunity w/volunteers and donated equipment
- User fee supported after donation to build
- All kinds!
- I think they should maintain our parks like mow the lawns, keep it clean supply swings & playground equipment
- Fishing activities would be nice & boating of available
- I think having these things available will be helping encourage healthy activities with guidance

Q-8a If your answer in Q-8 was yes, what kind of opportunities would you want? Other explain....

- Safe swimming areas
- Rapid surfing
- Swimming/beach area/picnic area
- Where grandparents could take kids
- Paddle boats similar to Waverly Park
- No jet skis
- Water skiing
- Swimming beach
- Sail boarding
- Sail boarding
- Different strokes/different folks
- Diving or swimming in open water classes

Q-9 The City would like to know what residents think about the condition of Lebanon parks and what would improve them. The following table lists area parks and provides a column to rank the

individual facilities. In the ranking column circle the number that represents your level of satisfaction with these facilities. In the following column you can provide comments about how these facilities can be improved.

Q-9a (Academy Square Park)

- Waiting to see further use of bldgs
- Could be very nice
- Looks like nothing there
- Is this the old middle school?
- More benches
- Needs more landscaping, tables
- Enjoy seeing it used!
- Power wash sidewalk, stain bench, landscape bark mulch
- It looked better when my parents moved to Lebanon in 1950!
- Where is it?
- Should have left school/trees
- Shere is this one?

Q-9b (Booth Park)

- Not well maintained (I think the Lions Club or ?? was taking care of)
- Needs more upkeep/bathrooms
- Needs restrooms & more tables
- Gross
- No restroom facility
- There's very little play equipment
- Old structures, unclean
- Not much activity for kids, no bathrooms
- Needs better playground equipment & RR
- Playground safety, needs upgraded
- Need better playground equipment for kids
- Usually very boring
- Playground equipment not safe for preschoolers (3-6), slide especially
- Good for ball games, nothing else
- Landscaping, playground
- Cleanliness landscaping very poor condition
- Could be kept better
- Often <u>looks</u> poorly maintained
- Too much dog poop!
- More picnic tables, more playground, flowers
- Good location, nice landscape old equipment
- Better restrooms
- No bathroom
- Need shade trees & picnic tables
- Comfort facilities?
- Needs bathroom badly
- Needs to be kept up
- Needs prevalent
- Needs more landscaping
- Doesn't seem very clean
- Nothing there!

- This park is not well maintained
- Needs bathrooms
- Needs bathrooms
- More/better playground equipment, basketball hoop, grass cut more often
- Ugly & unkempt
- Needs good restrooms
- Nothing to do, dog poop, lack of maintenance
- Needs trees & greener grass
- Boring
- Too hard to get walkers & wheelchairs

Q-9c (Burkhart Creek Trail)

- Is this in the new subdivision on S. Main?
- Doesn't go very far
- Never heard of this one
- Where is it?
- Don't know where that is
- Never been
- Nice trail in daytime
- Where?
- Needs cleanup
- Where is it?
- ??

Q-9d (Century Park)

- Need to keep green more landscaping
- Consider landscaping
- Don't keep grass watered in summer
- Safety concerns
- Cleanliness of playground equip.
- Needs restrooms
- Limited landscaping good to see improvements
- Poor maintenance, lots of drugs
- The playground is not very clean
- At least this park is used, 1 of 2 nicest parks in town
- Need another covered area tables
- Safety is a huge issue have found drug paraphernalia where small children play
- Unsafe drug dealers!!
- Too much drug traffic
- Like the fenced playground, too much litter, nice mature trees for shade
- Nice for children & family
- Cleanliness poor quality
- Rough part of town, better upkeep
- Safety
- Kind of crowded, but mostly OK
- Nice play area
- Bathrooms?
- Great park, a fountain would be good here
- Needs upgrades & updates. Considering its size & location it should be a lot better.
- Work is being done to improve courts
- Where?

- Glad to "finally" have tennis courts repaired & cleaned
- Needs to be kept up
- Children enjoy the playground
- Used to be nice, now run down
- Lots of things to do, sometimes worry about people who are there

Q-9e (Christopher Columbus Park)

- We thought this was a private park
- Maintenance of water faucet
- Lots of teenage drug activity
- Old
- Needs patrolling graffiti, dirty limited maintenance
- The only time it has been painted was 6 yrs ago when the neighborhood painted it no bathrooms. The hills make it hard to keep an eye on the kids.
- Cats use gravel as a litter box, no toilets
- Don't know where this park is
- Where is it?
- Playground safety due to drug usage at park
- Need to get rid of bees in playground
- Cleanliness poor quality
- Water the grass
- Old equipment no bathrooms
- No bathroom, very windy
- Where?
- Don't always feel safe if by myself
- Great kids' park for people who live in area
- Needs new equipment

Q-9f (City Hall)

- Need new jail facilities, less engineers on payroll
- City Hall has a park?
- Is this a park?
- Building outdated, too small, no room
- I didn't know there was a park there
- Upgrades are nice, bathrooms great
- Need play equip and get rid of nutrias
- What park?
- City Hall Park?
- Where is this?
- A park?
- Nice park at Christmas time

Q-9g (Eagle Scout Trail)

- Never heard of it in 22 years here
- Needs to connect to other trails
- Two feet of grass do not make a park
- Where is it?
- Don't know where this is
- Never been
- Where?
- Gills Landing?

• ??

Q-9h (Gills Landing)

- Unsafe area
- Open a swimming area
- Don't always feel safe
- More riverfront beach & access
- Good place to launch a boat
- Nice improvements!
- Overcrowded, drugs
- More cleanup is needed
- More sandy beach
- <u>Boat</u> landing people play in water. Good effort, but not finished paved to negotiate driving through cement curbs!
- Much better than before
- Only good during day; unsafe
- Patrol for out of control dealers, clean carcasses out of water
- Getting nicer
- No benches
- Nasty water
- Looks dirty, dirty people there
- Often <u>looks</u> poorly maintained
- Very nice
- It's brand new & <u>unused</u>
- Needs to have more kids toys & bathrooms open 24 hours all year long
- No landscaping or walkways
- Needs to be kept up
- Very nice
- It can be kind of a creepy place
- Safety is a factor
- Needs better restrooms
- New picnic tables; mark trail entrance
- Wooded area sough of parking area needs better maintained walks would make great resource!
- Landscaping
- Trails unmarked length, maintenance what are official trails or on private property, litter on trails benches by river
- Use to dump RV sewage \$3.00
- Bad unsafe @ times

Q-9i (Gills Landing Campground)

- Nice improvement
- More police presence needed
- Much better than before
- Too new to evaluate step in right direction
- Need to fill new construction with trees
- Looks very nice
- Often looks poorly maintained
- Would never come here scary!
- Looks good from what I've seen
- Needs bathrooms open 24 hrs & all year long
- Where?

- Needs to be kept up
- Great
- Nice campground; however, homeless folks have been known to live in the wooded area
- Landscaping
- Glad parking lot paved
- Needs non-snobby host
- Scary

Q-9j (Had Irvine Park)

- Needs development & better access
- Did not know that was a park
- Don't know where this is
- Where?
- It will be good when finished

Q-9k (Jaycee Park)

- Not well maintained
- Good dog-pooping park
- Is this at the old JC building, if so does not qualify as a park
- What park?
- Undeveloped
- Safety issues, drug buying & syringes found by our grand kids & daughter
- Where?
- Needs bathrooms & needs landscaping
- Needs to be kept up
- That's a park?
- Park will be nice, being developed
- Small
- Sell this one
- Don't use much
- Cleaner bathrooms & more benches
- Where? Near Girls & Boys Club not a park

Q-9I (Library Park)

- Grass needs spraying for weeds
- Seems nice for people waiting for rides
- Relaxing
- Clean, well landscaped, safe
- A park at the library? Didn't know
- This space of green grass doesn't qualify as a park & it's just landscaping for a building
- Need more benches accessible for readers
- Nice area for lunch, not much else
- What park?
- Often looks poorly maintained
- Well maintained by city
- Nice place to sit outside and read
- Has really nice landscaping a kid's atmosphere, picnic table
- Nice place to sit and rest while walking

Q-9m (Mural Park)

- Needs more watering mural repair
- What is this, other than painting on wall?
- Just okay
- Never see any activity there, just an empty space
- Needs bush pruning
- Nice place to sit
- City needs public restrooms as well as Ralston Park
- Safety and too dark
- Not that pleasant of an area lack of trees, grass, shrubs
- Very dirty & people feel unsafe
- Enjoy murals
- Nice place in middle of town
- No attraction, consider a coffee kiosk
- On Main St? Nice concept
- This would be a perfect downtown park with a glass cover to protect users who would prefer lunch in the park for most of the year.
- Nice to look @, just don't find reasons to sit there, grass would be great
- Litter
- Should clean up more often
- It's a big flashy!

Q-9n (Pioneer Cemetery Park)

- Protection from vandalism
- Not well maintained (volunteers maintain)
- Looks pretty run down
- Don't consider this a park
- This is a cemetery. Who would call it a park?
- Needs more flowers & repair of head stones
- Didn't realize it was a park go walking about 1-2 times/week
- Looks a lot better
- Mowers not careful hit stones
- Benches would be nice, improve landscaping
- Unkempt
- This is a cemetery, not a park
- Needs work
- Don't go to that park

Q-90 (Pioneer School Park)

- Is this just the ball fields?
- When did we start calling school grounds parks?
- Not a lot to do for kids
- Bathrooms not available when school not in session
- Where?
- More lighting
- This is a school asking for vandalism?
- It's nice, trail could be upgraded some

Q-9p (Ralston Square Park)

• Best in town

- Would like to see the ducks back!
- Great concerts & holiday events
- Dirty
- Very nice park!
- Questionable folks hanging around
- Nice job hope we can expand
- Unsafe
- Drugs a problem
- Nice place kept beautiful
- Nice park but safety is an issue. Get out the bums.
- This would be a good place to hold children's activities
- Unsafe
- Would like permanent bathroom facilities
- Looking good & well maintained
- Need play equip and get rid of nutrias
- Nice area for lunch, shade from mature trees & canal area for playing around.
- Love music, restrooms not good
- Improvements are great!
- Very pretty, but doesn't get much used/not for kids
- More activities
- Where?
- Great cleanup love new bathrooms & rose beds
- Looks better
- Restrooms inadequate love swing
- Water system needs attention
- Concern safety;, people in park after dark, litter in stream/park very clean though
- Go to music & art in park
- Too many bums
- Keep the druggies out good park location, needs swings
- That's a beautiful park
- Miss the ducks for kids to feed
- Needs to have better maintenance

Q-9q (River Park)

- Cleaner facility for food prep.
- Allowing grass to dry up & non-utilization of a beautiful area. <u>Unsafe</u>
- Each time we have been there, poorly maintained
- Update facilities & equipment
- Update facilities
- Not inviting
- Landscaping & safety
- Restroom facilities are poor
- Nice location/facilities need updating
- Don't always feel safe
- Restrooms bad!!!
- Needs better maintenance, nice area
- Too many uneven areas in grass. Unsavory people bothering people.
- Camp host thinks he owns our back yard!
- Needs more water
- Landscaping & safety
- Unsafe
- Well kept, fun for kids, lots of room
- More bathrooms

- Good place for children to play
- Play area needs to be mowed, too!
- Don't like that the playground is enclosed
- Unsafe; only open during the day
- Nice fenced play area & paths to bike or walk on to Gills Landing. Needs a bit better maintenance.
- Need volunteers such as elderly & disabled to keep eye on addicts & alcohol
- I don't feel safe in this park alone
- Restrooms not good
- Often looks poorly maintained
- Not clean water the grass
- Has gone downhill! Bums sleeping area
- Landscaping/mowing
- Needs to be kept up better
- New stuff there
- Needs facilities upgrade
- Needs to be kept up better
- Good
- Can be a creepy place, but is a nice place to fun!
- Run down
- This needs a lot of attention for safety
- Too many transients
- Don't always feel safe if by myself
- Overall good, attractive park
- The playground grass can be 4-5' tall
- Litter, parking lots have big potholes, poorly lit, needs more landscaping, equipment
- Updated facilities & restrooms
- Use for lunches & playground
- A net ball stop for the outfield on the softball diamond
- Vagrants/homeless
- Too many bums
- Very dirty, not maintained
- Needs greener grass
- Bad area
- Gravel too hard to get walkers & wheelchairs

Q-9r (Santiam Riverfront)

- Never heard of park. Is this just riverfront in general?
- More upkeep needed & more trail
- Update facilities
- Better access to the water, better trails
- Where does the city keep this up?
- Graffiti!!
- Public fishing access needed
- Didn't know it was even developed
- Is this different than River Park?
- Very pretty
- Needs work
- Accessibility is main issue

Q-9s (Santiam Travel Station)

• Beautiful restoration!! Very rarely used.

- Very attractive from outside
- Destination/meeting rooms
- Never been inside looks good on outside
- Nice addition now do feed store!
- Landscaping for a building, not a park
- Not always available nothing here
- Really <u>not</u> a good meeting site
- Not much there for kids
- What a waste of money!
- Landscape some
- This is a park?
- Where is the park?
- Landscape looks good
- Nice area, but too expensive to rent
- Good
- Not a park (very snobby people), nothing to do

Q-9t (Santiam School Park)

- The playground?
- No restrooms
- Need skate park!!
- Improve field area more seats better parking add picnic area
- When did we start calling school grounds parks?
- Needs landscaping
- Only a field, no maintenance
- Don't use this one

Q-9u (Weldwood Park)

- Consider landscaping
- Looks nice
- Needs improved maintenance organize use more
- Could use more children's activities
- I wish it had more toys
- This seems to be used by the sport groups a lot
- Ball field maintenance is poor
- Great for baseball, not a whole lot for kids other than small play structure. No mature trees for shade
- A shade structure
- Our baseball parks should be good as out-of-town folks use those alot!
- Where?'
- Needs ground work
- Park seems to be kept up quite well
- This sports field is embarrassing for Lebanon, in poor condition
- Great for kids' sports
- Gravel too hard to get walkers & wheelchairs

Q-12 If you think the Lebanon region or the City of Lebanon need additional parks, please indicate what kind of parks and the type of facilities you would like to see.

Code 0 (other)

- Newer playgrounds, nicer areas, clean, update the parks we have
- I think some of the parks we have in our city can be IMPROVED rather than making new ones, however, our outlying areas need MORE community type. Facilities restrooms, multi-function community-based.
- A family park with play sets, bathrooms, swings, baseball park, and an open field
- I would like to see a park with canoeing access & great picnicking facilities.
- As the city of Lebanon expands, additional areas are necessary for parks where new housing developments are built.
- Many of the listed parks aren't what we would consider parks. They're tiny or unused. We need to improve existing parks!
- Parks that provide facilities for all age groups
- There is a definite need for a skateboard park. They are ruining tables in Ralston Park and using areas they shouldn't. They definitely use downtown streets in spite of signs.
- Indoor & outdoor i.e. volleyball, basketball in the winter, year round access
- Bicycle & motorcycle parks
- It would be really good to have a well-maintained, marked soccer field (with goals) that is open to the public.
- The region needs a frisbee golf park
- Family parks, fountains, wading pools, skate park, sports complex
- At least basic parks for the new growth. <u>Activity parks</u> to keep young people busy & in shape.
- If parks are distributed based on demographics & the urban growth boundary I am pleased.
- Disc golf
- Multi-function community-based
- Outdoor pool
- More public fishing docks would be nice.
- Water parks, community center. I like Corvallis's & Albany's Parks & Rec. They offer classes, sports, etc.
- I would like to see a park with canoeing access & great picnicking facilities.
- We need a park with a fountain the kids can play in!
- More activity based, picnic, covered areas, playgrounds, & skate park
- Family picnic areas & camping
- An "activities center" park to hold classes at for children
- Activity parks (sports)
- We need one very large park with jogging trail, shaded benches. 4 or 5 small parks around town for kids/skateboards.
- City needs parks similar to Waterloo Park for picnics & barbecues
- What is needed is volunteers to organize games, picnics, sack lunch outings for children and elderly, nature walks, exercise, safety, to watch undesirables.
- With the type of housing construction being allowed in the city there needs to be places for kids and families to go to stretch out.
- More camping areas
- Clean & protected for safety, RV parks with full hookups, picnic areas
- Community parks with new swimming pool
- Parks and activities for youth 8-16, to keep them off of the streets
- Sports facilities, other than the high school or grade schools
- We have a big list of parks; instead of adding look at the parks on a map. Are they dispersed somewhat equally throughout Lebanon. Maybe improving what we have and

maintain them. When we did use parks they were not being maintained because of budget reasons.

- The City of Lebanon needs culture and something to make it not look so dirty. They need culture like Corvallis.
- Activity parks
- More trees for shade
- More camping parks would be nice! Provide fishing, biking, walking trails would bring more people to Lebanon!
- Facilities that accommodate toddler age & bigger kids @ same location
- Columbus Park is a good park has playground, baseball & basketball. Similar parks in other neighborhoods would be nice.
- Ponds w/swans, beauty, play equipment, music, bluegrass festivities, BBQs, jogging paved trails, easy access, pretty.
- More sports
- I'd like to see the old middle school campus used as the main city park & have a stage to use for concerts.
- Real bathrooms would be great, but port-a-potties are better than nothing.
- Disc golf park
- Better family parks one that serves all ages
- A safe place for people to experience wildlife habitat as well as a place to gather with family and be out of doors.
- Tennis courts
- Stayton is a beautiful town about our size. I would like to see a park-recreation center such as they have.
- Larger family area facilities for large groups
- Covered areas
- Musical concert facilities
- I would like to see a spacious park, perhaps by the river
- One large park with different areas for activities; ex: fishing, picnic, sports, dog area, playground, garden area, walking paths, bike trails
- Skate parks, water parks, more bathrooms in parks, more tress & shade
- Some cross between Century & Ralston
- Facilities to acquire sports equipment
- One that has an activity center with things for kids to do & a skateboard park
- At this time we would enjoy toddler use parks for our children and Kayak/canoe parks
- Community center, picnic areas, special events facilities
- Developed for classes and activities indoors, social gathering 50+
- I think parks are very important for good safe places for kids to play, explore, to have BBQs, to enjoy the out-of-doors in a safe environment.

Code 1 (River access)

- River access with trails, fishing areas, and family areas (open spaces)
- More river/Cheadle Lake development would be awesome could be regional draw adding economic benefits to Lebanon area merchants
- Something by the river over by River Rd with water access & good playground & walk trail
- A river path like Alton Baker would be a big plus
- When planning new developments, there should be a small park area within 6 blocks of a home.

Code 2 (pedestrian/bike paths – paved)

- Acquire Cheadle Lake and enough surrounding property to use the lake. More river & creek frontage. More trails of all kinds.
- More walking trails around water areas, park w/volleyball nets (like N. Albany Park), newer play equipment for kids ages 2-10, and dog friendly park.
- Bike and walking lanes
- Nature walkways handicap access
- Bike paths
- Something by the river over by River Rd with water access & good playground & walk trail
- More bike trails
- Paved bike/walking trails
- More neighborhood parks at the edges of town connected by paved trails would be great. Also interested in water trail w/put in & take out for canoes/kayaks
- We need one very large park with jogging trail, shaded trees
- Walking paths
- Walk or bike trails
- Long bike trails & paths
- Bike trails
- Somewhere that the kids can go and ride bikes or skateboards without feeling in danger
- Lebanon needs a "system" of parks allowing for bicycling between
- More camping parks would be nice! Provide fishing, biking, walking trails would bring more people to Lebanon!
- Community parks, biking/jogging trails & childrens' play area
- Would like trails w/exercise stations
- Jogging paved trails, easy access, pretty
- Connected to waterways undeveloped
- BMX, biking trails
- I don't Lebanon needs more parks. I think what they need are more bike lanes, and not the kind that takes up part of the street, but are a path of their own.
- Walk path (blacktop), bike trails
- One large park with different areas for activities; ex: fishing, picnic, sports, dog area, playground, garden area, walking paths, bike trails
- Walking trails marked
- Larger park with longer trails
- Walk trails
- Paved trails

Code 3 (hiking/nature trails – unpaved)

- Acquire Cheadle Lake and enough surrounding property to use the lake. More river & creek frontage. More trails of all kinds.
- More walking trails around water areas, park w/volleyball nets (like N. Albany Park), newer play equipment for kids ages 2-10, and dog friendly park.
- Walking trails for all skill levels
- More trails
- What is needed is volunteers to organize games, picnics, sack lunch outings for children and elderly, nature walks, exercise, safety, to watch undesirables

Code 4 (Cheadle Lake)

- Acquire Cheadle Lake and enough surrounding property to use the lake. More river & creek frontage. More trails of all kinds.
- More river/Cheadle Lake development would be awesome could be regional draw adding economic benefits to Lebanon area merchants. First need better maintenance of existing parks & development of Cheadle Lake.
- Get a developer to come in and help with the Cheadle Lake site.

Code 5 (information – signage)

• It would be really good to have a well-maintained, marked soccer field (with goals) that is open to the public.

Code 6 (playground equipment)

- Newer play equipment for kids ages 2-10, and dog friendly parks
- Better playground equip for kids
- Bigger play structures have it be a secure area around the kids
- Ponds w/swans, beauty, play equipment, music, bluegrass festivities, BBQs, jogging paved trails, easy access, pretty.
- Playground for kids

Code 7 (ADA access)

- Easy access for seniors & disabled.
- Nature walkways handicap access

Code 8 (dog parks)

- Dog friendly parks
- Dog parks
- Dog (off leash) parks
- Dog parks 1 acre +
- Wading pools, dog parks, tennis courts, volleyball courts, skateboard parks, community gardening parks, new jungle gym toys
- Off-leash dog park (fenced). How about Jaycee Park?
- Dog park
- One large park with different areas for activities; ex: fishing, picnic, sports, dog area, playground, garden area, walking paths, bike trails
- A leashless dog park would be wonderful!
- Dog park (off-leash area)

Code 9 (skate parks)

- There is a definite need for a skateboard park. They are ruining tables in Ralston Park and using areas they shouldn't. They definitely use downtown streets in spite of signs.
- Skate park
- The city needs a skate park
- Skate park
- Skating & skateboarding is needed badly. Our older kids need to have a place to go to do this that is safe and free to use. They shouldn't have to use a parking lot where there's traffic and other hazards.
- Skate park, skate park, skate park

- Skate park
- Skate park
- A skate park is needed for the 7-16 age group
- Skate park for kids
- The kids need a skate park!
- Playground & skate park
- Skate/BMX parks
- Skateboard park
- 4 or 5 small parks around town for kids/skateboarders
- Skateboard & BMX trax
- Skate park
- A skate park is greatly needed for our community.
- Somewhere that the kids can go and ride bikes or skateboards without feeling in danger.
- BMX/skateboard parks
- Skate park for the skaters, that way they're not getting in trouble by cops for skating, and they need a safe, car-free place to skate.
- Wading pools, dog parks, tennis courts, volleyball courts, skateboard parks, community gardening parks, new jungle gym toys
- Skateboard park
- Skateboarding
- Skateboard park
- Skate park
- We need a skate park
- We need a skate park for the kids
- Skate parks, water parks, more bathrooms in parks, more tress & shade
- Skateboard park
- Skate & bike park
- Something like a skate park for skateboarders
- One that has an activity center with things for kids to do & a skateboard park
- Skate park
- Skate park
- Skateboard park
- Skate park

Code 10 (basketball courts)

- Kid parks basketball softball
- Indoor & outdoor i.e. volleyball, basketball in the winter, year round access
- A family park with play sets, bathrooms, swings, baseball park, and an open field
- Basketball courts
- Columbus Park is a good park has playground, baseball & basketball. Similar parks in other neighborhoods would be nice.
- Neighborhood parks with playgrounds & basketball courts
- More tennis courts and basketball courts

Code 11 (softball fields)

- Kid parks basketball softball
- Community parks with fast pitch softball & new swimming pool

Code 12 (soccer fields)

- It would be really good to have a well-maintained, marked soccer field (with goals) that is open to the public.
- Soccer
- Provide multi-use areas for soccer, frisbee, football (aka team sports)

Code 13 (open space)

- Open space parks
- More river frontage
- River access with trails, fishing areas, and family areas (open spaces)
- More opportunities and places for the community to meet and interact
- General use parks where larger picnic areas are available
- A family park with play sets, bathrooms, swings, baseball park, and an open field
- Family picnic areas & camping
- Need a park for families on N. end of town
- Open spaces, lots of shade trees
- A safe place for people to experience wildlife habitat as well as a place to gather with family and be out of doors.
- Safe and modern. Open and good location

Code 14 (volleyball)

- Indoor & outdoor i.e. volleyball, basketball in the winter, year round access
- More walking trails around water areas, park w/volleyball nets (like N. Albany Park), newer play equipment for kids ages 2-10, and dog friendly park.
- Money would need to go for park programs. I don't think adding it to taxes is the answer. There needs to be a different way.
- Wading pools, dog parks, tennis courts, volleyball courts, skateboard parks, community gardening parks, new jungle gym toys
- Volleyball

Code 15 (bathrooms)

- Restrooms, sports facilities appropriate to location
- Restrooms
- Skate parks, water parks, more bathrooms in parks, more tress & shade

Code 16 (existing parks)

- No more parks, just update & take care of the ones we have already!
- Maybe it's not additional parks, but a better awareness of existing parks and what is offered in each.
- There is no reason to spend money on new parks, just update and make use of what is already there. Thanks.
- Maintain existing parks
- Our city has parks just not adequately maintained
- I'd like to see the parks already there utilized adapted to needs
- We don't need additional parks. The ones we have need to be improved. Drive by almost any park in the summer and there are very few people there except at Century Park & parks that have organized games.
- Consolidation of smaller parks into larger & better maintained facility. Multi-purpose makes better sense to me

- First need is better maintenance of existing parks & development of Cheadle Lake.
- I think we need to take care of and improve the several parks we have.
- Why would we need more when the ones I do know are seldom used? Only occasionally are they used.
- Why not work w/school system? Save \$ and improve baseball diamond across from old LMS and how about those yucky bathrooms @ LHS!
- Can't take care of the ones they have now.
- Needs to keep up and improve the parks they have!
- They should make people more aware of existing parks & take better care of them.
- They're empty 90% of the time as it is & underutilized
- They need to improve what they have!
- Just clean up the ones they have, maybe ask for neighborhood help & adopt-a-park with city help program

Q-14 Would you be willing to pay more for new parks, open space, facilities, and recreation programs? It depends explain....

- Kids parks basketball softball, open space parks, more river frontage
- Year round access
- 1st we need a new library
- Developers should be requested in larger parcels & new home areas to set aside appropriate parcels.
- It depends on the improvements. I think River Park needs updated equipment and better landscaping in the play area also again feel we need a skating/skateboard park.
- At present I live outside city limits, but adjacent to boundary
- No fees for use of facility, but maybe the activity. Sm inc in taxes okay.
- Cheadle Lake improvements!
- Developers should be required in larger parcels & new home areas to set aside appropriate portions.
- If I had money to give I would
- We will supp-ort programs for physical activity and camping for adults & children keep busy with activities exercise, concerts positive happenings
- We need a community "drive" to take more pride in our parks & make them into family friendly spaces more flowers, landscaping, trails, classes, etc. Without a good volunteer base to "drive" this project I would not want to put \$ into it. Gov't cannot make these things happen the people have to decide it's important.
- On the recreation programs
- On what the money is used for & how it is collected
- If a multi-purpose (skateboard/BMX) area is incorporated with existing or new parks
- Only for parks @ edge of town, connecting trails, water trail w/put-ins & take-outs
- For a good idea, yes! For some lame political idea, no!
- Where the money comes from
- I don't have any kids or relatives that skateboard, but I see kids trying to skateboard on streets, at library, etc. They need a place to go to be safe! Also, it makes our town look like we don't care about our youth.
- Property taxes are already crazy high
- New pool & fast pitch softball parks
- Ralston Park needs to be watched more for drug users
- I get tired of something new in a park being trashed by teens. Maybe a person should be on patrol at all times.
- I like to rent local parks for family activities such as b-day parties, BBQs

- If it would benefit the youth in this community, and be user friendly for the community.
- What park & why?
- I am working to pay for maintenance of existing parks
- More info
- If the people of Lebanon are part of the decision process
- How much and for what
- Depends on what choices they would give the public
- Only for off-leash dog park, paved bicycle paths or unpaved trails
- There should be community meetings for input and decision-making
- Some programs, i.e. adult exercise programs
- How much and types of changes & renovations
- I would like to see upgrading of some existing parks and would help pay. Need to keep parks free for low income, etc.
- Where the \$ was directed & who was directing. LHS School Board . . . year after year
- As parks are no NO! More bathrooms, water & shade
- Probably not a tax levy. The school levy "tapped me out" and I'm unwilling to pay more, unless it does not add too much to my tax bill.
- Lebanon would be wise to spend funds in other areas that Lebanon could really use
- I would want to know where the money was going towards first.
- Depends on type of program & if I could help with \$ or thru volunteering
- On how financed and how much community input was sought and used
- No sports, no chic groups (boys girls parents club). Allow all in equally, disband big parents from dictating how and who.
- How payment would be made & how much

Q-14a If your answer in Q-14 was no, would you be more willing to give money if you were sure it would go to a specific project you wanted?

Yes, What projects would you support....

- Walking trails
- Soccer fields, community vegetable garden, organized youth activities
- New library, special events facility
- Trails, improved park facilities, river access
- Skate park & frisbee golf
- Most all improvements
- Kid-involved projects, projects for teens/young adults
- Making River Park and Gills Landing a true waterfront park
- Handicap access
- Skate park only
- Children's programs & community events
- If I knew it would go towards the park only
- Recreation or 3 more parks
- Mostly upgrade of existing parks
- Upkeep, safety
- Bike & hiking trails
- Skateboard park
- Large park, community activities center
- Full time volunteers to assist users, organize activities, for child safety
- Better setup for seniors & disabled
- It would have to be defined exactly

- Dog park
- River rafting and canoeing
- Recreation programs
- Projects for youth 8-16
- Low income medical assistance
- Bike trails
- Trails for walking & biking
- Any that came up if I have the fu
- Projects to beautify & bring culture
- Paved bike & skate trails
- Nature classes for kids
- Skateboard, basketball, library
- All, exp. Festivities/Sat market & music
- Skate parks, only skate parks
- Upgrade our streets
- Skateboard, biking
- Lebanon's taxes are high as it is. I would be interested in seeing how things are distributed.
- Music presentation concerts/classic
- Development of area by Strawberry Festiv
- Skate park
- Skate/Bike parks equipment
- More, attractive nature trails/dog parks
- Bike, walking trails
- Neighborhood programs
- More transportation to parks
- Skate park

It depends please explain....

- This city already has outrageous taxes on home owners
- We all as Lebanonese are already paying enough on city taxes. No rise on fees is necessary.
- Use the jail work crews more. Get volunteers. Get users to pick up first and after using. If people use parks they are the ones that should support them. That avoids spending money where it shouldn't be.
- Only if monies were used specifically for the projects & accounted for
- If 100% of my donation was used for projects, and not to pay someone for allocating the donations received.
- Willing to pay if they are taken care of. But from what I see, or don't see, makes difference. Lived here 6 yrs, know of 2 parks out of all listed.
- I would support a new skate park
- Perhaps a park & rec district similar to the swim pool district would be a possible means of funding
- If it was to improve the way of life for people in the community to get out and enjoy themselves it would be worth it
- I am on a fixed income and have enough trouble taking care of myself and my daughter.
- On needs direct to population influx, area & locations of new parks, types of parks available, space & cost of land, facilities needed & cost of provision and site cost of maintaining what we have now would be affected
- If it was focused on families and kids
- More info
- I don't feel the money being spent is really used to its fullest potential

- I do not support expanding the parks in any way at this time
- Restrooms need attention, no toilet paper in some
- I would if the money was used to put more play stuff in the parks for kids, little swimming pool
- I wouldn't ever support Lebanon's present downtown sidewalk and one-way streets projects. The money could have been spent in much more need areas.
- If the \$ was going to upgrade the current state of the parks
- They need more help caring for what they have
- Adopt-a-park to help city with work & costs
- I'm a low-income person
- We are over-taxed now. The monies that have already gone to parks went to shop yards our parks need maintenance & equipment to stay well maintained for public use without the high fees to the city's public people

Q-16 If you had \$100 to spend on parks in Lebanon, how would you divide it among the following categories? Other specify...

- Personnel
- Community activities
- City treasury should use existing funding from city tax for maintenance
- Skate park/Frisbee
- Youth interests boarding/skating/hockey
- Skate park
- Cheadle Lake
- Get rid of drug dealers in the parks & drunks
- Organized activities
- Renovation & "beautification" of the existing parks after prioritizing which ones to keep & which to close
- Skateboard BMX
- Go toward a skate park
- Dog park
- Skate park
- Skate/BMX park
- Skate park
- Add a facility that can be rented by families for parties & reunions.
- Put it in a savings accgt until it adds up to an amount that would do some good.
- Library
- Skate parks
- New toy equipment
- Off-leash dog park
- Dog park
- Adult programs
- Skate park
- Skate/bike park
- Skate park
- Restrooms & covered areas for picnics, etc
- Create craft class at night

Lebanon Parks Survey Back Page

- I feel it is very important to work out a way to use Ralston Park for serving the Strawberry Fair shortcake. After the parade the downtown is deserted and these are businesses who support the Fair. In that way, people could enjoy the park and the flower show. Those who are interested in the carnival can leavy any time. This year the shortcake was "free" with a \$5 parking fee! This is not fair and I'm sure a few people who would like to eat downtown wouldn't hurt the carnival business that much.
- Thank you. Do what you can. It all helps. Help the kids first.
- There is very little community pride in the people under 25 yrs old. If there was a way to tap into that resource it would be a great asset to this area.
- We need skate parks w/bicycle friendly access parks. Like Corvallis. Skate Park -
- We & our families & friends love visiting our local parks! Absolutely loved having the ducks at Ralston Square Park! The "Duck X-ing" sign was a nice touch. Would like to see the ducks back there, & more protected from people who chase/try to catch/abuse them! There should be stiff fines for people who have hit ducks with their vehicles! We like our wildlife! The majority of town does, too!
- A well-maintained soccer field would be great, even with a small user fee/membership fee. Community activities, esp. for youth and kids, should be planned and publicized. Hands-on classes, intramurals, exercise groups, volunteer opportunities, and other activities would be wonderful for kids after school and during the summer. More bike trails around Lebanon would make it much safer there are many bikers in Lebanon who have to ride in traffic to get around. Bike trails, bike lanes, and general biker- and pedestrian-friendly infrastructure is needed. Many parks and park activities/facilities are not well publicized. You should provide park maps & activity fliers, encourage public events & speakers to be held in parks, and mark them well with clear signs in (and directing to) the parks. A community vegetable garden and "extra produce" trading center tended by volunteers would allow low-income people to take home free food and create a space for people without room (apartment dwellers) to grow their own.
- I found from my answers that we have very little knowledge or use of Lebanon parks. Maybe a photo contest, bike tour, history ride, or something similar could introduce more people to the parks.
- I think to advertise where parks are located would be helpful. Also which parks have boating, biking, natural trails, picnic areas, fishing, etc. Also which parks charge for services, which are free.
- We are fortunate to have county parks nearby and I feel that the park situation within the city is adequate.
- I have four daughters who would benefit from a parks and rec sports facility. The Boys and Girls Club is fine, but having to buy a membership just to play a sport irritates me when we have NO need for a membership. If Lebanon offered a parks and rec sports opportunity, that would be a nice alternative.
- Our family used the parks in Lebanon frequently, I'd like clean, beautiful parks to take my grandchildren & trails to walk with my husband & dog to stay healthy! Thanks for asking.
- I think Lebanon is a great community, but feel we need more places for our children to go play. I feel we need more things for the teenagers to be involved in so they stay out of trouble, a place to go and hang out that is safe.
- The City of Lebanon is getting better at maintaining the parks we have. I think they should keep focusing on upgrading these facilities before looking to expand.
- We lived in Springfield from 1981 thru 2000. One of the big reasons was their park & recreation system that our children and entire family enjoyed on a regular basis, especially the swim club. I'm only familiar with 2 parks in Lebanon, but intend to rectify that right away. Parks are extremely important as areas other than streets for

young people. But it's also extremely important for the parks to be monitored so they don't become havens for drug dealers and child molesters!!! Unsafe parks can do more harm to a neighborhood than good.

- Park program similar to Albany keeping kids off streets, exercising, having fun. Boys/Girls Club does not address needs of older youths. More organized & publicized activities for all ages. Interest the community in using the parks.
- Century Park needs to be restored very badly. River Park and Gills Landing could be much more popular of river access was improved and if River Park was kept looking better and better maintained. Community events like 3 on 3 basketball or softball tournaments could spur local interest in parks.
- Lebanon needs a skate park!!
- Well-formed survey!! I think that the parks in the city are good, but need more maintenance & small improvements to be more attractive & user-friendly. Our community would benefit from a rec center to coordinate activities, sports fields, events, etc. I would LOVE to see a grant to rebuild the feed store behind the train station & have room for activities & programs build downtown! Another logical choice to me is the old Jaycee bldg by B & G Club merge those 2 locations all adjacent to Century Park. Our family feels that the ball fields & courts should be better maintained for year-round appeal & use, rather than the sports season. Academy Square/Santiam can be developed in an attractive, multi-purpose area for our community. Adopt-a-Park for civic groups (F-troop rocks!). Remember community. Thanks for asking!
- I believe our money could be better spent maintaining or possibly improving existing parks. I don't think activities that only a small group (skateboarding, bmx) would benefit from should be paid for by the majority. These things should be privately funded. Parks should be family friendly, not divided by age groups or financial backgrounds. Our tax money would be better spent on making us safe (police) and maintaining better what we do have.
- Thank you for sending this to me. I've been thinking of volunteering; the Parks Dept. would be a good one.
- Parks here in Lebanon are somewhat clean, but I don't feel safe taking my grandchildren to the park by myself due to the drug use & alcohol in the parks.
- Lebanon is, or was, a great place to grow up in. However, as I look back and now live in a community which values parks, bike paths, dog parks, native plant demonstrations, etc., I feel that the city of Lebanon could use and benefit from having more of a focus on parks and green spaces. It would be wonderful to see the "new" downtown (Main St.) refreshed with Raywood Ash trees or planter boxes or just a fresh coat of paint. The businesses coming into Lebanon can afford to help with the upgrades and should, for they are responsible for all those now-empty store fronts; yes, this is Wal-Mart I am noting. I love this small town & I will be visiting for years to come. Please give me a place to bring my kids that I can be proud of.
- In our increasingly "privatized" culture fraught with inactive individuals, we need leadership from the city to maintain safe and adequate parks with activities that encourage folks to come out of their houses to interact with other people and rebuild a sense of community in Lebanon. Having 1 town festival a year isn't enough to give our town an identity as the "town that friendliness built." If we are not careful, we will soon be holding all of our community events in the Super Wal-Mart because we fear what the rest of our town has become.
- I was unaware there were so many "park" areas in Lebanon. Development of existing parks seems to be a good idea along w/promoting existing areas.
- Lebanon needs to support education and pay teachers more, not add more parks that are not used.
- I want to stress the need for a skate park. The skateboarders wander the streets looking for a place to skate together. They are getting in trouble by the police for skating in public places. For the most part, the "skater" kids are good kids; they need a place to skate without getting into trouble. I have seen smaller towns build wonderful skating

and biking ramps and parks, and I wonder why Lebanon doesn't. We should want our younger citizens to be occupied in a healthy, athletic hobby. Instead we have them wandering the streets looking for something to keep them busy and entertained, being stopped by the police. Isn't it a fact that kids involved in athletics have a lesser chance of being involved in drugs and crime? What is Lebanon waiting for? More drug use? More crime? That is what we can't afford! A skate park we can afford.

- Improved parks would be great. City league sports, programs for kids < 5 yrs, summer programs, etc. We need a parks program.
- I like the parks for chilling with my family, walks. Maintain trails! (machete.) I've even done it myself. Bike trails are cool, too. I like Waterloo, but River Park & Gills Landing are improving. Spread upriver? Don't spend lots of \$\$ though. Thanks!
- This was very difficult to fill out. We felt we had inadequate info to do a good job. Before anything is done, a good study with information on what is now available through churches, schools, private funding. We know, to, that this city has not funded such recreation as an outdoor pool – used to have! They used to take care of the parks better, but as budgets were voted down, funds, of course, not available. As seniors, we especially see the need for paved, handicapped available walking areas and camping facilities for friends & family out of and in state. A good working sewer dump is important for all to ensure health & safety – we have seen well-planned skate parks lighted (to keep kids busy) in other cities – would like to see here. Be sure & survey churches (all) and schools so no overlapping services are planned. Thank you!
- The only "trails" I know of are either "lame" or feel unsafe. I don't know the names of many of the parks I've explored, but what I've found has generally been poorly maintained, unattractive, and pedestrian in nature. Where is the creativity, the community pride? Where are the flower beds, the roses, the paths? I go into Corvallis or Albany with my kids or out to Waterloo because of the lack of imagination, lack of adequate play equipment here. Even the elementary school in our neighborhood (Riverview) which is brand new, has nowhere for parents to sit and watch their children no shade no attractive flower beds near the playground no "paths" and no play equipment suited to the preschool crowd. Go look at Wildcat Park in Corvallis it is part of a school see how interesting and creative the play structure & equipment are. Also Avery Park we have nothing on that scale with paths & picnic areas & play equipment!
- There isn't any play equipment for 15 month olds to 3 year olds. It is sad that I travel with my 18 month old daughter to Albany so that she can play in a park.
- Our sen who recently moved to Eugene commented that he enjoyed the running, biking trails available in that community.
- I think we have plenty of city parks. They just need some sprucing up and I'd like to feel safe about letting my children play in them. Playground equipment should be adequate and the grounds clean. Nature trails would be great! River Park could be a nice park if the drunks didn't live there. When things are kept in good shape and feel safe people feel good and will use them more often. Lebanon is growing and we should be proud of our area, not embarrassed.
- Appears to be too much gang and/or drug activity most families don't want their kids exposed to elements who frequent parks. Too many older unsupervised teens for family enjoyment
- The parks in this area don't have a lot to offer so we typically go out of town to participate in our activities. If the parks were better maintained and had more to offer for youth activities and families we would be more willing to come to the parks in Lebanon instead of going out of town. Lebanon needs to have parks that are available for everyone to enjoy even if each group has 1-3 parks to choose from. The parks need to be safe and well maintained so parents don't stop taking their children there because we find drug paraphernalia and are worried what our children are getting into because of other people's carelessness. Thank you for asking me to participate in this survey.
- One of our main concerns is that the parks are unsafe for children and teenagers. Many of the parks have drug dealers and/or users. Many of the parks in Lebanon are tiny,

with nothing but a picnic bench. The parks need to have restrooms!! If I could add one new thing, it would be paths for runners and a park for skaters. Exercise is extremely important, and Lebanon doesn't seem to notice. They also don't appreciate kids. They're turning their parks into retirement homes. I plan on becoming a teacher and a parent soon. If things do not change here, I will definitely leave the area! It is not fit for children.

- Right now they are dirty and unkempt. Would like to see more trails along river would be nice
- I think it's too bad that I have to drive once a week to Corvallis or Eugene to enjoy their paved bike trails. Lebanon needs a similar system. During the summer I also have to drive to go to off-leash dog parks because none exist in the Lebanon area. I would be willing to pay a yearly fee to enjoy these parks closer to home.
- The majority of my time in city parks is limited to when I take my grandchildren. I do camp at Waterloo & that is a wonderful facility. If the city could come up with something like that it would be great. My understanding is that Gills Landing is headed that way. I would hope that River Park could be improved for campers/trailers/motorhomes
- I do not care for homeless families having to camp out in the parks for the safety of the children and their health. We need to do something for them. I feel that it should be a big issue to find homes for them. To me, we have 3 families without homes. Thee is a deaf/mute living on the streets and in parks with an 11 year old boy. Also, another woman was put on the streets & parks with a 3 year old, 5 year old, & a year old. What we need is shelter for them, not to upgrade or expand or add city parks. I've lived in a travel trailer 11 years due to the fact on my low income I cannot afford anything else. Thank you for listening
- I believe the police should pay more attention to the parks they know have drug and violence problems. I also believe the City of Lebanon should care for the smaller neighborhood parks as much as River, Gills, and Ralston.
- It would be nice to have hiking & biking trails in Lebanon and surrounding areas.
- I am very supportive of Rod Sell's Comprehensive Parks Master Plan. Especially of the proposed parks south of town and the proposed connecting trails. We always enjoyed the Corvallis system being able to walk or ride off the street to various parks around town. We are also very interested in a water trail w/multiple put-in points along the river for canoeing. The immediate short-term need, though, is for better maintenance of existing facilities regarding grass mowing, litter removal, play area maintenance, etc. I'm interested & excited to support these efforts with both my time & donations.
- The city does nothing for kids, exception tennis & basketball courts at Century. The other activities are Boys & Girls Club, and outside organizations or individuals, i.e. summer softball & baseball programs.
- Keep pets out of the parks or else have a marked area for them. It's bad enough to have to clean up after all the neighborhood cats and dogs, but when the city workers cannot work to do repairs etc. in our parks without stepping in the poop from these same dogs and cats then something needs to be done. Lebanon has a leash law but those dogs still have to poop and the owners don't want them using their yards so they take them for a walk past my yard or else to the park that is nearby. That is also why I don't use the parks more than I do. What happened to the leash and pooper scooper law? I'm tired of cleaning up after all the cats & dogs in my neighborhood. No I don't own a pet.
- I would want an idea developed by a non-politically influenced organization that would present various ideas to the public. Maybe an independent company that haws progressive thinking with fiscal responsibility. Thanks!
- I love parks where children and families go for picnics, to play sports, use playgrounds, walk river trails, etc. We need to organize a group of retired and disabled (but able to get around parks) volunteers to have a place where park users can check out balls, bats, horseshoes, etc. Also these volunteers can keep an eye open for vandalism, addicts and alcoholics, childrens' playgrounds (for anyone paying

unwanted attention to children, not related to them), also any illegal activity. I've seen gay men engaging in sexual acts along trails south of Gills Landing and in restrooms at the Landing and River park, also in Gills parked at the Landing and Park. There are plenty who would volunteer for 4 to 8 hrs per day, up to 3 days per week to cover from 19 am to 7 pm weekdays and 9 am to closing on Saturday and Sunday. This would only be for the parks such as River Park, Century Park, part-time at Booth Park where users go for sports, swimming, picnicking, hiking, biking, or to sit and enjoy warm summer days, and to use playgrounds. These volunteers would be available from April thru September and holidays. I know the city has people living at Gills Landing and River Park, but the only time you see them is early morning and at dusk when park closes. I have spoken to quite a few parents who will not allow their children (under 15 vrs old) to visit parks unless they can escort them. Volunteers at these parks would allow those children from 6 or 7 to 13 or 14 to participate in activities. The child would check with this person who would sign a card when the child enters the park, then again upon leaving so parents can see that child is being safely overseen, or at least they have someone to report any problems to. This way, no one could solicit for prostitution, be sexually inappropriate, use drug & alcohol, vandalize park, or kidnap a child. They can also notify authorities of such activities and have descriptions of people or license numbers.

- Take care of what we have. Improve on what we have. Add a skate park to an existing park such as Century or River Park. Work with LHS lots of people walk/run the H.S. trask & use the tennis courts so work w/school district & put in decent bathrooms @ the football field show some pride in our schools & community & our kids!
- The facilities that are being used by G.G. Club should pay user fees. If a facility is being scheduled for any group there should be a user fee charge. Any monies would go back into the park fund and any levies would have to be strictly defined and approved before monies could be spent.
- I use River Park every day to walk my dog. The park has been much improved in the 34 years I've been going there. The introduction of a park host was an excellent idea it is my understanding that this position was recently changed from a paid position to a volunteer basis. I think the park host at larger parks is too important to depend upon volunteer help.
- We need playground equipment so children can get exercise. The new housing developments are so dense there are no yards to romp in anymore; the yards don't have room for swing sets or badminton nets. I think developers should be required to provide a mini park for every 2 or 3 blocks of houses. The parks we have should be kept green and clean, in good repair and have ample ball playing areas, hoop courts, and great playground equipment. We need lots of picnic areas. I have to confess I didn't know half the places on your list existed. If trails are built I hope they will be in safe areas where people can walk without worrying about perverts lurking in the bushes.
- We like the parks. We would like them to be in better condition, more restrooms, and water fountains would make it a lot better
- It is currently depressing to go by the Lebanon parks they are rarely maintained at a level that is appropriate. I feel like I need to do a safety scan of the area to ensure my kids' safety before they can play. I would love to see jogging/walking trails put in Lebanon. My husband and I currently run on River Road and feel it is not the safest conditions a trail would be GREAT!
- We need a safe, secure, well-fenced dog park. It would attract people from adjacent community which should increase/support Lebanon businesses.
- Safety for all is the most important we do not use most parks or community services like evening walks because we do not feel safe with Lebanon being one of the towns with most predators
- Improve existing parks. Build skate park
- All parks need restrooms that are open and usable, dogs should not be allowed to poop everywhere, I have a dog and clean up after him, maybe there could be one dog park.

- Money & time could be much better spent on street repairs, sewer & water upgrades, schooling, & health care assistance to low income, or training for job assistance so that we don't need shelters for homeless to live in
- I enjoy walking in the parks & go to see all that happens there. I wouldn't want to see them closed due to inadequate funding and facilities.
- Open play structures are important to me so kids aren't climbing into them and destroying, burning, vandalizing them, i.e. Century Park in the bubble. Century Park: The sawdust and sandbox in fenced area are used as a litter box by local cats. Very dirty! The covered area thee needs a sink. Bathrooms are not kept up. I think city league sports activities would be great, i.e. Albany adult soccer, softball, basketball. I am a big fan of Millersburg Park in Albany. Open areas covered, simple, restrooms, tennis courts, B.Ball very nice. Very nice play structure Irvings. My favorite
- Know parks are important
- Better management! Really unhappy about the handling of the Rotary's efforts to improve Academy Square Park the "trees committee" kept changing direction and would not approve Rotary's plan even when changed to what the committee asked for at the prior meeting! Rotary finally got tired of the run around & withdrew its funding to improve this park. The city lost out on what could have been an ongoing (for 2 to 5 years) program to make this park into a beautiful welcome spot for people entering Lebanon on Main St. It appears that committee is s hindrance rather than a help to the city!
- We really need more biking/walking trails. Also make the parks more inviting so that they get more use maybe abandon a few small parks that get little use like Jaycee Park. I would like to see activities added to one park system so kids thru adults have places to enjoy life together. We need positive activities happening. Albany does a beautiful job on parks & red they would be someone to emulate.
- In general I feel they should all have restrooms if there is to be any picnic areas or playgrounds. Rules should be posted for parks. Also, hard surface paths for wheelchairs & strollers. Is there a map of the parks in the Lebanon area so the community knows where to find them?
- They don't look as good as the corporation yards on Oak Street.
- I feel very unsafe at River Park walking my dog. There are so many people drinking & yelling at me, but the other parks close to me have nowhere to walk my dog.
- I feel Lebanon needs something to make it more inviting, to provide better quality of life. Corvallis is an excellent example of a city with recreation parks like Bald Hill where you can hike on trails & exercise. Dog parks, leashed & unleashed, are important as well.
- Lebanon has the potential to have great parks! Maintain and improve what you already have. Build some nice paved trails so folks can take the kids for a bike ride and a picnic. These paths are also great for seniors and handicapped residents, because they are smooth and wheelchairs and walkers can go on them with ease. Don't forget security!
- Accessibility is difficult from all parts of the city to the multi-use areas. Living in both Eugene & Corvallis has shown that access to parks & natural spaces is the key to increase usage and community involvement in the parks systems. Most parks in Lebanon are small & not adequate for extracting one's self from the urban environment. The larger spaces are well used, but more accessibility could make them flourish with expanded paths & open spaces. Joining/expanding River Park to Riverview School, providing linking bike paths through downtown between parks would be the ultimate quick fix for the Lebanon Park System. Biking/walking in Lebanon is a hazardous exercise as there is limited shoulder or sidewalks available. There is limited neighborhood to neighborhood connections.
- Try to keep the bums out of the parks and away from the kids' areas. Get the kids to feel safer.
- Keep in mind while reading this that it is being written from my perspective, that of an independent, retired, well-educated female, military veteran who owns her home and

has no family or close friends in the area. In order to determine the "community's park needs" I need to know the city's definition of what a park is. Since receiving this questionnaire, it seems that my two dictionaries and I all differ from the City of Lebanon's apparent definition of a park. What population does the city want to include when developing a master plan for parks? If the planners want to serve seniors as well as others, the severe lack of transportation must be addressed (i.e., public buses, vans, lacking as well of the need for taxis and volunteer drivers). Flyers or equivalent describing each & every park need to be distributed. Have public input at council, etc. meetings held during the day – not evenings – when more people drive, or have phone in access at meetings held for viewing at public access t.v. channels.

- Booth park needs more for the kids. It's not being used at all. In all the times I drive by there is nobody there. River Park has really gone downhill a lot of homeless people under bridge. Needs something to draw people there. A lot of unused space. Make the campground bigger & nicer, better bathrooms w/showers (for campers). Gills Landing is very beautiful! We need to draw out-of-towners here for camping. We have a lot of fishing areas, hiking, etc. Lebanon also needs to get more biking areas. Just came from Seattle & Canada & saw people biking everywhere!!
- Bills Landing RV park fee for RV camping is too high. \$20 for this town is probably a bit high, but tolerable.
- Have never heard of most of the parks listed. Maintenance and improvements by city employees and through business and volunteer organizations & partnerships.
- Just a question: How do you figure that the library is considered under parks & recreation?
- Make parks & facilities fun & inviting for families & young adults for this aspect to be a positive part of Lebanon
- Some of these parks you mention I'd like to know who designated them as parks.
- A summer water fountain like Corvallis' downtown area would be so nice. Century Park would be a good location. Booth Park needs new equipment also. Kids play baseball at Green Acres School, but fields are very poorly maintained.
- No parks really are pretty & well-known to tourists. Should have regular musical festivals in summer. Sat. markets, too. Look at Drake Park in Bend.
- The kids and some adults in Lebanon NEED a skate park to skate in. They're tired of being harassed by business owners and busted by the cops. It's not fair that they have no designated area to skate. The need a skate park; the town is full of skateboarders and the closest skate parks are in other towns. I really doubt that middle schoolers can drive themselves to other towns to skateboard. It isn't fair for the kids and it isn't fair for the parents who have to see their kids get harassed and stopped by the cops because they're trying to have fun. Make them have to pay a small fee get donations build s skate shop next to it to help pay for it whatever it takes, just give the kids their skate park!!!
- Clean restrooms & more baseball, football, sports, etc.
- Lebanon is in dire need for a skate park and a YMCA-type of place for children, teens, & parents. I do believe the City of Lebanon could pay more attention to the Lebanon School District super. And get some funding from him. His salary is much too high.
- My family enjoys the many parks of Lebanon. Most of them are not in walking distance, so the lack of bathroom facilities requires us to pack up and leave. (Yes, we do tell them to go potty before we leave the house. That doesn't always work.) Other than that, I don't think I've ever been disappointed with the upkeep of the parks. All the equipment has seemed in good repair and safe.
- Bathrooms open 24 hrs a day all year long. Parks manager checking on them or parks hosts in some cases maintaining the bathrooms as well as the grounds, etc. More covered as well as power outlets for bad weather, due to parks are not just for hot, sunny weather. New, or updated, toys for all ages. More activities as groups and sign-ups, free as well as dues (small dues, too!) for activities. Make sure the community is well informed of the new programs and activities. Informing the public is a big part of the parks and recreation being a big success and hit, and be used by the kids (all ages)

as well as all people in the community as well as visitors. Visitors brochure at the Chamber of Commerce and other various places as well so people do know and have full access to the information and it is not hard to find as well as publish in the Lebanon phone book in front few pages so it's more noticed. Like the other events they publish in the Lebanon phone book already. Notify by advertising on radio, TV or flyers more widespread & maps as well. Thank you.

- Vandalism seems to be a continuing problem. One thing that would help is to have more "camp hosts" that live in an RV on the park property. Another possibility is camera monitoring.
- I think you do a fine job in maintaining existing parks. More tennis courts would be appreciated. Need better care of the canal and the duck populations.
- I am a 5th generation resident of Lebanon. My ancestors came on the wagon train of 1846 to the Lebanon area. I am 78 years of age and have seen all stages of our city. I have been very active over the years and feel I have contributed much to our city to make it enjoyable & livable. I am still active reaching out to the poor and lonely through my church. What does this have to do with parks? Plenty! Instead of subsidizing the world's "richest family" (Wal-Mart) our city leaders should have all our parks beautiful and a joy for us oldsters and the youngsters, too.
- Lebanon has a "treasure" that few cities have. Namely, the canal or millrace that begins at the dam, flows thru Lebanon and across the fields to Albany. I'm unsure of its legal status as I've read that it may actually belong to Albany as its water source. At any rate, I propose that steps be taken to promote development of this waterway by improvements to allow more passive (visual) and active use of its easement for trails and parks usage. I am only aware of two other communities that have a similar resource. One is Venice, California and the other is Eugene, Oregon. The millrace in Eugene has many residential and commercial properties adjacent to it as does the Lebanon canal. By improving some existing access such as along the cemetery and hospital, small but significant steps could be accomplished. It appears as though the canal could benefit from brush cleanup and pruning also. There is apparently a great deal of wildlife that lives in the habitat. I hear pheasants and there are a number of ducks. I once saw a beaver. Viewing areas where visitors could have an opportunity for seeing wildlife could be a tremendous opportunity. A long-range plan may be to develop a hike-n-bike trail from Lebanon to Albany which would really be scenic as well as healthful. Of course, financing would require some creative thinking, but certainly its feasibility is within the realm of possibility. One thought was a private/public partnership with residents and businesses such as Leow's and the Wal-Mart Super Center. The mutual benefit to those businesses and the public should be evident. I doubt if you know about the recent addition to the Lebanon Hospital. It may be the only hospital in existence to boast of an authentic Japanese Garden. It would be relatively easy for visitors to be directed to and from the garden to the canal trail system. I'm not too sure where a similar opportunity may exist, but this idea could be explored further. One possibility may be the areas adjacent to Safeway's northern property line. Another aspect to future growth is the attraction of secondary retail as seen by the proposed development by Carls, Jr. and KFC/A&W mobile food restaurants near Wal-Mart Super Center. Future growth can also be anticipated in North Lebanon. It may be prudent to anticipate the possibility of providing parking areas that allow the shopper and/or patron an alternative of parking near recreation areas such as a trail network. This network would connect parks, the canal, residences, and the retail sector into a comprehensive trail system that offers an alternative to the automobile, roads, and parking lots. Perhaps just such a program could begin at Academy Square as it is accessible to both highways 34 and 20.
- 1) Safety Lebanon has a high rate of drugs and this needs to be recognized and dealt with. Maybe a volunteer citizen safety patrol could help. 2) Education in the schools with regards to respect for property. Children are no longer taught this at home so we nee3d to address this issue elsewhere. I drive by the parks and the teens are littering the tennis courts when there are garbage cans right near that could be used. 3) Before we have more funding for parks we need more funding for public safety officers so we

have a greater showing of police enforcement in our area. This would cut down on the use of drugs in our parks and make them safer.

- Make sure what you put in is going to last for a long time. And that it is something that is going to be useful for a lot of people, and is easy to maintain.
- I have not heard of most of the parks mentioned, so I cannot comment on them. The parks we have appear to be somewhat adequate at this time. I don't believe we'll have a large influx of people anytime soon, even with Lloyds Warehouse dist. coming in. This town does not need to expand the park system now; but we do need to maintain what we have with volunteers and donations.
- I really want to see a dog park and safer bike trails.
- Eager to see new facilities at Cheadle Lake with sailing, canoeing, etc, playgrounds, walk trails.
- Don't let highly used areas such as tennis/basketball courts fall in disrepair. It discourages people from coming to those areas. It also reflects on the city as a whole as not caring. All parks should receive equal funding for upkeep and repairs. Keep weeds down and areas green.
- I am very pleased with the developments at Gills Landing. It has had an effect on types of people who hang out there.
- What parks? Didn't know there were any. I go to Corvallis & Albany.
- In other cities the Parks and Recreation put on programs for kids, and I think that it works quite well to occupy kids in the summer. Also, I've seen some parks in Corvallis and I've seen a couple beach (sand) volleyball courts. I don't know what it takes to maintain these, but they are fun! One more thing. I like the idea of trails. They are good to run on & walk. Also, I know they can be hard to keep safe. River Park's trails can have some sketchy people, but if it is open & used then maybe there won't be so many problems.
- In conclusion, Lebanon needs a big central park that accommodates all ages and different activities. It needs to be maintained, have a working restroom, and feel safe to the public (officers' patrol). Developing the area by the Strawberry Festival site makes sense. I see people fish at the old mill site and the undeveloped land would be ideal for a big park. I have small dogs I love to take for walks and I also ride my bike. Maybe the smaller parks I remember are not well maintained or visited. I think we should focus on having one big park & maintaining three to four existing parks. If an organized group really wanted to maintain one of the smaller parks, they could adopt it (like the little road adoption program). Hope this helps!
- Would like to see well maintained jogging trail with no dogs or bicycles on it. Like in Eugene and near LBCC.
- Some parks I don't feel safe in, such as River Park. Hence the reason I don't visit it often. Other parks, like Booth or Jaycee, don't have much to offer children (to play on) so I don't visit there often either. Even other parks, such as Christopher Columbus Park, are in desperate need of new & improved play equipment! So Lebanon parks are definitely in need of some major improvements!!!
- Parks have not been a priority except during Ronn Passmore's term. Vandalism occurs too often; for small kids it isn't safe due to unruly, out-of-control kids. Parks are allowed to brown in the summer and are not maintained enough to be proud of to use.
- Community should be able to liberally use all school outdoor facilities outside of school usage, including Lebanon High School outdoor sports facilities!
- Go parks!
- Kids need skate & bike park. Maybe it would cut down on kids getting in trouble at the dykes, where they now ride bikes. It would cut down on kids skating on school grounds and parking lots.
- Lebanon needs to reduce its park budget and transfer it to other areas that Lebanon could sure use education improvements and opportunities, road & street improvements. Parts of streets in Lebanon remain unpaved!
- The city's lack of care for current parks does not engender a desire for additional \$ for additional parks/services.

- Picnic tables are usually in short supply. A park designated for picnicking might be a neat way for families, church groups, and other groups to come together in one place.
- Don't like a park district at all!
- Any improvement to the non-existent "park program" in Lebanon would be a step in the right direction. And anything that takes the youth of this community into account would be refreshing!
- Parks need more maintenance whoever is running mower needs to be more careful take more time to do edges slow down on power equipment. Thinking of Pioneer Cemetery Park, needs bench or two and/or bench and table combo. Fences are nice if they are maintained, spray grass so edges are not so shaggy looking, in Pioneer Cemetery Park spray areas the mower can't get to, raised plots
- 1) Ralston Park: crime has been a problem in this park, and has not been adequately address, i.e. fights, drug dealing, people in park after hours that are disruptive to neighborhood loud; I believe a camera has been placed in park and it is appreciated.
 2) A skate park is greatly needed. It is a healthy activity that many members of this community participate in young people, especially teenagers, need a place where they can safely and legally skate. 3) Information and advertisement: The city should provide residents with better information as to where parks are located, what the hours are, park construction/modification. I don't know where many of the parks in this survey are if I did I would use them more. Also, there are nice tennis courts at the high school, but are locked (understandably so to maintain condition). However, I have no idea how they can be accessed, although non-high school students in the community have a key. Information regarding use/access at the park would be appreciated. Many parks do not have posted rules or hours.
- The Lebanon parks seem to be ill-maintained. They feel like "unsafe" places to actually spend time in! They do not seem "community friendly," and you never hear people say to each other, "we can meet at the park" for whatever reason. Lebanon needs to invest money in cleaning the town up, and not adding new things until things existing are correctly prioritized in order of importance for long-term goals, etc.
- I didn't realize we had so many parks, and am unaware of their locations and names, so I am going to dig out a map and try to find these parks/trails. Since we have multiple parks, maybe a lake for non-motorized boats & fishing. Closest one is Foster.
- We are senior citizens. We recognize the community needs for youth are in need of improvement. We are, however, limited in our own use of the facilities. Our family (children) are all grown and far away with no grandchildren close. We responded since we think you need a cross-section of opinions. Hope our input is helpful. The Senior Center has improved a lot but needs additional support.
- Lebanon spends too much on city vehicles, shop yards, subdivisions, etc. Lebanon needs to maintain the established neighborhoods rather than developing new ones. Lebanon needs to look at pre-existing neighborhoods in need rather than developing new ones. River Park used to be a wonderful park to enjoy, but they have closed off the drive-thru loops, the grass is not maintained, the restroom is gross. Century Park is well maintained and is appreciated by many. We have plenty of parks in Lebanon. We don't need any more. There are some that need a lot of TLC already. Why create more headaches and eyesores? We tax people don't want to pay any more \$ on parks that the city can't keep up.
- Spread out east & south of town. Keep chic parent circles from dictating who is in. Get rid of b/g and the unfriendly. That would be nice for the rest of us & our kids. They make it uncomfortable and thus unsatisfactory experience for all. Their children get preferred treatment, which creates the lack of interest by the others 90% of Lebanon. Lack of involvement by 90% and you can shut all down and we will keep the vandals and delinquents here status quo. I don't live within city, the library is not available to me. I can't go or participate in activities in city. Sucks, doesn't it?
- I think that a lot of parks have bad names because of drug activity and violence. I think that there needs to be a safety plan.

- I think Lebanon has some really nice parks not every park has to have a lot of entertainment value. They can just be a nice place to sit in the grass or play with the kids. I think a parks & rec program would be GREAT, especially now the kids are out of school. Helping them get involved or stay involved with people in the community might help keep the boredom down and help deter from destroying the parks. Overall, I think the parks I go to most often are well kept. I would like to find out where a few of these other parks are. Thank you for letting us participate in your survey!
- I have been disappointed in Christopher Columbus Park even when it was Aspen. There are no toilet facilities for the children. My grandchildren would have used the park for more if there would have been. Even walkers would benefit from bathrooms in residential parks.
- Maps showing where parks are so when relatives come you can point out places to go for a nice picnic
- River Park needs to be watered during summer months. When parks are made they always forget to think on how the people can use them turning area for their lg. rigs that come in it's kinda like eating places they aren't made for lg. motor homes/school buses to even picnic so they continue on til they find a place. There are too many homeless that spend their time in parks therefore people don't want to put up with them. Parks need to be on the way in or out of town, not out on some street. Waterloo has a nice park not too far off the main Hwy 20.

Appendix C Parks and Recreation Facilities and Providers

Park and Recreation Facilities in the Vicinity

Park and recreation facilities operated by county, state, and private entities in the vicinity of Lebanon, but outside the planning area, provide recreation opportunities to residents and should be considered in the parks planning process. Facilities operated by Linn County, the State of Oregon and private owners surround the City.

Linn County Facilities

Linn County Parks owns and operates seven park and recreation sites in the vicinity of Lebanon.

Gedney Creek Access

Gedney Creek Access is located approximately 14-miles southeast of Lebanon on the north shore of Foster Reservoir. The facility includes restroom facilities, parking, and a double-lane boat launch. Population activities at Foster Reservoir include fishing for trout and kokanee, water skiing, and sailing.

Larwood Wayside

Larwood Wayside is located approximately 14-miles northeast of Lebanon at the convergence of Crabtree Creek and Roaring River. The site is located next to the Larwood Covered Bridge and an old water wheel power plant and offers swimming, fishing, and picnicking.

Lewis Creek Park

Lewis Creek Park is located approximately 15-miles southeast of Lebanon on the Foster Reservoir. The 40-acre site provides moorage, picnic facilities, and beach access. Popular activities include swimming, water skiing, and picnicking.

McDowell Creek Park

McDowell Creek Park is located approximately 6-miles east of Lebanon. The park provides bridges over McDowell Creek, viewing decks of Royal Terrace and Majestic Falls, and 3-miles of hiking trails.

Roaring River Park

Roaring River Park is located approximately 14-miles northeast of Lebanon along the Roaring River. The 28-acre site offers open spaces, three group picnic shelters, hiking trails, and a fishing pond. Popular activities include fishing and picnicking.

Sunnyside Park

Sunnyside Park is located approximately 15-miles southeast of Lebanon on Foster Reservoir. The site offers camping, fishing, and water skiing. The campground

provides 165 campsites and restroom and shower facilities. Two campsites are ADA accessible.

Waterloo Park

Waterloo Park is located approximately five-miles east of Lebanon off of Highway 20 in the town of Waterloo. The park offers camping, fishing, hiking, and swimming. The campground provides 120 campsites, restroom and shower facilities, and several picnic shelters. Four campsites are ADA accessible.

State of Oregon Facilities

The State of Oregon operates one recreation facility in the vicinity of Lebanon. The South Santiam Fish Hatchery is located south of Lebanon in Sweet Home. The hatchery rears spring Chinook salmon and summer Steelhead salmon for the South Santiam River. The hatchery provides viewing and educational opportunities for visitors.

Private Facilities

Private owners operate two recreation facilities in the Vicinity of Lebanon, Pineway Golf Club, Mallard Creek Golf Club, and Willamette Speedway. Pineway Gold Club is a 9-hole public golf course located approximately 4-miles south of Lebanon on Highway 20. Mallard Creek Golf Club is a 18-hole public golf course located approximately 6-miles east of Lebanon on Bellinger Scale Road. Willamette Speedway is a 1/3-mile clay dirt track located on Airport road near the west City limits.

Recreation Providers

Currently, the City does not offer a sports or recreation programs for its local residents, with the exception of the Lebanon Senior Center. For the most part, sports and recreation programs are either offered by private organizations, other cities or simply not offered. Listed below is a summary of the recreation providers in the Lebanon area.

City Recreation Providers

Several organizations within Lebanon offer recreation programs and activities. These include:

Lebanon Senior Center

• Nutrition program, transportation, senior classes and services

Boys and Girls Club

• Youth sports (baseball, softball, soccer, tennis, volleyball, football, basketball), arts and crafts, choir

Santiam Fitness Center

• Exercise classes, weight instruction

Lebanon Racquetball Club

• Racquetball instruction, weight instruction

Other Recreation Providers

Since the City and other private recreation providers do not offer certain recreation and sports programs, other communities are fulfilling the local needs. These include:

City of Albany

• Adult softball, adult volleyball, adult basketball

City of Corvallis

• Adult softball, adult basketball

Appendix D Funding Information

The following list provides brief descriptions and contacts for the funding strategies presented in Chapter 8. The list includes both monetary and non-monetary sources such as volunteerism and partnerships with community groups.

Partnerships

Federal

US Fish and Wildlife Service

Assistance available through the U.S. Fish and Wildlife Service include the Partners for Fish and Wildlife program. Since 1987, the program promotes conservation and habitat protection by offering technical and financial assistance to private (non-federal) landowners to voluntarily restore wetlands and other fish and wildlife habitats on their land.

Contact:

Partners for Fish and Wildlife, Oregon 26000 SE 98th Ave. Suite 100 Portland, Oregon 97266 Phone: (503) 231-6179 Fax: (503) 231-6195 Website: http://partners.fws.gov

Bureau of Land Management

The BLM manages a wide variety of public land uses in Oregon. Public land uses include land for wildlife, recreation, timber harvest, livestock grazing, mineral resource extraction and other public uses. The BLM offers grants for land acquisition requiring that it be used for public and recreation purposes. Local government can also obtain parklands at very low or at no cost if there is a developed park plan.

Contact:

Oregon State Office Bureau of Land Management 333 SW First Avenue, Portland, Oregon 97204 P.O. Box 2965, Portland, Oregon 97208 Phone: (503) 808-6002 Fax: (503) 808-6308 Website: http://www.or.blm.gov

United States Forest Service

The Pacific Northwest Region of the U.S. Forest Service offers urban and community forestry funds and assists with economic diversification projects.

Contact:

Group Leader, Grants and Agreements USDA Forest Service – Pacific Northwest Region 333 SW First Avenue, Portland, Oregon 97208 P.O. Box 3623, Portland, Oregon 97208-3623 Phone: (503) 808-2202 Website: <u>http://www.fs.fed.us/r6</u>

State

Division of State Lands, Wetland Mitigation Banking

The Wetland Program provides technical and planning assistance for wetland planning efforts. Elements of the program include wetland inventory, identification, delineation, and function assessments as well as wetland mitigation, public information and education.

Contact:

Wetland Mitigation Specialist Division of State Lands 775 Summer Street NE, Suite 100 Salem, Oregon 97301-1279 Phone: (503) 378-3805, Ext. 285 Website: http://statelands.dsl.state.or.us

Oregon Parks and Recreation Department

The Oregon Parks and Recreation Department (OPRD) provides and protects outstanding natural, scenic, cultural, historical and recreational sites for the enjoyment and education of present and future generations. OPRD administers grants and provides technical assistance to communities involved in parks planning.

Contact:

Oregon Parks and Recreation Department 725 Summer Street NE, Suite C Salem, Oregon 97301-1279 Phone: (503) 986-0707 Website: http://www.prd.state.or.us

Oregon Youth Conservation Corps

The Oregon Youth Conservation Corps (OYCC) provides communities with needed services, while unemployed youth are placed in gainful activities. OYCC funding is distributed in equal amounts to each county in Oregon every summer. The program funds individual projects ranging from \$5,000 to \$10,000. The OYCC program consists of grants of labor and capital financing. Grants support conservation or environment-related projects proposed by non-profit organizations.

Contact:

Oregon Youth Conservation Corps 25 Capital Street NE, Third Floor Salem, Oregon 97310 Phone: (503) 378-3441 Fax: (503) 373-2353 Website: <u>http://www.oycc.state.or.us/Default.html</u>

Local

There are a variety of public, private, and non-profit organizations available to provide the City of Lebanon with additional parks and recreation facilities and services. Local partnerships create cooperation among public and private partners in the area. A list of potential partners besides police and fire departments, utility providers, and the school district include:

- Boosters
- Rotary Club
- Community Association
- Garden Club
- Historical Society & Museum
- Lions Club
- Upper Rogue Kiwanis
- Boy Scouts of America
- Girl Scouts

Local businesses may also be willing to partner with the city to provide partner services. The Chamber of Commerce is a good way to begin to form such partnerships.

Contact:

Lebanon Chamber of Commerce Village House 1 School Street P.O. Box 97 Lebanon, NH 03766 Website: <u>http://www.lebanonchamber.com/</u>

Not-for-Profit Organizations

The Nature Conservancy

This is a national environmental organization focused on the preservation of plants, animals and natural communities. They have worked in direct land acquisition and in obtaining conservation easements for protection of wilderness and agricultural lands. Their grants program is usually focused on acquisition of land, but they are willing to work with communities who want to purchase land if it is to be set aside for environmental preservation.

Contact:

The Nature Conservancy of Oregon 821 S.E. 14th Avenue Portland, Oregon 97214 Phone: (503) 230-1221 Fax: (503) 230-9639 Website: <u>http://nature.org/Oregon</u>

Grants Private Grant-Making Organizations

National Grants

Kodak American Greenways Awards Program

This program is a partnership of the Eastman Kodak Company, The Conservation Fund, and the National Geographic Society. The program provides small grants, a maximum of \$2,500, to stimulate the planning and design of greenways in communities throughout the U.S.

Contact:

The Conservancy Fund 1800 N. Kent Street, Suite 1120 Arlington, Virginia 22209-2156 Phone: (703) 525-6300 Fax: (703) 525-4610 Website: http://www.conservationfund.org/conservation

State Grants

Oregon Community Foundation Grants

The Oregon Community Foundation (OCF) prioritizes funding based on a set of principles and four funding objectives.

- To nurture children, strengthen families and foster the self-sufficiency of Oregonians;
- To enhance the educational experience of Oregonians;
- To increase cultural opportunities for Oregonians;
- To preserve and improve Oregon's livability through citizen involvement.

OCF awards about 200 grants annually. Most Community Foundation Grants are between \$5,000 and \$35,000 but multi-year grants may range up to \$150,000 for projects with particular community impact. Around 5 percent of Community Grants are above \$50,000 and tend to be created only for projects that are an exceptionally good fit with OCF priorities, have a broad scope of impact, and address an area to which OCF's board has decided to give special attention.

Contact:

Oregon Community Foundation 1221 SW Yamhill, #100 Portland, Oregon 97205 Phone: (503) 227-6846 Fax: (503) 274-7771 Website: http://www.ocfl.org/

The Collins Foundation

The purpose of the Collins Foundation is to improve, enrich, and give a greater expression to the religious, educational, cultural, and scientific endeavors in the State of Oregon and to assist in improving the quality of life in the state. The trustees of the Collins Foundation work through existing agencies and have supported proposals submitted by colleges and universities, organized religious groups, arts, cultural and civic organizations, and agencies devoted to health, welfare, and youth.

Contact:

Director of Progress The Collins Foundation 1618 SW First Avenue, Suite 505 Portland, Oregon 97201 Phone: (503) 227-7171 Website: http://www.collinsfoundation.org

Oregon Department of Forestry

This department oversees all aspects of forest policy in Oregon, appoints the state forester and adopts the rules for forestry practices in the state. Grants are available for parks programs but are restricted to development involving trees and forest canopy.

Contact:

Urban and Community Forestry Assistance Grants Forestry Assistance Program 2600 State Street Salem, Oregon 97310 Phone: (503) 945-7391 Website: <u>http://www.odf.state.or.us</u>

Public Grant-making Organizations Federal

National Park Service – National Heritage Areas Program

The United States Congress designates a national heritage area as a place where "natural, cultural, historic, and recreational resources combine to form a cohesive, nationally distinctive landscape arising from patterns of human activity shaped by geography". (National Park Service, <u>http://www.cr.nps.gov</u>) Through Strategic public and private partnerships, federal grant money is available to leverage funding opportunities for nationally designated heritage sites.

To determine if a community qualifies as a National Heritage Area, the community must complete a suitability/feasibility study, using the ten guidelines developed by the National Park Service. All ten guidelines can be found at the National Park Service website.

The designation enhances local pride and includes limited technical planning and financial assistance from the National Park Service. Federal designation depends on Congressional support and the degree to which a community is engaged in a support of the designation. The four critical steps that need to be followed prior designation are:

- 1. Completion of a suitability/feasibility study;
- 2. Public involvement in the sustainability/feasibility study;
- 3. Demonstration of widespread public support among heritage area residents for the proposed designation;

 Commitment to the proposal from key constituents, which may include governments, industry, and private, non-profit organizations, in addition to area residents. (<u>http://www.cr.nps.gov/heritageareas/REP/criteria.pdf</u>)

Contact:

National Heritage Areas Program 1201 Eye Street, NW 8th Floor Washington D.C., 20005 Phone: (202) 354-2222 Fax: (202) 371-6468 Website: <u>http://www.cr.nps.gov/heritageareas/REP/crieria.pdf</u>

Land and Water Conservation Fund

This fund provides federal dollars from the National Park Service that are passed down to states for acquisition, development, and rehabilitation of park and recreation areas, and facilities. To be eligible for Land and Water Conservation Fund grants, the proposed project must be consistent with the outdoor recreation goals and objectives contained in the Statewide Comprehensive Outdoor Recreation Plan (SCORP) and elements of a jurisdiction's local comprehensive land use and parks master plans. Emphasis should be placed on the grants available to the State of Oregon rather than federal funds.

Contact:

Land and Water Conservation Fund 725 Summer Street NE, Suite C Salem, Oregon 97301 Phone: (503) 378-4168 Ext. 241 Fax: (503) 378-6447 Website: <u>http://www.prd.state.or.us/grants_lwcf.php</u>

U.S. Department of Transportation

Through the Transportation Equity Act for the 21st Century (TEA-21), the U.S. Department of Transportation authorizes federal surface transportation programs for highways, highway safety, and transit. TEA-21 provides funding for parks and connections that include:

- Bicycle transportation and pedestrian walkways;
- Recreational trails program;
- National Scenic Byways Program;
- Transportation and Community and System Preservation Pilots.

Contact:

U.S. Department of Transportation 400 7th Street, S.W. Washington D.C., 20590 Phone: (202) 366-4000 Website: http://www.fhwa.dot.gov/tea21/index.htm

State

Oregon Department of Transportation (ODOT)

State Pedestrian and Bicycle Grants

ODOT provides grants to cities and counties for pedestrian or bicycle improvements on state highways or local streets. Grants amount up to \$200,000, with local match encouraged. Projects must be administered by the applicant, be situated in roads, streets or highway right-of-ways. Project types include sidewalk infill, ADA upgrades, street crossings, intersection improvements, and minor widening for bike lanes. Grants are offered every two years.

Contact:

Oregon Department of Transportation Bicycle and Pedestrian Program 355 Capital Street N.E., Fifth Floor Salem, Oregon 97301 Phone: (503) 986-3555 Fax: (503) 986-4063

Transportation Enhancement Program

These funds are available from ODOT projects that enhance the cultural, aesthetic and environmental value of the state's transportation system. Some of the eligible activities include bicycle/pedestrian projects, historic preservation, landscaping and scenic beautification, mitigation of pollution due to highway runoff, and preservation of abandoned railway corridors. The application cycle is every two years.

Contact:

Transportation Enhancement Program Oregon Department of Transportation Phone: (503) 986-3528

Transportation Safety Grants

Transportation Safety Grants promote vehicle, pedestrian, bicycle, and motorcycle safety programs. Projects are chosen by problem identification and there is no application process.

Contact:

Bicyclist & Pedestrian Traffic Safety ODOT Transportation Safety Division 235 Union St N.E. Salem, Oregon 97301 Phone: (503) 986-4196

Additional ODOT funding information can be found on Oregon's Economic Revitalization Team website:

http://www.oblpct.state.or.us/Gov/ERT/about_us.shtml

Oregon Economic and Community Development Department

Oregon Tourism Commission

The Oregon Tourist Commission focuses on tourism related projects, and offers matching grants of up to \$100,000 for tourism projects. These can include marketing materials, market analysis, signage, and visitor center development planning. Grants do not include funding for construction.

Specific Oregon Economic and Community Development Department funds can be found at the Economic Revitalization website: <u>http://oblpct.state.or.us/Gov/ERT/about_us.shtml</u>

Oregon Department of Environmental Quality (DEQ)

Water Quality Non-point Source Grants

The DEQ offers grants for non-point source water quality and watershed enhancement projects that address the priorities in the Oregon Water Quality Non-point Source Management Plan. Grants require a minimum of 40 percent match of non-federal funds and a partnership with other entities. Approximately \$2.7 million is available each year, and applications are due around June 15th each year.

Contact:

Oregon Department of Environmental Quality Phone: (503) 229-5088

Specific Oregon Department of Environmental Quality grants can be found at: <u>http://www.deq.state.or.us/programs.htm</u> or the Economic Revitalization Team's website: <u>http://www.oblpct.state.or.us/Gov/ERT/about_us.shtml</u>

Oregon Division of State Lands

Easements

The Oregon Division of State Lands grants easements for the use of state-owned land managed by the agency. Easements allow the user to have he right to use state-owned land for a specific purpose and length of time. Uses of state owned land subject to an easement include, but are not limited to, gas, electric and communication lines (including fiber optic cables); water supply pipelines and ditches, canals and flumes; innerducts and conduits for cables; sewer, storm and cooling water lines; bridges, skylines and logging lines; roads and trails; and railroad and light track.

Contact:

Oregon Division of State Lands Phone: (503) 378-3805

Wetlands Program

The Oregon Division of State Land's Wetlands Program is implemented through the 1989 Wetlands Conservation Act. The program has close ties with local wetland planning conducted by cities, providing both technical and planning assistance.

Contact:

Wetland Mitigation Specialist Division of State Lands 775 Summer Street NE, Suite 100 Salem, Oregon 97301-1279 Phone: (503) 378-3805, Ext. 285 Website: http://statelands.dsl.state.or.us/

Oregon Parks and Recreation Department

The Oregon Parks and Recreation Department administers several grant programs including the Federal Land and Water Conservation Fund, Local Government, and Recreation Trails grants.

Local Government Grants

These grants provide for the acquisition, development, and rehabilitation of park and recreation areas and facilities. Eligible agencies include city and county park and recreation departments, park and recreation districts, and port districts.

Recreation Trail Grants

The Oregon Parks and Recreation Department accepts applications for Recreation Trial Program (RTP) grants every year. Types of projects include:

- Maintenance and restoration of existing trails;
- Development and rehabilitation of trailhead facilities;
- Construction of new recreation trails; and
- Acquisition of easements.

Grant recipients are required to provide a minimum of 20 percent in matching funds. Projects must be completed and costs billed within two years of project authorization.

General State Parks Contact:

Oregon Parks and Recreation Department 725 Summer Street NE, Suite C Salem, Oregon 97301 Phone: (503) 986-0707 Website: http://prd.state.or.us/grants.php

Oregon Watershed Enhancement Board

The Oregon Watershed Enhancement Board (OWEB) administers a grant program that awards more than \$20 million annually to support voluntary efforts by Oregonians seeking to create and maintain healthy watersheds. Types of grants provided by OWEB include: upland erosion control, land and/or water acquisition, vegetation management, watershed education, and stream habit enhancement.

Contacts:

Grant Program Manager Oregon Watershed Enhancement Board 775 Summer Street NE, Suite 360 Salem, Oregon 97301-1290 Phone: (503) 986-0203 Fax: (503) 986-0199 Website: <u>http://www.oweb.state.or.us</u>

Park and Recreation Districts

Special districts, such as park and recreation districts, are financed through property taxes and/or fees for services. Information regarding special districts is found through the Special District Association of Oregon (SDAO). SDAO was established to pursue the common interests and concerns of special districts.

Contacts:

Executive Director Special Districts Association of Oregon 727 Center Street NE, Suite 208 P.O. Box 12613 Salem, Oregon 97309-0613 Phone: (503) 371-8667; Toll-free: 1-800-285-5461 Fax: (503) 371-4781 Website: <u>www.sdao.com</u>

Land Trusts

Local and national land trusts may be interested in helping to protect open space in the Lebanon area.

The Wetlands Conservancy

The Wetlands Conservancy (TWC) is a non-profit land trust. It is dedicated to preserving, protecting, and promoting the wildlife, water quality and open space values of wetlands in Oregon.

Contact:

Executive Director The Wetlands Conservancy P.O. Box 1195 Tualatin, Oregon 97062 Phone: (503) 691-1394

Land Trust Alliance

The Land Trust Alliance assists nonprofit land trusts and organizations that protect land through donation and purchase. This is done by working with landowners interested in donating or selling conservation easements, or by acquiring land outright to maintain as open space. Membership of the alliance is one of the qualifications for assistance from this organization.

Contact:

Program Director Land Trust Alliance 3517 NE 45th St Seattle, Washington 98105-5640 Phone: (206) 522-3024 Website: <u>www.lta.org</u>

Northwest Land Conservation Trust

The trust works with Oregon land owners to establish conservation easements to preserve and protect, agricultural land, forest land, wildlife habitat, wetlands, scenic open space, and other natural resources.

Contact:

Northwest Land Conservation Trust P.O. Box 18302 Salem, Oregon 97305-8302 Website: <u>http://www.open.org/~nwlct/</u>

