Marylhurst Neighborhood Plan

Marylhurst Neighborhood Association

Fall, 2006 City of West Linn **Oregon**

Acknowledgements

West Linn City Council

Mayor Norman King
Council President Scott Burgess
Councilor Jody Carson
Councilor Michele Eberle
Councilor Mike Gates

West Linn Planning Commission

Chair John Kovash
Commissioner Gary Stark
Commissioner Michael Babbitt
Commissioner Michael Bonoff
Commissioner Gary Hitesman
Commissioner Michael Jones
Commissioner Paul Fisher

West Linn Staff

Chris Jordan, City Manager Bryan Brown, Planning Director Gordon Howard, Senior Planner Peter Spir, Associate Planner Teresa Zak, Administrative Assistant Dylan Digby, Staff Assistant II Kathy Aha, GIS



Consultants

Cogan Owens Cogan, LLC Portland, Oregon



Table of Contents

I.	INTRODUCTION	1
II.	NEIGHBORHOOD PROFILE	4
III.	VISION STATEMENT	10
IV.	NEIGHBORHOOD OBJECTIVES	
	Public Safety	11
	Natural Environment	11
	Neighborhood Character	12
	Transportation	13
	Infrastructure	14
	Parks and Recreation	15
	Business	16
	Neighborhood Involvement	16
V.	ACTION CHART	18

Introduction

Neighborhood Plan Purpose

The purpose of a neighborhood plan is to identify issues that are of concern to the residents of the neighborhood, and to devise strategies for addressing these concerns. In conjunction with broader policies and implementation measures contained within the City's Comprehensive Plan, the neighborhood planning process is intended to protect and enhance livability within specific neighborhoods, as well as help fulfill the overall community vision and create a more livable city. More specifically, the neighborhood plan is intended to:

- Educate both city government and neighborhood residents about the concerns of each and their visions for the future.
- Promote collaboration between the City and the neighborhood in order to achieve mutual goals and a shared sense of responsibility.
- Create a "sense of place" within the community by identifying and developing the assets within each neighborhood.
- Initiate change, rather than simply reacting to it, by addressing specific issues and opportunities.
- Achieve sensible and coordinated project and program planning within

- each neighborhood and among all neighborhoods.
- 6. Strengthen neighborhoods.

Relationship to the Comprehensive Plan

In general, a comprehensive plan is intended to provide broad policy direction that is implemented through more specific development regulations and capital expenditure programs. Comprehensive plans do not, however, typically address the more immediate needs and concerns of individual neighborhoods. This is the purpose of a subarea or neighborhood plan.

The West Linn Comprehensive Plan was adopted in December, 1983 and amended in July, 2000 and October, 2003. The Comprehensive Plan provides the basis for plans, ordinances, and other implementing documents that set forth more detailed direction regarding specific activities and requirements. All city plans and implementing ordinances must be consistent with the Plan. Furthermore the Plan is comprehensive in scope and its goals and policies are intended to be supportive of one another. West Linn's Comprehensive Plan provides guidelines and standards for decision makers, including city employees and officials, citizens, developers, community

groups, and other local, state, regional, and federal agencies.

The purpose of the Marylhurst Neighborhood Plan is to integrate neighborhood needs into the City's budget process; Multi-Year Street Improvement Program; Neighborhood Traffic Control Program; Parks, Recreation, and Open Space Plan; and other planning and funding programs. The policy statements included in the Plan may also be used by the City Council to guide future decisions involving development proposals and plan amendments affecting the neighborhood.

Neighborhood Associations

The City of West Linn encourages, recognizes and supports neighborhood associations. A primary purpose of neighborhood associations is to facilitate communication between the residents of West Linn and their elected leaders, the city's staff, and members of advisory boards and commissions.

Each neighborhood association is made up of citizen volunteers. They elect officers, adopt by-laws, and establish geographical boundaries. Each association is entitled to identify its own interests and set its own agenda. Neighborhood associations do not levy dues. Membership in neighborhood associations is open to anyone who lives, works or owns property within its boundaries.

Neighborhood association activities may include monitoring and expressing

neighborhood views on land use issues or city policies and priorities, establishing neighborhood programs such as Neighborhood Watch and traffic safety projects, neighborhood beautification, organizing cultural or social functions such as neighborhood picnics or pot-lucks, neighborhood clean-ups, etc. Unlike privately organized homeowners and recreation associations, neighborhood associations receive support from the City of West Linn.

Under the city's Neighborhood Assistance program, neighborhood associations may be reimbursed for their expenses in carrying out eligible activities and projects. Neighborhood associations promote citizen participation in developing city policies and strategies. They provide a means for reviewing and evaluating issues affecting neighborhoods and the community as a whole. They serve as a voice for neighborhood interests and concerns. They improve communications between the city and residents. They promote neighborhood and community identity.

The Neighborhood Planning Process

The Marylhurst Neighborhood Association (MNA) has developed this Plan. The actual preparation of the Plan is being coordinated by the Neighborhood Planning Leadership Team (NPLT), whose members come from the Neighborhood Association and the neighborhood at large.

This proposed Plan is available for review and comment by all residents of the neighborhood. A neighborhood vision, along with goals and policies, were developed based on the results of a spring, 2006 mail and internet-based questionnaire. Over several months, NPLT members revised the vision, goals, policies and actions into a draft Neighborhood Plan. Comments on the draft Plan were solicited from all neighborhood residents at a public meeting on Saturday, August 5 in Marylhurst Park. Comments received at the public meeting were incorporated into a revised neighborhood plan, which was distributed for a final review before going to the Neighborhood Association for endorsement and then to the Planning Commission for their consideration. The City Council will adopt the Plan by resolution.

It is intended that city agencies utilize the Plan as input in developing more specific work programs and helping to establish city-wide funding priorities. It is recognized that many of the recommendations contained in the Plan are conceptual only and may need to be analyzed in greater detail, both individually and in relationship to other recommendations. It also should be emphasized that funding sources may not exist for implementing all of the recommendations identified in the plan. Some of the actions identified in the plan are intended to be initiated and implemented by residents of the neighborhood.

Overview of the Plan

The Plan is organized into four sections. The Neighborhood Profile contains a general description of the current conditions within the neighborhood. The Neighborhood Vision describes the neighborhood's sense of identity and vision for its future. The Goals, Policies and Actions section identifies issues that are of concern to the residents of the neighborhood and potential strategies for addressing those concerns. The Action Chart summarizes actions in table format and lists partners and levels of priority.

West Linn Neighborhood Associations



Neighborhood Profile

Physical Description

Marylhurst is one of eleven neighborhoods in West Linn. Located in the northwest portion of the city, the 171-acre neighborhood is bordered by the Skyline neighborhood to the north, Robinwood neighborhood to the east, Hidden Springs neighborhood to the south, and by West Linn's urban growth boundary and city limits to the west.

Marylhurst lies atop a ridge that overlooks the Willamette River. The topography of the neighborhood includes moderate to steep slopes. Elevations on top of the ridge average 550 feet. The neighborhood contains several smaller bodies of water, including Arbor and Robinwood Creeks.

Population

The population of Marylhurst is 745 according to 2005 estimates by Portland State University. This accounts for 3.1% of the city's population.

Land Use

The majority of Marylhurst is zoned for single-family detached residential housing (R-15). Several, small portions of the neighborhood are zoned for single-family detached and attached residences. There are currently 267 low-density single-family residential units in Marylhurst. There are no commercial properties in the neighborhood; however,

there is an adult care facility and a number of home-based businesses.

Parks and Recreation

Although Marylhurst currently does not have any park land, the 2005 Park, Recreation and Open Space Plan Update identifies Marylhurst Heights Park as a priority to provide active-oriented recreation opportunities in underserved northwest West Linn. This site was one of the only undeveloped sites in West Linn and was a key acquisition. A master plan was developed for the site by the MNA Park and Recreation Committee and West Linn Parks and Recreation Department. The plan was approved by the Parks and Recreation Advisory Board and will proceed to the Planning Commission.

Proposed facilities for Marylhurst Heights Park include: parking, two small soccer open turfs for use as sport practice fields and community gatherings, playground equipment, picnic shelters, covered basketball courts, skate park, BMX track, natural wetland, restrooms and parking. Trail connections through and around the site will be developed to restore native landscape and individual natural features will be sign posted to educate the community. Trails will be linked to the Boundary Trail Greenway. Public art is budgeted and will aesthetically enhance the park.

Public Facilities

Transportation

Marylhurst does not contain any major or minor arterials, but includes several roads classified as collectors, including Suncrest Drive, Hillcrest Drive, and Marylhurst Drive. Street improvements are planned for Marylhurst and Hillcrest Drives to allow for bicycle travel. Many areas lack or have inadequate sidewalks. Sidewalk and pathway improvements are planned throughout the neighborhood, but the greatest need is on Suncrest, Hillcrest and Marylhurst Drives.

West Linn is primarily a single-family residential community where income and car ownership is high. There currently is little incentive to use transit as only two public bus lines operated by TriMet serve West Linn.

Marylhurst is not served by either bus route.

Water

The existing water system in West Linn includes a reliable long-term source of water and the water quality is excellent. Continued investment in distribution improvements is needed.

Storm Drainage

Overall, the storm drainage system is in variable condition as several areas were built without adequate drainage systems.

Recommended improvements in Marylhurst include replacing a number of under-capacity road and driveway culverts and undercapacity storm drains.

Sanitary Sewer

Upgrades are needed for several sewer segments throughout the neighborhood.

Public Services

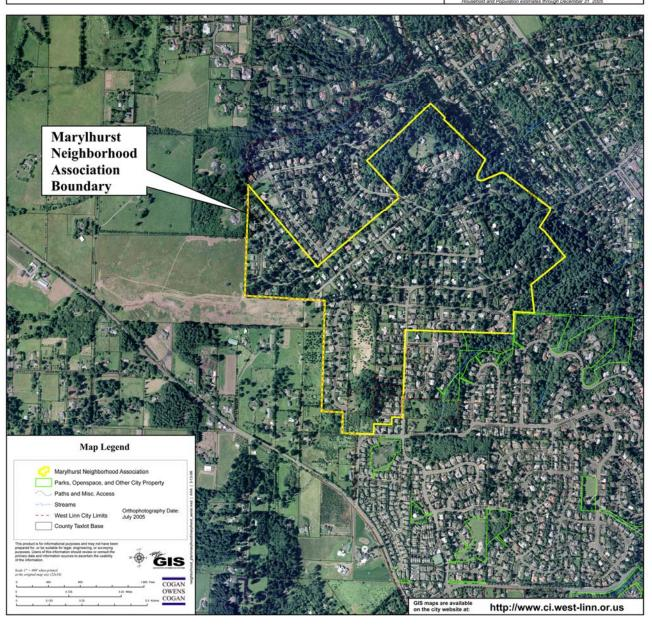
Public schools in West Linn are part of the West Linn-Wilsonville Oregon School District. There are no schools in the Marylhurst neighborhood. West Linn is served by its own police department and by the Tualatin Valley Fire and Rescue Service District. The West Linn Library of Clackamas County, which services Marylhurst, is located in the Bolton neighborhood.

MARYLHURST NEIGHBORHOOD ASSOCIATION

Aerial Photography

About Marylhurst Neighborhood Association:

Number of Residential Households: 269
Population Estimate: 745
Land Area: 171 Acres
Number of Residential Parcels: 286
(Vacant Residential Parcels: 17)
Number of City Owned Parcels (Parks, OS, other): 5
Other Parcels (Homeowners, Common Spaces, etc.): 1
County or State: 2



MARYLHURST NEIGHBORHOOD ASSOCIATION

JULY 2006

Zoning Map

About Marylhurst Neighborhood Association:

Number of Residential Households: 269
Population Estimate: 745
Land Area: 171 Acres
Number of Residential Parcels: 286
(Vacant Residential Parcels: 17)
Number of City Owned Parcels (Parks, OS, other): 5
Other Parcels (Homeowners, Common Spaces, etc.): 1
County or State: 2

Marylhurst Neighborhood Association **Boundary** Map Legend Standard City Zoning Legend Parcels without color any out and are labeled with Clarker http://www.ci.west-linn.or.us

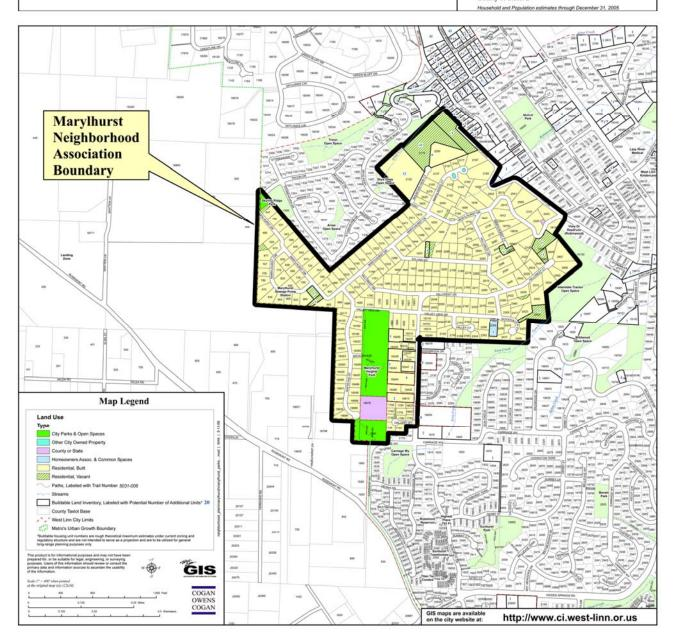
MARYLHURST NEIGHBORHOOD ASSOCIATION

MARCH 2006

Parks & Open Space

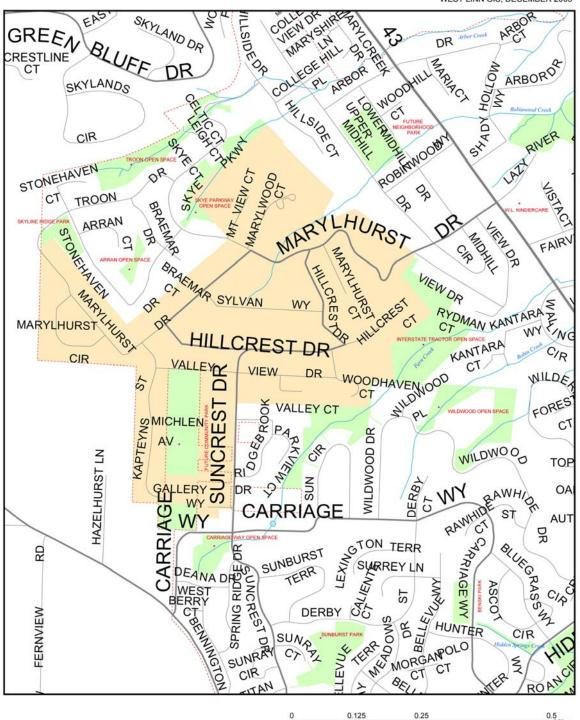
About Marylhurst Neighborhood Association:

Number of Residential Households: 269
Population Estimate: 745
Land Area: 171 Acres
Number of Residential Parcels: 286
(Vacant Residential Parcels: 17)
Number of City Owned Parcels (Parks, OS, other): 5
Other Parcels (Homeowners, Common Spaces, etc.): 1
County or State: 2





WEST LINN GIS, DECEMBER 2003



This map and other information have been compiled for preliminary and general purposes. They are not intended to be complete and accurate for any other purposes. Specifically, this information is not intended to be complete for purposes of land use restriction, zoning, title, size, and suitability of the property for specific uses.

Neighborhood Vision

The Marylhurst neighborhood is a safe, friendly and quiet neighborhood of homes where new additions blend in with the existing neighborhood character. We value our quality of life and want to nourish the natural environment, open spaces and old trees. We wish to see our infrastructure improved with continuity of our sidewalks given a high priority by the City.

Goals, Policies and Actions

Goal 1. Public Safety

Maintain the Marylhurst neighborhood as a safe place to live and raise families.

Policy 1: Keep neighborhood residents well-informed about how to prepare for emergencies.

ACTION

 Work with the City to provide emergency preparedness and response education to neighborhood residents.

Partners: City manager.

Policy 2: Undertake initiatives to reduce crime.

ACTIONS

- Facilitate and support the development of neighborhood watch and safe house programs.
- 2. Educate neighbors about community policing.

Partners: Police department.

Goal 2. Natural Environment

Maintain and improve the quality of the natural environment.

Policy 1: Preserve and enhance water quality, wildlife habitat, trees and vegetation, slope stability and open spaces.

ACTIONS

- Create a committee to work in conjunction with city staff to annually assess the enforcement of community development code, land and tree conservation easements and other regulations designed to protect natural resources.
- Work with city staff to enforce the city's tree preservation ordinance by providing information and support.
- Educate and encourage homeowners to care for natural resource land and maintain older trees with proper pruning methods.
- Allow for pruning of trees to enhance views using guidelines approved by the city arborist.
- Notify public utilities to prune trees that are in power lines or otherwise causing hazards.

Partners: Public works, planning & building, city arborist, public utility companies.

Policy 2: Adopt and implement the Sustainable West Linn Strategic Plan "Recommendations for Neighborhoods, Schools and Civic Organizations."

ACTION

 Place adoption of these recommendations on the MNA meeting agenda.

Goal 3. Land Use

Preserve and enhance the character of the Marylhurst neighborhood as a peaceful and attractive community.

Policy 1: Keep the Marylhurst neighborhood quiet and peaceful.

ACTIONS

- Work with the City to evaluate and enforce noise regulations.
- Preserve existing open spaces to serve as a buffer from new development.
- Limit truck and other traffic on neighborhood streets.

Partners: Code enforcement, police department, planning and building.

Policy 2: Maintain current balance of land uses and density.

ACTIONS

- Maintain existing zoning (lot sizes) per the Comprehensive Plan or downzone residential lots to maintain current densities.
- 2. Restrict the creation of flag lots.
- Restrict further subdivision of existing platted lots.
- 4. Ensure that the Neighborhood Association reviews, reports and recommends actions to the neighborhood on proposed projects and/or zoning changes as well as to provide testimony at public hearings.
- 5. Create a partnership with adjacent neighborhood associations to work together on shared zoning issues.

Partners: Planning & building, adjacent neighborhoods.

Policy 3: Maintain the compatibility of Marylhurst's single-family homes.

ACTIONS

- Work with the City to review the community development code for neighborhood compatibility standards and strengthen if necessary:
 - Accessory dwelling units, tear downs, building height, lot coverage, setbacks, floor-to-area ratios and other standards.
- Provide full opportunity for citizen involvement throughout the planning process.

Partners: Planning & building, developers.

Policy 4: Take steps to ensure an attractive neighborhood appearance.

ACTIONS

- Enforce existing regulations intended to maintain the appearance of private property and address nuisances and safety concerns.
- Educate neighborhood residents on city ordinances and procedures to file complaints.
- 3. Work with the City to host an annual neighborhood cleanup.

Partners: Code enforcement

Policy 5: Incorporate the Arts into the neighborhood.

ACTIONS

- Include art in public projects in the neighborhood.
- Identify places throughout the neighborhood to install public art and seek the support of arts organizations to implement such opportunities.

Partners: Planning & building, developers.

Goal 4. Transportation

Ensure the safe and efficient movement of cars, bicycles and pedestrians.

Policy 1: Minimize non-local traffic that cuts through the neighborhood.

ACTIONS

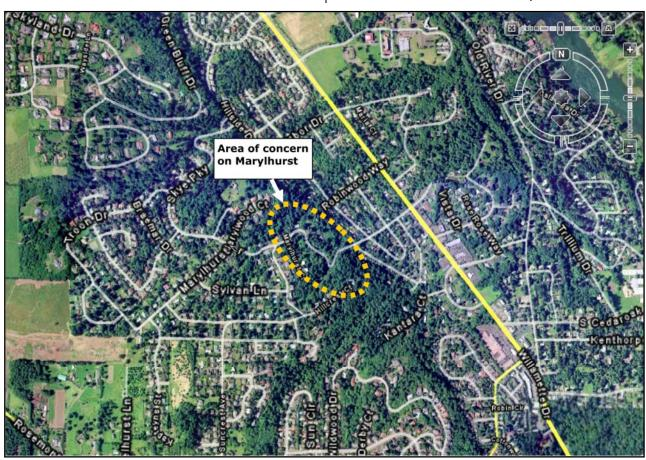
- Participate in the West Linn
 Transportation System Plan Update
 process to develop a direct access from
 Skyline neighborhood to Rosemont Street
 that does not pass through the Marylhurst
 Neighborhood.
- Use traffic calming techniques where speeding is frequent and endangers bicyclists and pedestrians.

Partners: Public works, planning & building.

Policy 2: Improve automobile safety as necessary, especially along the neighborhood's steep curves.

ACTIONS

1. Work with the City to identify and prioritize areas in need of street repair.



- Use traffic calming techniques to slow traffic along Marylhurst Drive and other collector streets.
 - Install raised, reflective yellow centerline markers and white shoulder stripe markers through both curves
 - Install a third chevron warning sign between the two existing signs
- 3. Reinforce sight distance standards.

Partners: Public works, planning & building.

Policy 3: Develop and maintain safe and convenient bicycle lanes and paths to provide connectivity throughout the city and surrounding communities.

ACTION

 Work with the City to identify and develop bicycle lanes on appropriate streets in and adjacent to the neighborhood.

Partners: Public works, planning and building.

Policy 4: Develop and maintain safe and convenient places for pedestrians, including sidewalks and other paths.

ACTIONS

- 1. Provide the City with a list of priority areas in need of sidewalks or sidewalk repair.
- Link Marylhurst sidewalks and off-street paths to those of adjacent neighborhoods and communities.
- Ensure a safe pedestrian route from the Marylhurst Neighborhood to transit stops on Highway 43.

 Provide the City with a list of priority areas for new streetlight installation, including Marylhurst Drive.

Partners: Public works.

Policy 5: Augment the regions public transportation system.

ACTIONS

- Work with Metro to improve public transportation along Willamette Drive and to develop public transportation along Rosemont Drive; the two nearest arterials serving Marylhurst Neighborhood.
- Work with the City and other partners to fund vans that connect Marylhurst residents to the regional transit system.

Partners: Planning & building, Tri-Met, alternative transit systems.

Goal 5. Infrastructure

Develop and maintain high-quality street, water, sewer and storm water infrastructure.

Policy 1: Place power lines underground in conjunction with street construction/repair.

ACTION

 Ensure Marylhurst streets are on the list for placing utilities underground.

Partners: Public works, planning & building.

Policy 2: Make improvements to the storm water system, including the replacement of under-capacity road and driveway culverts and storm drains.

ACTIONS

- 1. Identify areas that lack adequate drainage and inform the Public Works Department.
- Educate neighbors on how to report storm drainage problems in high water situations.
- Encourage residents to keep storm drains free of debris and pollution.
- Encourage residents to direct roof water into an on-site drainage system rather than directing water to the storm sewer.

Partners: Public works.

Policy 3: Improve the sewer system.

ACTION

 Encourage the City to identify potential failures and replace sewer segments where necessary.

Partners: Public works.

Policy 4: Maintain and improve the water distribution system.

ACTIONS

- Educate neighbors about water conservation and aquifer protection measures.
- Maintain and improve pipelines, pump stations and reservoirs where necessary.

Partners: Public works.

Policy 5: Encourage the City to construct green streets as part of new and redevelopment efforts.

ACTION

Identify areas to develop green streets.

Partners: Public works.

Goal 6. Parks and Recreation

Provide a variety of recreational opportunities and facilities for Marylhurst residents.

Policy 1: Develop Marylhurst Park according to the Marylhurst Park Master Plan to benefit Marylhurst residents and reduce negative impacts on adjacent properties.

ACTIONS

- Ensure that the proposed there is adequate off-street parking for its proposed uses and that increased traffic does not negatively affect the park's neighbors.
- Ensure that park design and uses will provide adequate buffering for surrounding residences.
- Construct a covered pavilion as part of the park's proposed facilities.
- Create a multi-purpose room as part of the proposed facilities, to provide space for neighborhood association meetings and activities.

- 5. Develop a practice field free of any permanent structures.
- 6. Develop a multi-purpose path for runners and walkers.
- 7. Identify a site to plant a large, umbrellalike tree to serve as a community gathering place. Involve the community in donation and planting of the tree.
- 8. Encourage the inclusion of a labyrinth walk in the proposed park.

Partners: Parks and recreation, planning & building, public works.

Policy 2: Acquire land and develop additional parks and recreational facilities that serve the Marylhurst neighborhood where possible.

ACTION

 Pursue acquisition of Department of Transportation property adjacent to the proposed Marylhurst Park.

Partners: Parks and recreation.

Goal 7. Business

Provide an environment conducive to home-based businesses while preserving the neighborhood character.

Policy 1: Encourage the City to invest in increased communications capacity.

ACTION

 Support putting any cell towers in locations that minimize impacts on neighborhood residents. Partners: Chamber of commerce, public works, planning & building, communications industry.

Goal 8. Neighborhood Involvement

Ensure Marylhurst is a welcoming place for new and current residents from all backgrounds.

Policy 1: Encourage neighborhood involvement.

ACTIONS

- Establish a community meeting place and bulletin board.
- Distribute neighborhood information via electronic and traditional means on a regular basis.
- Develop meeting policies that foster openness, mutual respect, inclusiveness and consensus among participants, and produce positive results.

Policy 2: Work with the City to develop a neighborhood gathering place.

ACTIONS

- Sponsor events that bring neighbors together in a social setting.
- Encourage residents to organize block parties and other neighbor to neighbor activities.
- 3. Encourage use of the new Marylhurst Park as a gathering place.

Action Chart

The following Action Chart summarizes policies and actions in table format. In addition, the chart identifies the relative priority of each action along with the agencies and organizations responsible for implementing the actions.

Recommended actions identified as having as a "short-term" priority are considered by the Neighborhood Association to be the most important. "Medium" priority action items are somewhat less important. "Long-term" actions are considered least important.

ACTION CHART—MARYLHURST NEIGHBORHOOD PLAN

Policies and Action Steps	Timeframe		Res	ponsible Party(s)		
GOAL 1. PUBLIC SA	AFETY					
Policy 1: Keep neighborhood residents well-informed about how to prepare for emergencies.						
Actions:	Timeframe	MNA	City	Other		
 Work with the City to provide emergency preparedness and response education to neighborhood residents. 	М	•	0			
Policy 2: Undertake initiatives to reduce crime.						
Actions:	Timeframe	MNA	City	Other		
 Facilitate and support the development of neighborhood watch and safe house programs. 	М	•	0	Police Department		
Educate neighbors about community policing.	М	•	0	Police Department		
GOAL 2. NATURAL ENVIRONMENT						
Policy 1: Preserve and enhance water quality, wildlife habitat, trees and vege	etation, slope s	stability a	nd open	spaces.		
Actions:	Timeframe	MNÁ	City	Other		

Legend: \bullet = Lead role \circ = Supporting role

S = Short-term action (1-2 years)

M = Medium-term action (3-5 years)

Policies and Action Steps	Timeframe		Res	ponsible Party(s)
 Create a committee to work in conjunction with city staff to annually assess enforcement of the community development code, tree conservation easements and other regulations designed to protect natural resources. 	М	0	•	
Work with city staff to enforce the City's tree preservation ordinance by providing information and support.	М	0	•	
 Educate and encourage homeowners to maintain older trees with proper pruning methods. 	М	0	•	
 Allow for pruning of trees to enhance views using guidelines approved by the city arborist. 	М	•	0	
5. Notify public utilities to prune trees that are in power lines or otherwise			٥	Public utilities
causing hazards.	M	•	O O	
causing hazards. Policy 2: Adopt and implement the Sustainable West Linn Strategic Plan "I Organizations."	Recommendation		eighborho	·
causing hazards. Policy 2: Adopt and implement the Sustainable West Linn Strategic Plan "I Organizations." Action:		ons for Ne		oods, Schools and Civic Other
causing hazards. Policy 2: Adopt and implement the Sustainable West Linn Strategic Plan "I Organizations."	Recommendation		eighborho	·
causing hazards. Policy 2: Adopt and implement the Sustainable West Linn Strategic Plan "I Organizations." Action:	Recommendation Timeframe M		eighborho City	·
causing hazards. Policy 2: Adopt and implement the Sustainable West Linn Strategic Plan "I Organizations." Action: 1. Place adoption of these recommendations on the MNA meeting agenda. GOAL 3. LAND	Recommendation Timeframe M		eighborho City	·
Causing hazards. Policy 2: Adopt and implement the Sustainable West Linn Strategic Plan "I Organizations." Action: 1. Place adoption of these recommendations on the MNA meeting agenda. GOAL 3. LAND Policy 1: Keep the Marylhurst neighborhood quiet and peaceful.	Recommendation Timeframe M		eighborho City	·
Causing hazards. Policy 2: Adopt and implement the Sustainable West Linn Strategic Plan "I Organizations." Action: 1. Place adoption of these recommendations on the MNA meeting agenda. GOAL 3. LAND Policy 1: Keep the Marylhurst neighborhood quiet and peaceful.	Timeframe M USE	MNA •	cighborho City	Other
Causing hazards. Policy 2: Adopt and implement the Sustainable West Linn Strategic Plan "FOrganizations." Action: 1. Place adoption of these recommendations on the MNA meeting agenda. GOAL 3. LAND Policy 1: Keep the Marylhurst neighborhood quiet and peaceful. Actions:	Timeframe M USE Timeframe	MNA • MNA	cighborho City	Other
causing hazards. Policy 2: Adopt and implement the Sustainable West Linn Strategic Plan "Forganizations." Action: 1. Place adoption of these recommendations on the MNA meeting agenda. GOAL 3. LAND Policy 1: Keep the Marylhurst neighborhood quiet and peaceful. Actions: 1. Work with the City to evaluate and enforce noise regulations. 2. Preserve existing open spaces to serve as a buffer from new	Timeframe M USE Timeframe S	MNA • MNA •	cighborho City	Other
causing hazards. Policy 2: Adopt and implement the Sustainable West Linn Strategic Plan "Porganizations." Action: 1. Place adoption of these recommendations on the MNA meeting agenda. GOAL 3. LAND Policy 1: Keep the Marylhurst neighborhood quiet and peaceful. Actions: 1. Work with the City to evaluate and enforce noise regulations. 2. Preserve existing open spaces to serve as a buffer from new development.	Timeframe M USE Timeframe S S	MNA • MNA •	City City •	Other

S = Short-term action (1-2 years)

M = Medium-term action (3-5 years)

	Policies and Action Steps	Timeframe Res		oonsible Party(s)	
1.	Maintain existing zoning (lot sizes) per the Comprehensive Plan or downzone residential lots to maintain current densities.	S	0	•	
2.	Restrict the creation of flag lots.	S	0	•	
3.	Restrict further subdivision of platted lots.	S	0	•	
4.	Ensure that the Neighborhood Association reviews, reports and recommends actions to the neighborhood on proposed projects and/or zoning changes as well as to provide testimony at public hearings.	М	0	•	
5.	Create a partnership with adjacent neighborhood associations to work together on shared zoning issues.	М	•	0	Adjacent neighborhoods
Policy	√ 3: Maintain the unique and consistent architectural style of the Marylh	urst's single f	family hou	nes.	
Actio	15:	Timeframe	MNA	City	Other
1.	Work with the City to review the community development code for neighborhood compatibility standards and strengthen if necessary.	S	0	•	
2.	Provide full opportunity for citizen involvement throughout the planning process.	М	0	•	
Policy	4: Take steps to ensure an attractive neighborhood appearance.				
Actio	ns:	Timeframe	MNA	City	Other
1.	Enforce regulations intended to maintain the appearance of private property and address nuisances and safety concerns.	S	•	0	Code enforcement;
2.	Educate neighborhood residents on city ordinances and procedures to file complaints.	S	•	0	Code enforcement
3.	Work with the City to host an annual neighborhood cleanup.	М	0	•	
Policy	√ 5: Encourage the inclusion of public art as an aspect of new neighbor	hood develop	ment.		
Actio		Timeframe	MNA	City	Other
1.	Include art in public projects in the neighborhood.	М	0	•	

S = Short-term action (1-2 years) M = Medium-term action (3-5 years)

Policies and Action Steps	Timeframe		Res	ponsible Party(s)
 Identify places throughout the neighborhood to install public art and seek the support of arts organization to implement such opportunities. 	М	•	o	
GOAL 4. TRANSPOR	TATION			
Policy 1: Minimize out-of-town traffic that cuts through the neighborhood.				
actions:	Timeframe	MNA	City	Other
 Participate in the Transportation System Plan Update process to develop a direct access from Skyline Neighborhood to Rosemont Street that does not pass through the Marylhurst Neighborhood. 	S	•	0	
Use traffic calming techniques where speeding is frequent and endangers bicyclists and pedestrians.	S	0	•	
Policy 2: Improve automobile safety as necessary, especially along the neig	hborhood's st	eep curve	es.	
actions:	Timeframe	MNA	City	Other
1. Work with the City to identify and prioritize areas in need of street repair.	S	•	0	
 Use traffic calming techniques to slow traffic along Marylhurst Drive and other collector streets. 	S	0	•	
Reinforce sight distance standards.	М	0	•	
Policy 3: Develop and maintain safe and convenient bicycle lanes and path communities.	s to provide co	onnectivit	y through	nout the city and surrounding
action:	Timeframe	MNA	City	Other
 Work with the City to identify and develop bicycle lanes on appropriate streets in and adjacent to the neighborhood. 	М	•	0	
Policy 4: Develop and maintain safe and convenient places for pedestrians,	including side	walks and	d other pa	aths.
actions:	Timeframe	MNA	City	Other
Provide the City with a list of priority areas in need of sidewalks or sidewalk repair.	S	•	0	

S = Short-term action (1-2 years) M = Medium-term action (3-5 years)

	Policies and Action Steps	Timeframe		Res	ponsible Party(s)
2.	Link Marylhurst sidewalks and off-street paths to those of adjacent neighborhoods and communities.	М	0	•	
3.	Ensure a safe pedestrian route from the Marylhurst Neighborhood to transit stops on Highway 43.	S	0	•	
4.	Provide the City with a list of priority areas for new streetlight installation, including Marylhurst Drive.	М	•	0	
Polic	5: Augment the region's public transportation system.				
Actio	ns:	Timeframe	MNA	City	Other
1.	Improve public transportation along Willamette Drive and develop public transportation along Rosemont Drive; the two nearest arterials serving Marylhurst Neighborhood.	М	0	•	Tri-Met, Metro
2.	Work with the City and other partners to fund vans that connect Marylhurst residents to the regional system.	L	0	•	Tri-Met, other transit system
	<u> </u>				I .
	GOAL 5. INFRASTRU	CTURE			
	GOAL 5. INFRASTRU 7 1: Place power lines underground in conjunction with street construc	tion/repair.			
Actio	GOAL 5. INFRASTRU y 1: Place power lines underground in conjunction with street construction:	tion/repair. Timeframe	MNA	City	Other
Actio	GOAL 5. INFRASTRU 7 1: Place power lines underground in conjunction with street construc	tion/repair.	MNA °	City	Other
Actio	GOAL 5. INFRASTRU 7. 1: Place power lines underground in conjunction with street construction: Ensure Marylhurst streets are on the list for placing utilities underground.	tion/repair. Timeframe	0	•	
Actio 1. Polic	GOAL 5. INFRASTRU 7. 1: Place power lines underground in conjunction with street construction: Ensure Marylhurst streets are on the list for placing utilities underground. 7. 2: Make improvements to the storm water system, including the replastorm drains.	tion/repair. Timeframe	0	•	
1.	GOAL 5. INFRASTRU 7.1: Place power lines underground in conjunction with street construction: Ensure Marylhurst streets are on the list for placing utilities underground. 7.2: Make improvements to the storm water system, including the replastorm drains. 1.1: Place power lines underground in conjunction with street construction: 1.1: Place power lines underground in conjunction with street construction: 1.1: Place power lines underground in conjunction with street construction: 1.1: Place power lines underground in conjunction with street construction: 1.1: Place power lines underground in conjunction with street construction: 1.1: Place power lines underground in conjunction with street construction: 1.1: Place power lines underground in conjunction with street construction: 1.1: Place power lines underground in conjunction with street construction: 1.1: Place power lines underground in conjunction with street construction: 1.1: Place power lines underground in conjunction with street construction: 1.1: Place power lines underground in conjunction with street construction: 1.1: Place power lines underground in conjunction with street construction: 1.1: Place power lines underground in conjunction with street construction: 1.1: Place power lines underground in conjunction with street construction: 1.1: Place power lines underground in conjunction with street construction: 1.1: Place power lines underground in conjunction with street construction: 1.1: Place power lines underground in conjunction with street construction: 1.1: Place power lines underground in conjunction with street construction with street construction in conjunction with street construction with street co	tion/repair. Timeframe S ncement of und	。 der-capac	•	and driveway culverts and
Actio 1. Polic Actio 1.	GOAL 5. INFRASTRU 7.1: Place power lines underground in conjunction with street construction: Ensure Marylhurst streets are on the list for placing utilities underground. 7.2: Make improvements to the storm water system, including the replastorm drains. Ins: Identify areas that lack adequate drainage and inform the Public Works	Timeframe S cement of unc	。 der-capac	• ity road a	and driveway culverts and
Actio 1. Polic Actio 1.	GOAL 5. INFRASTRU 7.1: Place power lines underground in conjunction with street construction: Ensure Marylhurst streets are on the list for placing utilities underground. 7.2: Make improvements to the storm water system, including the replastorm drains. 1.1: Identify areas that lack adequate drainage and inform the Public Works Department. Educate neighbors on how to report storm drainage problems in high	Timeframe S cement of unc	。 der-capac	city road a	and driveway culverts and

S = Short-term action (1-2 years) M = Medium-term action (3-5 years)

Policies and Action Steps	Timeframe	Responsible Party(s)		oonsible Party(s)		
Policy 3: Improve the sewer system.						
Action:	Timeframe	MNA	City	Other		
 Encourage the City to identify potential failures and replace sewer segments where necessary. 	М		•			
Policy 4: Maintain and Improve the water distribution system.						
Actions:	Timeframe	MNA	City	Other		
Educate neighbors about water conservation and aquifer protection measures.	L	•	0			
2. Upgrade pipelines, pump stations and reservoirs where necessary.	М	0	•			
Policy 5: Encourage the City to implement green streets as part of new and	re-developmer	nt efforts.				
Action:	Timeframe	MNA	City	Other		
Identify places to develop green streets.	М	0	•			
GOAL 6. PARKS AND RI	CREATION					
GOAL O. FARNS AND N						
Policy 1: Develop Marylhurst Park according to the Marylhurst Park Master impacts on adjacent properties.	Plan to benefit					
Policy 1: Develop Marylhurst Park according to the Marylhurst Park Master		t Marylhui MNA	rst reside City	nts and reduce negative Other		
Policy 1: Develop Marylhurst Park according to the Marylhurst Park Master impacts on adjacent properties.	Plan to benefit					

Legend: • = Lead role ∘ = Supporting role

5. Develop a practice filed free of permanent structures.

3. Construct a covered pavilion as part of the park's proposed facilities.

space for neighborhood association meetings and activities.

4. Create a multi-purpose room as part of the proposed facilities, to provide

S = Short-term action (1-2 years)

M = Medium-term action (3-5 years)

L = Long-term Action (6-10 years)

S

S

S

•

	Policies and Action Steps	Timeframe		Res	oonsible Party(s)
6.	Develop a multi-purpose path for runners and walkers.	S	0	•	
7.	Identify a site to plant a large, umbrella-like tree to serve as a community gathering place. Involve the community in donation and planting of the tree.	М	•	0	
8.	Encourage the inclusion of a labyrinth walk in the proposed Park.	М	•	0	
Polic	y 2: Acquire land and develop additional parks and recreational facilitie	s that serve th	e Marylhi	urst Neigl	hborhood where possible.
ctio		Timeframe	MNA	City	Other
1.	Pursue acquisition of Department of Transportation property adjacent to the proposed Marylhurst Park.	L	0	•	
	GOAL 7. BUSINE	SS			
Policy	y 1: Encourage the City to invest in increased communications capacity	/ .			
		7. Timeframe	MNA	City	Other
Actio			MNA °	City	Other Chamber of Commerce; Communications industry
ctio	n: Support putting any cell towers in locations that minimize impacts on	Timeframe M	0	City	Chamber of Commerce;
Action 1.	n: Support putting any cell towers in locations that minimize impacts on neighborhood residents.	Timeframe M	0	City	Chamber of Commerce;
1.	Support putting any cell towers in locations that minimize impacts on neighborhood residents. GOAL 8. NEIGHBORHOOD I y 1: Encourage neighborhood involvement.	Timeframe M	0	City	Chamber of Commerce;
Action 1. Policy	Support putting any cell towers in locations that minimize impacts on neighborhood residents. GOAL 8. NEIGHBORHOOD I y 1: Encourage neighborhood involvement.	Timeframe M NVOLVEMENT	0	•	Chamber of Commerce; Communications industry
olicy	Support putting any cell towers in locations that minimize impacts on neighborhood residents. GOAL 8. NEIGHBORHOOD I y 1: Encourage neighborhood involvement. ns:	Timeframe M NVOLVEMENT Timeframe	0	City	Chamber of Commerce; Communications industry
1. Policy Action	Support putting any cell towers in locations that minimize impacts on neighborhood residents. GOAL 8. NEIGHBORHOOD I y 1: Encourage neighborhood involvement. ns: Establish a community meeting place and bulletin board. Distribute neighborhood information via electronic and traditional means on a regular basis.	Timeframe M NVOLVEMENT Timeframe M	0	City	Chamber of Commerce; Communications industry
1. Policy Action 1. 2.	Support putting any cell towers in locations that minimize impacts on neighborhood residents. GOAL 8. NEIGHBORHOOD I y 1: Encourage neighborhood involvement. ns: Establish a community meeting place and bulletin board. Distribute neighborhood information via electronic and traditional means on a regular basis. Develop meeting policies that foster openness, mutual respect, inclusiveness and consensus among participants, and produce positive	Timeframe M NVOLVEMENT Timeframe M S	0	City	Chamber of Commerce; Communications industry

S = Short-term action (1-2 years)

M = Medium-term action (3-5 years)

Policies and Action Steps	Timeframe	Responsible Party(s)		onsible Party(s)
Sponsor events that bring neighbors together in a social setting.	S	•	0	
Encourage residents to organize block parties and other neighbor to neighbor activities.	S	•	0	
3. Encourage use of the new Marylhurst Park as a gathering place.	S	•	0	